



## CITY of BOSTON STREETBOOK







Street	Wd	Prec	Dist l	PWD	Zip	Street	Wd	Prec	Dist	PWD	Zip
<b>*A Street,</b> H.P., Private way, from 33 Fulton Street to 1406 Hyde Park Avenue.	18	18	5	8	02136	Adair Road, Bri., Public way, from 387 Faneuil Street to approximately 528 feet northeasterly.	22	7	9	4	02135
A Street, S.B., Public way, from 347 Congress Street to between 200 and 220 Dorchester Avenue. 1 - 121, 2 - 130	6	1	2	5	02127	Adams Park, W.R. Note; see Irving W. Adams Park.		,	,		02155
123 - 331, 132 - 330	6	1	2	5	02210	Adams Place, S.B., Private way, from 346 E Street to northwesterly.	6	3	2	5	02127
Abbot Street, Dor., Public way, from 798 Blue Hill Avenue to opposite 214 Harvard Street.						Adams Street, Chsn., Public way, from Lowney Way to 61 Winthrop Street. 1 - 27, 2 - 12	2	3	1	1	02129
1 - 35 2 - 36	14 14	9 7	4 4	3 3	02124 02124	14 - 28 Adama Street, Dar, Public way, from 220	2	1	1	1	02129
<b>Abbotsford Street,</b> Rox., Public way, from 108 Crawford Street to 340 Walnut Avenue.	12	8	7	3	02121	Adams Street, Dor., Public way, from 339 Bowdoin Street at Eaton Square to 500 Gallivan Boulevard and after an interval, from 429 Gallivan Boulevard to the Boston and Milton Boundary Line.					
<b>Abby Road,</b> Bri., Public way, from 64 Waverly Street to approximately 275 feet southwesterly.	22	5	9	4	02135	1 - 55 2 - 80 59 - 195, 84 - 208 199 - 241, 224 - 256	15 15 15 15	3 4 9 8	3 3 3 3	3 3 3 3/7	02122 02122 02122 02122
Aberdeen Street, B.P., Public way, from 857 Beacon Street to approximately 376 feet southeasterly at the M.B.T.A. Railroad.	21	1	8	1	02215	210 - 222 260 - 396 261 - 377 379 - 447, 400 - 496	15 16 16 16	6 2 1 5	3 3 3 3	3 7 7 7 7	02122 02122 02122 02122 02122
Acacia Road, W.R., Public way, from Ansonia Road to 2231 Centre Street.	20	5	6	6	02132	457 - 531 498 - 628 537 - 629	16 16 16	4 7 6	3 3 3	7 7	02122 02122 02122
Academy Court, Rox., Public way, from Academy Road to approximately 150 feet northerly.	11	2	7	10	02119	630 - 792 631 - 769 775 - 1001, 852 - 1040 1041 - 1251, 1044 - 1252	16 16 16 16	6 9 8 11 13	3 3 3 3	7 7 7 7 7	02122 02122 02122 02124 02124
Academy Road, Rox., Public way, from opposite 1647 Columbus Avenue to approximately 640 feet southeasterly.	11	2	7	10	02119	*Adams Street, H.P., Private way, from 1426 River Street to southeasterly.	18	19	5	8	02124
Academy Terrace, Rox., Public way, from Academy Road to approximately 150 feet northerly.	11	2	7	10	02119	Adams Street, Rox., Public way, from opposite 19 Forest Street to Keegan Street. 1 - 77, 2 - 40 54 - 70	8 8	3	7 7	10 10	02119 02119
Academy Hill Road, Bri., from 344 Wash- ington Street to southwest of William						*Adams Terrace, Dor., Private way, from 393 Adams Street to northwesterly.	16	5	3	7	02122
Jackson Avenue. Public way, from 344 Washington Street to approximately 48 feet southwest of Rushmore Street.						Adamson Street, Bri., Public way, from 163 Everett Street to 60 Franklin Street.	22	2	9	4	02134
*Private way, from the end of the public way to southwest of William Jackson Avenue.						Adanac Terrace, Dor., Public way, from 266 Ashmont Street to approximately 213 feet northwesterly.	16	6	3	7	02124
1 - 23, 2 - 52 64 - 112 65 - 127, 124 - 136	22 21 22	3 13 9	9 9 9	4 4 4	02135 02135 02135	Addington Road, W.R., Public way, from 657 La Grange Street at Vermont Street to approximately 132 feet northwest of					
Acadia Street, S.B., Public way, from 853 East First Street to 832 East Second Street.	6	7	2	5	02127	Bonair Street. Addison Street, E.B., Public way, from 830	20	17	6	6	02132
*Achorn Circle, W.R., Private way, from 53 South Street to southwesterly.	19	9	6	2	02130	Saratoga Street to William F. McClellan Highway.	1	11	1	9	02128
Ackley Place, W.R., Public way, from 3275 Washington Street to approximately 215 feet northwesterly.	11	6	6	2	02130	Adelaide Street, W.R., Public way, from 27 Boylston Street to 38 Spring Park Avenue. Odd Even	19 19	3 4	6 6	6 6	02130 02130
Acorn Street, B.P., Private way, from 5 West Cedar Street to opposite 9 Willow Street.	5	3	8	1	02108	*Adelaide Terrace, W.R., Private way, from 7 Adelaide Street to approximately 132 feet northwesterly.	19	3	6	6	02130
*Acton Street, H.P., Private way, from 152 Turtle Pond Parkway to opposite 15 Vernon Street.	18	19	5	8	02136	Adella Place, Bri., Private way, from 20 Armington Street at 14 Islington Street to southeasterly.	21	6	9	4	02134
*Ada Street, W.R., Private way, from 195 Cummins Highway to 8 Seymour Street.		10	5	6	02130	*Adirondack Place, Dor., Private way, from 2269 Dorchester Avenue to southwesterly.	17	13	3	7	02124
						-					

Street	Wd	Prec	Dist P	WD	Zip	Street	Wd	Prec I	Dist	PWD	Zip
Admiral George Dewey Square, B.P., at the junction of Atlantic Avenue, Federal Street, Purchase Street and Summer Street.	3	6	1	1	02210	Albano Street, W.R., Public way, from 75 Kittredge Street to 80 Roslindale Avenue. 1 - 53, 2 - 54	18	10	5	6	02131
*Adrian Street, Rox., Private way, from 200 Blue Hill Avenue to 108 Dacia Street.	13	1	7	3	02125	55 - 107, 56 - 108 Albany Street, B.P., Rox., Public way, from	20	2	5	6	02131
Agassiz Park, W.R., Public way, from 48 Burroughs Street to approximately 230 feet southwesterly.	19	8	6	6	02130	Beach Street to Kneeland Street and after an interval, from Herald Street to Eustis Street. Note; the portion of Albany Street, from					
<b>Agassiz Road,</b> B.P., from opposite 60 Fenway to opposite 55 Park Drive. <b>Note;</b> this is a park road, under the care, control and custody of the D.C.R.	4	7	8	1	02215	Herald Street to a point approximately 130 feet northeast of Union Park Street, is under the care, control and custody of the M.D.O.T.					
Agawam Street, Dor., Public way, from 77 Neponset Avenue to 30 Train Street.	16	5	3	7	02122	1 - 199 200 - 310, 201 - 303 220 - 636, 489 - 613	3 3 8	8 8 1	2 2 2	1 1 1	02111 02118 02118
Agganis Way, B.P. Note; see Harry Agganis Way.	10	U	5		0_11	311 - 473 615 - 795, 640 - 796	3 8	7 2 3	2 2 2 7	1 1 1	02118 02118
*Agnes Avenue, H.P., Private way, from 812 River Street to southerly at the			_			800 - 920, 803 - 885 887 - 965 <b>Albany Street Connector,</b> B.P., Rox.,	8 8	3 4	7 7	1	02119 02119
M.B.T.A. Railroad. <b>Agri Street,</b> S.B. <b>Note;</b> see Joseph Agri Street	18	5	5	8	02126	Public way, from Frontage Road between West Fourth Street and Widett Circle to approximately 128 feet southeasterly.	8	1	2	1	02118
<b>Aguadilla Street,</b> B.P., Public way, from 636 Tremont Street to 664 Tremont Street.	9	1	2	1	02118	*Albemarle Court, H.P., Private way, from 9 Albemarle Street to 15 Waterloo Street.	18	20	5	8	02136
<b>Ainsley Street,</b> Dor., Public way, from opposite 18 Rosemont Street to approximately 323 feet southeasterly at the	16	7	2	7	02122	*Albemarle Street, H.P., Private way, from 151 Neponset Valley Parkway to 88 Readville Street.	18	20	5	8	02136
Mary Hemenway Playground. <b>Ainsworth Street,</b> W.R., Public way, from 1562 Centre Street to 57 Tyndale Street.	16	7	3	7	02122	<b>Albemarle Street,</b> Rox., Public way, from 174 St. Botolph Street to approximately 266 feet southeasterly.	4	5	7	1	02115
1 - 3 5 - 67, 2 - 68	20 20	4 7	5 6	6 6	02131 02131	<b>Albemarle Terrace,</b> Rox., Private way, from opposite 13 Albemarle Street to northeasterly.	4	5	7	1	02115
<b>Ainsworth Street Footway,</b> W.R., Public way, from 207 Belgrade Avenue to 60 Tyndale Street.	20	7	6	6	02131	Albert Place, Dor., Private way, from 309 Adams Street to southwesterly.	4	1	3	7	02113
*Akron Place, Rox., Private way, from 30 Akron Street to northeasterly.	12	1	7	10	02119	*Albert Street, Rox., Private way, from Prentiss Street between Mindoro Street and					
Akron Street, Rox., Public way, from opposite 21 Alpine Street to 29 Regent Street.	12	1	7	10	02119	Tremont Street to Ruggles Street between Annunciation Road and Tremont Street. Alberta Street, W.R., Public way, from	9	4	7	10	02120
Alabama Street, Dor., from 170 Almont Street to 634 Cummins Highway.						2053 Centre Street to 27 Elgin Street.	20	5	6	6	02132
Public way, from 170 Almont Street to 171 Messinger Street. *Private way, from 634 Cummins Highway						Albion Place, Chsn., Public way, from 413 Main Street to approximately 350 feet northeasterly.	2	7	1	1	02129
to 171 Messinger Street. 1 - 143, 2 - 144 147 - 241, 148 - 240	18 18	3 21	5 5	7 7	02126 02126	<b>Albion Street,</b> Dor., Public way, from opposite 34 Clifton Street to opposite 535 Dudley Street.	8	5	7	3	02119
Alameda Road, W.R., Public way, from opposite 159 Manthorne Road to 163	20	20	6	(	02122	Albion Street, H.P., Public way, from 41 Beacon Street to 74 Highland Street.	18	16	5	8	02136
Willow Street. <b>Alaric Street,</b> W.R., Public way, from 2135 Centre Street to 38 Spring Street.	20 20	20 5	6	6 6	02132 02132	Albright Street, W.R., Public way, from opposite 34 Keith Street to 277 Vermont Street.	20	17	6	6	02132
*Alaric Terrace, W.R., Private way, from 30 Alaric Street to southwesterly.	20	5	6	6	02132	Alcorn Street, Bri., Public way, from between and opposite 86 and 120 Ashford			0		
Alaska Street, Rox., Public way, from 125 Blue Hill Avenue to 62 Perrin Street.	12	4	7	10	02119	Street to 1055 Commonwealth Avenue. Alcott Street, Bri., Public way, from 59	21	3	9	4	02134
Alban Street, Dor., Public way, from 156 Ashmont Street to opposite 74 Welles Avenue at Talbot Avenue.	17	9	3	7	02124	Franklin Street to 32 Mansfield Street. Alden Road, W.R. Note; see John Alden Road.	22	2	9	4	02134

Street	Wd	Prec	Dist	PWD	Zip	Street	Wd	Prec	Dist	PWD	Zip
*Alder Street, W.R., Private way, from 155 Roslindale Avenue to 106 Walworth Street.						Alleghany Street, Rox., from 34 Calumet Street to 71 Terrace Street.					
Odd Even	20 20	9 2	5 5	6 6	02131 02131	Public way, from 71 Terrace Street to approximately 692 feet northwest of 775					
Aldie Street, Bri., Public way, from between 175 and 201 Everett Street to 80						Parker Street. *Private way, from the end of the public way to 34 Calumet Street.					
ranklin Street.	22	2	9	4	02134	1 - 17, 2 - 98	10	5	8	10	02120
<b>to Terrace,</b> H.P., Private way, from 27 <i>illiams</i> Avenue to southwesterly.	18	18	5	8	02136	27 - 97 99 - 199, 100 - 198	10 10	2 3	8 8	$\begin{array}{c} 10 \\ 10 \end{array}$	02120 02120
drich Street, W.R., Public way, from 200 Belgrade Avenue to between 700 and 716						*Allen Road, Bri., Private way, from 473 Washington Street to northwesterly.	22	10	9	4	02135
West Roxbury Parkway. 1 - 83, 2 - 38	20 20	2 8	5	6	02131	*Allen Street, H.P., Private way, from 1503 Hyde Park Avenue to northwesterly.	18	18	5	8	02136
44 - 168, 91 - 171 dwin Road, W.R., Public way, from poposite 10 Brookway Road to 3920	20	8	5	6	02131	*Allen Street, W.R., Private way, from 93 Brown Avenue to 73 Rowe Street.	19	10	5	6	02131
Vashington Street.	19	7	6	2	02131	*Allen's Alley, B.P., Private way, from 219 Tremont Street to westerly.	5	1	2	1	02116
<b>Idworth Street,</b> W.R., Public way, from 335 Centre Street to opposite 19 Dane Street.	19	8	6	10	02130	Allenwood Street, W.R., Public way, from 100 Anawan Avenue to 34 Pelton Street.	20	11	6	6	02132
lexander Street, Dor., Public way, from 115 Bird Street to 683 Dudley Street.	10		_			Allerton Street, Rox., Public way, from 60 Gerard Street to 124 Magazine Street.	8	6	7	10	02119
1 - 25, 2 - 28 29 - 129, 30 - 116	13 13	2 4	7 7	3 3	02125 02125	Alleyne Street, W.R., Public way, from opposite 45 Cowing Street to 41 Vershire Street.	20	10	6	6	02132
<b>Iford Street,</b> Chsn., Public way, from Main Street at Sullivan Square to the Boston and Everett Boundary Line.	2	7	1	1	02129	Allstate Road, Dor., Public way, from 1170 Massachusetts Avenue to Willow Court.	20	8	2	3	02132
<b>lfred Street,</b> W.R., Public way, from 55 Green Street to 50 Seaverns Avenue.	19	6	6	2	02130	Allston Square, Bri., Private way, from 75 Allston Street to northwesterly at the	,	0	2	5	02123
<b>Iger Street,</b> S.B., from 473 Dorchester Avenue to approximately 480 feet westerly and from 474 Dorchester Avenue to						Stanley A. Ringer Playground. Allston Street, Bri., Public way, from 200 Brighton Avenue to 35 Washington Street.	21	7	9	4	02134
southeasterly. ublic way, from 473 Dorchester Avenue to						1 - 47, 2 - 48	21	6	9	4	02134
pproximately 480 feet westerly.						49 - 139, 56 - 128 157 - 197	21 21	7 9	9 9	4 4	02134 02134
vate way, from 474 Dorchester Avenue to outheasterly.	7	5	2	5	02127	162 - 196	21	8	9	4	02134
5	/	5	2	5	02127	198 - 260	21	8	9	4	02146
<b>gonquin Square,</b> Dor., at the junction of Algonquin Street, Bradlee Street and						199 - 259 263 - 319, 264 - 320	21 21	9 10	9 9	4 4	02146 02146
Washington Street.	17	1	4	3	02124	Allston Street, Chsn., Public way, from 247					
<b>gonquin Street,</b> Dor., Public way, from 0 Harvard Street to 389 Washington						Bunker Hill Street to 306 Medford Street. Allston Street, Dor., Public way, from 120	2	5	1	1	02129
Street.	17	1	4	3	02124	Centre Street, Doil, Fublic Way, Holl 120 Centre Street to 33 Melville Avenue.	17	6	4	7	02124
<b>lhambra Road,</b> W.R., Public way, from 45 Maple Street to 76 Willow Street.	20	18	6	6	02132	Almont Street, Dor., Public way, from 1451 Blue Hill Avenue to 605 Walk Hill Street.	18	3	5	7	02126
<b>licia Road,</b> Dor., Public way, from 270 Gallivan Boulevard to 73 Mercier Avenue.	17	4	3	7	02124	Almy Street, Bri., from opposite 6 Windom Street to northeasterly.					
<b>Ikyris Road,</b> W.R., Private way, from Amoret Road to south of Altair Road.	20	3	6	6	02132	<b>Note;</b> this street, is under the care, control and custody of the M.D.O.T.	22	1	9	4	02134
<b>Ilandale Street,</b> W.R., Public way, from 1155 Centre Street to the Boston and Brackling Boundary Ling.						*Alna Place, E.B., Private way, from 217 Webster Street to southwesterly.	1	1	1	9	02128
Brookline Boundary Line. 1 - 295 2 - 296	19 20	2 6	6 6	2 2	02130 02130	Alpha Road, Dor., Public way, from 388 Park Street to opposite 37 Waldeck Street.	17	3	4	7	02124
						Alpheus Road, W.R., Public way, from 70 Bateman Street to 595 Beech Street.	18	22	5	6	02131
						*Alpine Place, Rox., Private way, from 54 Alpine Street to northeasterly.	12	1	7	10	02119
						*Alpine Street, H.P., Private way, from 679 River Street to approximately 185 feet northwesterly.	18	5	5	8	02126

northwesterly.


Street	Wd	Prec	Dist	PWD	Zip	Street Wd Prec Dist PWD	Zip
Alpine Street, Rox., Public way, from 41 Regent Street to 46 St. James Street.	12	1	7	10	02119	Amoret Road, W.R., Private way, from Alkyris Road to easterly and westerly.20360	02130
Alpine Way, Dor., Private way, from 5 Caspian Way to 131 Grampian Way.	13	10	3	3	02125	Amory Avenue, Rox., Public way, from 75         Amory Street to approximately 393 feet         northwesterly.       11       4       6       2       0	)2119
Altacrest Road, W.R., Public way, from 27 Ansonia Road to approximately 285 feet southeasterly.	20	16	6	6	02132	<b>Amory Street,</b> Rox., W.R., Public way, from opposite 225 Centre Street to	
*Altair Road, W.R., Private way, from Alkyris Road to 132 Grove Street.	20	3	6	6	02132	170 - 220, 171 - 199 11 4 6 2 0	)2119 )2130
Althea Street, Dor., Public way, from 339 Centre Street to 50 Whitten Street. Odd Even	16 16	4	3 3	7 7	02122 02122	Amory Street Connector, Rox., Public way, from 34 Amory Street to 1579	)2130
	10	5	3	/	02122		02119
Alther Street, Rox., Public way, from 68 Hampden Street to opposite 68 Reading Street.	8	3	7	10	02119	5	)2119
<b>Alvah Kittredge Park</b> , Rox., Public way, from 35 Highland Street to opposite 6 Linwood Street.	9	5	7	10	02119	Amy Court, B.P., Public way, from 65Martha Road to approximately 145 feetsouthwesterly.335810	)2114
Alvan Terrace, Dor., Public way, from 73 Sumner Street to approximately 192 feet northwesterly at the Dorchester North	_		_			Anawan Avenue, W.R., Public way, from 218 Park Street to approximately 130 feet northeast of 355 Belgrade Avenue at the M.B.T.A. Railroad.	
Burial Ground. Alvarado Avenue, H.P., Public way, from 5	7	10	7	3	02125		)2132 )2132
Fairview Avenue to approximately 383 feet westerly. Alveston Street, W.R., Public way, from	18	19	5	8	02136	Anawan Terrace, W.R., Public way, from opposite 31 Anawan Avenue to approximately 133 feet southeasterly.208560	)2132
opposite 29 Greenough Avenue to 33 Seaverns Avenue.	19	6	6	2	02130	*Anchor Street, S.B., Private way, from Butler Street to D Street. 6 1 2 5 0	)2210
<b>*Alveston Terrace,</b> W.R., Private way, from 2 Alveston Street to southeasterly.	19	6	6	2	02130	Anchor Way, S.B., Private way, from Fid Kennedy Avenue to South Jetty.61250	02210
Alward Road, W.R., Public way, from 88 Buchanan Road to 167 Weld Street.	20	6	6	6	02131	Anderer Lane, W.R., Private way, from 905La Grange Street to southeasterly.20201760	)2132
Alwin Street, H.P., Public way, from Dedham Parkway to 236 Turtle Pond Parkway.	18	19	5	8	02136	Anderson Place, B.P., Private way, from 22Anderson Street to northeasterly.54810	02114
Al Zwiercan Way, S.B., Public way, from 82 Boston Street to approximately 42 feet						Anderson Street, B.P., Public way, from 272 Cambridge Street to 65 Pinckney Street.	
southeasterly. Amboy Street, Bri., Public way, from 15	7	8	2	5	02127	1 - 65, 2 - 54 5 4 8 1 0	)2114 )2114
Seattle Street to 10 Windom Street. Ambrose Street, Rox., Public way, from	22	1	9	4	02134	Andover Road, W.R., Public way, from 32Buchanan Road to 1401 Centre Street.20660	)2131
906 Albany Street to Orchard Park Street at Orchard Park. American Legion Highway, H.P., W.R.,	8	3	7	10	02119	Andrew Square, S.B., at the junction of Boston Street, Dorchester Avenue, Dorchester Street, Preble Street and	
Public way, from 783 Blue Hill Avenue to 800 Hyde Park Avenue. 1 - 249	12	7	7	7	02124	Southampton Street.       7       6/8       2       5       0         Andrew Street, W.R.       Note; see John A. Andrew Street.	)2127
2 - 160	14 14	9 11	4 4	7 2	02124 02131	,	
162 - 260, 255 - 261 264 - 520, 265 - 521	14	7	5	2	02131	Andrew P. McArdle Bridge, from 479 Meridian Street (in the City of Boston) to	
524 - 828, 525 - 845 855 - 865	18 18	7 8	5 5	2 2	02131 02131	Pearl Street (in the City of Chelsea). 1 8 1 9 0	02128
Ames Street, Dor., Public way, from Westview Street to approximately 585 feet east of Stratton Street.	14	10	4	2 7	02124	Andrews Footbridge, E.B. Note; see Charles Ernest Andrews Footbridge.	
<b>Amesbury Street,</b> W.R., Public way, from 362 Baker Street to approximately 316 feet	17	10	т	1		Andrews Street, B.P., Public way, from opposite 79 East Canton Street to near 75 East Dedham Street.81210	02118
southwesterly.	20	17	6	6	02132	Andria Road, H.P., Public way, from	
Amherst Street, W.R., Public way, from 40 Belgrade Avenue to 15 Penfield Street.	20	2	5	6	02131	opposite 39 George Street to approximately	)2126

Street	Wd	Prec	Dist l	PWD	Zip	Street	Wd	Prec	Dist	PWD	Zip
<b>Angell Street,</b> W.R., Public way, from 50 American Legion Highway to 861 Blue Hill Avenue.	14	9	4	7	02124	<b>Appian Way</b> , Bri., Public way, from 118 Franklin Street to opposite 66 Raymond Street.	22	2	9	4	02134
*Angus Place, Bri., Private way, from 386 Washington Street to southwesterly.	22	3	9	4	02135	Appleton Street, B.P., Public way, from 398 Columbus Avenue to 439 Tremont					
Anita Terrace, Rox., from 304 Roxbury Street to southeasterly. Public way, from 304 Roxbury Street to						Street. 1 - 67, 2 - 74 69 - 165, 76 - 164	5 4	1 1	2 2	1 1	02116 02116
approximately 138 feet southwesterly. *Private way, from the end of the public way to southeasterly.	11	1	7	10	02119	<ul><li>*Aramon Street, E.B., Private way, from 200 Everett Street to 337 Maverick Street.</li><li>Arbella Road, Dor., Public way, from 44</li></ul>	1	1	1	9	02128
*Ann Street, Dor., Private way, from 38 Minot Street to southeasterly.	16	10	3	7	02122	Gallivan Boulevard to approximately 210 feet northwesterly.	17	12	3	7	02124
Annabel Street, Dor., Public way, from 641 Columbia Road to 47 Sumner Street.	7	10	7	3	02125	Arborcrest Terrace, Dor., Public way, from opposite 50 Gladeside Avenue to 22 Bidgarian Avenue	18	4	4	7	02126
<b>Annafran Street</b> , H.P., W.R., Public way, from 515 Cummins Highway to between and opposite 86 and 92 Roanoke Road.	18	6	5	6	02131	Ridgeview Avenue. <b>Arboretum Road,</b> W.R., Public way, from 3895 Washington Street to approximately 258 foot parthworked to the M.B.T.A.	18	4	4	7	02120
Annapolis Street, Dor., Public way, from 11 Bakersfield Street to opposite 63 Sumner Street.	13	6	3	3	02125	358 feet northwesterly at the M.B.T.A Railroad. Arborfield Road, H.P., W.R., Public way,	19	7	6	2	02131
Annavoy Street, E.B., Public way, from 190 Bayswater Street to 1197 Saratoga						from opposite 30 Mansur Street to 410 Metropolitan Avenue.	18	9	5	6	02131
Street. <b>Annunciation Road,</b> Rox., Public way, from between 520 and 602 Parker Street to	1	12	1	9	02128	<b>Arborough Road,</b> W.R., Public way, from 29 Conway Street to approximately 873 feet northeasterly at the Arnold Arboretum.	20	4	5	6	02131
Ruggles Street (at the rear of 520 Parker Street). Ansel Road, Dor., Public way, from	4	9	7	10	02120	<b>Arborview Road,</b> W.R., Public way, from between and opposite 12 and 14 Malcolm Road to opposite 66 Malcolm Road at					
opposite 54 Ashton Street to 1106 Blue Hill Avenue.	14	12	4	7	02124	Whitcomb Avenue. Arborway, W.R., from Forest Hills Street at	19	2	6	2	02130
*Anselm Terrace, Bri., Private way, from 26 Glenmont Road to approximately 350 feet southeasterly.	22	8	9	4	02135	the Forest Hills Rotary to 116 Prince Street. Note; this is a park road, under the care,					
Anson Street, W.R., Public way, from 204 South Street to approximately 275 feet	22	0	,	4	02155	control and custody of the D.C.R. 1 - 127 2 - 186	19 19	2	6 5	2 2	02130 02130
southeasterly. Ansonia Road, W.R., Public way, from 23	11	10	6	2	02130	135 - 397 194 - 278	19 11	7 9	6 6	2 2	02130 02130
Acacia Road to opposite 54 Baker Street. 1 - 37, 2 - 70 41 - 69	20 20	16 5	6 6	6 6	02132 02132	286 - 406 401 - 549, 412 - 550 <b>*Arborway Terrace,</b> W.R., Private way,	11 11	10 8	6 6	2 2	02130 02130
*Anthony J. Grieco Terrace, E.B., Private way, from 92 Chelsea Street to		-	ĩ	Ū		from 869 Centre Street to approximately 207 feet northerly.	19	8	6	2	02130
northwesterly. <b>Anthony "Rip" Valenti Way</b> , B.P., Public way, from Merrimac Street to 88 North	1	4	1	9	02128	Arbroth Street, Dor., Public way, from opposite 18 Laban Pratt Road to 148 Train Street.	16	7	3	7	02122
Washington Street. 1 - 67, 2 - 66 70 - 92, 71 - 95	3 3	6 4	1 1	1 1	02114 02114	<b>Arbutus Street,</b> Dor., Public way, from 1070 Blue Hill Avenue to 19 Irma Street.	14	12	4	7	02124
Antrim Street, E.B., Public way, from 32 Ashley Street to 1024 Bennington Street.	1	13	1	9	02128	Arcadia Park, Dor., Public way, from 32 Arcadia Street to between 15 and 27 Ditson Street.	15	8	3	3	02122
Antwerp Street, Bri., from 130 Lincoln Street to northeasterly. Public way, from 130 Lincoln Street to 122 Holton Street.						Arcadia Street, Dor., Public way, from 195 Adams Street to 3 Draper Street. 1 - 17 2 - 38, 21 - 29	15 15	9 8	33	3	02122 02122
*Private way, from 122 Holton Street to northeasterly. Odd Even	22 22	2 5	9 9	4 4	02135 02135	Arcadia Street, Rox., W.R., Public way, from 20 Atherton Street to 137 School Street.	11	4	6	2	02112
<b>Appian Place,</b> E.B., Private way, from opposite 176 Marion Street to southwesterly.	1	6	1	9	02128	<b>Arcadia Terrace,</b> Dor., Public way, from 16 Arcadia Street to approximately 110 feet southeasterly.	15	8	3	3	02122

Street	Wd	Prec	Dist	PWD	Zip	Street	Wd	Prec	Dist	PWD	Zip
Arch Street, B.P., Public way, from 31 Milk Street to 50 Summer Street.	3	6	1	1	02110	<b>Arlington Street,</b> Bri., Public way, from between 330 and 339 Market Street to opposite 245 Faneuil Street at 109 Oakland					
<ul> <li>Archdale Road, W.R., from 562 South Street to southeasterly.</li> <li>Public way, from 562 South Street to between 105 and 163 Brookway Road.</li> <li>*Private way, from between and opposite 105 and 163 Brookway Road to</li> </ul>						Street. 1 - 127, 2 - 36 40 - 52 62 - 126 132 - 170, 133 - 157	22 22 22 22 22	12 3 12 10	9 9 9 9	4 4 4 4	02135 02135 02135 02135
southeasterly. <b>Note;</b> the private portion of this street, is under the care, control and custody of the B.H.A.	19	11	5	2	02131	Arlington Street, H.P., Public way, from 760 Metropolitan Avenue at 121 Pierce Street and 4 Riverside Square to 82 Providence Street. 1 - 87, 2 - 70	18	15	5	8	02136
*Archway Street, B.P., Private way, from 65 Richmond Street to northeasterly.	3	1	1	1	02109	74 - 154, 93 - 151	18	14	5	8	02136
<b>Arcola Street,</b> Rox., Public way, from 71 Day Street to approximately 320 feet northwesterly.	10	8	8	2	02130	<b>Armandine Street,</b> Dor., Public way, from 72 Milton Avenue to 777 Washington Street.	17	8	4	7	02124
Ardale Street, W.R., Public way, from 1438 Centre Street to 44 Walter Street.	20	1	5	6	02131	Armington Street, Bri., Public way, from 7 Imrie Road to 14 Islington Street. 10 - 26, 25 - 37 40	21 21	6 7	9 9	4	02134 02134
Ardee Street, E.B., Public way, from 218 Everett Street to between 347 and 363 Maverick Street.	1	1	1	9	02128	<b>Armory Street,</b> Chsn., Public way, from 421 Main Street to approximately 327 feet			-	-	
<b>Arden Street,</b> Bri., Public way, from 26 Coolidge Road to opposite 23 Hooker Street.	22	1	9	4	02134	northeasterly. <b>Armstrong Street,</b> Rox., Public way, from 29 Chestnut Avenue to 40 Mozart Street.	2 10	7 7	1 6	1 10	02129 02130
Ardent Street, W.R., Public way, from 254 Belgrade Avenue to 23 Colberg Avenue.	20	8	5	6	02131	Arnold Place, H.P., Private way, from 18 Avila Road to southwesterly.	18	12	5	8	02136
Ardmore Road, W.R., Public way, from 17 Sidley Road to 68 Theodore Parker Road. Odd Even	20 20	19 7	6 6	6 6	02132 02132	<b>Arrow Street,</b> Chsn., Public way, from Lynde Street to 46 Rutherford Avenue.	2	1	1	1	02129
*Argus Place, Bri., Private way, from 386 Washington Street to southwesterly.	20	3	9	4	02132	Arthur Street, Bri., from between 75 and 97 North Beacon Street to Hichborn Street and after an interval, from Guest Street to approximately 312 feet northeasterly.					
<ul> <li>Argyle Street, Dor., Public way, from 502 Talbot Avenue to 97 Welles Avenue.</li> <li>*Argyle Terrace, Dor., Private way, from 9</li> </ul>	16	3	3	7	02124	Public way, from between 75 and 97 North Beacon Street to Hichborn Street. *Private way, from Guest Street to			_		
Argyle Street to northeasterly at the M.B.T.A. Railroad.	16	3	3	7	02124	approximately 312 feet northeasterly. <b>Arundel Street,</b> B.P., Public way, from 844	22	5	9	4	02135
Arion Street, Dor., Public way, from 554 Columbia Road to Davern Avenue.	13	5	7	3	02125	Beacon Street to Mountfort Street at 2 Buswell Street.	21	2	8	1	02215
<b>Arklow Street,</b> Rox., Public way, from 25 Round Hill Street at Gay Head Street to 37 Walden Street.	10	6	6	2	02130	<b>Arvale Road,</b> Dor., Public way, from 9 Harvard Avenue to approximately 180 feet northwesterly.	14	2	4	3	02121
Arlington Avenue, Chsn., Public way, from 62 Alford Street to the Boston and						Ascot Street, Bri., Public way, from 18 Antwerp Street to 19 Litchfield Street.	22	5	9	4	02135
Somerville Boundary Line. Arlington Court, Bri., Private way, from 72	2	7	1	1	02129	Ash Street, B.P., Public way, from 1 Nassau Street to 28 Oak Street.	3	8	2	1	02111
Arlington Street to southerly. Arlington Square, B.P., at the junction of	22	12	9	4	02135	Ashburton Place, B.P., Public way, from 126 Bowdoin Street to Somerset Street.	3	6	1	1	02108
Arlington Street, Fayette Street, Herald Street, Marginal Road and Tremont Street.	5	1	2	1	02116	Ashcroft Street, W.R., Public way, from 39 Moraine Street to 82 Perkins Street.	19	3	6	2	02130
Arlington Street, B.P., Public way, from opposite 95 Beacon Street to 425 Tremont						*Asheville Path, H.P., Private way, from 52 Deforest Street to 347 West Street.	18	22	5	8	02136
Street. 1 - 19, 2 - 20 21 - 177, 22 - 172	5 5	6 1	8 2	1 1	02116 02116	Asheville Road, H.P., Public way, from 717 Beechmont Street to 59 Deforest Street.	18	22	5	8	02136
Public Garden side.	5	3	8	1	02116	<b>Ashfield Street,</b> W.R., Public way, from 26 Fairview Street to 77 Walter Street.	20	4	5	6	02131
						Ashford Court, Bri., Private way, from opposite 52 Ashford Street to southwesterly.	21	4	9	4	02134

Street	Wd	Prec	Dist I	PWD	Zip	Street	Wd	Prec	Dist	PWD	Zip
Ashford Street, B.P., Bri., Public way, from 300 Babcock Street to 38 Linden Street. 1 - 75, 2 - 68 72 - 120, 77 - 119	21 21	4 3	9 9	4 4	02134 02134	<ul> <li>Athens Street, S.B., Public way, from 75 Dorchester Street to West Second Street near Dorchester Avenue.</li> <li>Note; the portion of Athens Street, from a point approximately 335 feet southeast of</li> </ul>					
*Ashford Terrace, Bri., Private way, from 50 Ashford Street to 15 Wadsworth Street.	21	4	9	4	02134	A Street to B Street, has been discontinued as a public way.					
*Ashland Avenue, W.R., Private way, from 66 Cass Street to opposite 56 Summer Street.	20	5	6	6	02132	1 - 239, 2 - 228 236 - 330, 245 - 337 336 - 400, 349 - 411	6 6 6	1 3 4	2 2 2	5 5 5	02127 02127 02127
Ashland Street, Dor., Public way, from Bernice Street to 40 Park Street.	16	2	3	7	02122	Atherstone Street, Dor., Public way, from opposite 34 Bailey Street to opposite 64 Fuller Street.	17	11	4	7	02124
Ashley Street, E.B., Public way, from 1072 Bennington Street to 61 Boardman Street.	1	13	1	9	02128	*Atherton Avenue, W.R., Private way, from 45 Albano Street to opposite 4309					
Ashley Street, Rox., Public way, from 22 Armstrong Street to 53 Chestnut Avenue.	10	7	6	9	02130	Washington Street. *Atherton Place, Rox., Private way, from	18	10	5	2	02131
<b>Ashmont Court,</b> Dor., Public way, from 451 Ashmont Street to approximately 175 feet southeasterly.	16	9	3	7	02122	21 Atherton Street, Rox., W.R., Public way, from opposite 119 Lamartine Street to	11	4	6	2	02119
Ashmont Park, Dor., Public way, from 212 Ashmont Street to approximately 222 feet				_		opposite 3080 Washington Street at Egleston Square.	11	4	7	2	02119
northwesterly. Ashmont Street, Dor., Public way, from	16	6	3	7	02124	Athol Street, Bri., Public way, from 36 Aldie Street to 17 Raymond Street.	22	2	9	4	02134
247 Neponset Avenue to 760 Washington Street. 1 - 103, 2 - 174 105 - 175 195 - 407	17 17 16	9 11 8	3 4 3	7 7 7	02124 02124 02124	Atkins Street, Bri., from 675 Washington Street to approximately 128 feet northeast of 33 Justin Road. Public way, from 675 Washington Street to 33 Justin Road.					
208 - 426 428 - 600 433 - 537 549 - 603	16 16 16	6 7 9 10	3 3 3	7 7 7 7	02124 02124 02122 02122	<ul> <li>*Private way, from 33 Justin Road to approximately 128 feet northeasterly.</li> <li>Atkinson Street, Rox., Public way, from</li> </ul>	22	13	9	4	02135
<ul> <li>*Ashmore Road, W.R., Private way, from 283 Hyde Park Avenue to approximately 200 feet northwesterly at the M.B.T.A.</li> </ul>	16	10	3	/	02122	Attantic Avenue, B.P., Public way, from Atlantic Avenue, B.P., Public way, from	8	2	2	10	02118
Railroad.	19	7	6	2	02130	227 Commercial Street to 185 Kneeland Street (opposite the South Station					
Ashton Street, Dor., Public way, from 220 Callender Street to 20 Frontenac Street. 1 - 81, 2 - 82 83 - 109, 84 - 110	14 14	12 13	4 4	7 7	02124 02124	M.B.T.A. Railroad Station). <b>Note;</b> There is still a portion of the original Atlantic Avenue (before it was relocated in "1971"), that runs parallel with the current location of Atlantic Avenue, (from Milk					
*Ashwood Terrace, W.R., Private way, from 153 Cummins Highway to 9 Hawthorne Terrace.	19	10	5	2	02131	Street to 237 State Street), that is still a public way. Note; see Old Atlantic Avenue.					
Aspen Street, Rox., Public way, from 62 Copeland Street to 25 Montrose Street.	12	1	7	10	02119	1 - 145, 2 - 214 153 - 627, 216 - 340 342 - 650	3 3 3	1 6 6	1 1 1	1 1 1	02110 02110 02110
Aspinwall Road, Dor., Public way, from 282 Talbot Avenue to 569 Washington Street.						629 - 631 632 - 769	3 3	8 8	2 2	1 1	02210 02210
1 - 41, 2 - 44 47 - 55, 48 - 52	17 17	3 5	4 4	7 7	02124 02124	Atlantic Street, S.B., Public way, from 473 East Fourth Street to 22 Thomas Park.	7	1	2	5	02127
Asticou Road, W.R., Public way, from 310 South Street to Washington Street (opposite the Forest Hills M.B.T.A. Railroad	10	-	ſ	2	00100	Atlantis Street, W.R., Public way, from 82 Lasell Street to 864 Veterans of Foreign Wars Parkway.	20	17	6	6	02132
Station). Astoria Street, Dor., Public way, from 21 Flint Street to approximately 431 feet southwest of Elizabeth Street.	19	7	6	2	02130	Atwill Road, W.R., Public way, from 41 Park Street to approximately 620 feet southeast and southwest of 28 Richwood Street.	20	12	6	6	02132
1 - 49, 2 - 50 59 - 85, 60 - 86	14 18	5 2	4 4	7 7	02126 02126	*Atwood Square, W.R., Private way, from 71 South Street to southwesterly.	11	9	6	2	02130
Athelwold Street, Dor., Public way, from 200 Norwell Street to opposite 21 School Street.	17	1	4	3	02124	Au Bon Pain Way, S.B., Private way, from Fid Kennedy Avenue to South Jetty. Note; this way, is not for public use.	6	1	2	5	02210
						1					

Street	Wd	Prec	Dist I	PWD	Zip	Street	Wd	Prec 1	Dist	PWD	Zip
Auburn Place, Chsn., Private way, from 15 Auburn Street to southeasterly.	2	6	1	1	02129	<b>*Autumn Lane,</b> S.B., Private way, from Boston Wharf Road to Stillings Street.	6	6	1	5	02201
<b>Auburn Square,</b> Chsn., Private way, from 32 Auburn Street to northwesterly.	2	7	1	1	02129	Autumn Street, W.R., Public way, from 2163 Centre Street to 50 Summer Street.	20	5	6	6	02132
Auburn Street, Chsn., Public way, from 366 Bunker Hill Street to 399 Main Street. Odd Even	2 2	6 7	1 1	1 1	02129 02129	<ul><li>Avalon Road, W.R., Public way, from near 240 Maple Street to between 608 and 625 Weld Street.</li><li>Avenue De Lafayette, B.P., Public way,</li></ul>	20	20	6	6	02132
Auburn Terrace, Chsn., Private way, from 47 Auburn Street to southeasterly.	2	6	1	1	02129	from opposite 88 Kingston Street to opposite 537 Washington Street.	3	8	2	1	02111
Auckland Street, Dor., Public way, from 37 Belfort Street to opposite 9 Dewar Street.		0				Avenue Louis Pasteur, Rox., Public way, from 300 Fenway to 221 Longwood Avenue.	4	10	8	10	02115
1 - 47, 2 - 44 64 - 130, 65 - 97	13 15	9 6	3 3	3 3	02125 02125	*Averbuch Terrace, H.P., Private way, from 17 Madison Street to southwesterly.	18	18	5	8	02136
Audubon Circle, B.P., at the junction of Beacon Street and Park Drive.	21	1/2	8	1	02215	Averton Street, W.R., Public way, from 126 Walworth Street to 4441 Washington Street.	20	9	5	5	02131
Augustus Avenue, W.R., Public way, from 1 Ethel Street to 181 Poplar Street. 1 - 77	18	10	5	6	02131	*Avery Place, B.P., Private way, from 17 Avery Street to northeasterly.	3	8	2	1	02111
2 - 78 100 - 120, 107 - 123	18 18	9 10	5 5	6 6	02131 02131	<b>Avery Street,</b> B.P., Public way, from 172 Tremont Street to opposite 580 Washington Street.	3	8	2	1	02111
Auriga Street, Dor., Public way, from 14 Westglow Street to approximately 234 feet northwest of Garner Road at the Mary Hemenway Playground.	16	7	3	7	02122	Avila Road, H.P., Public way, from 1339 River Street to opposite 15 Valencia Road.	18	12	5	8	02111
*Austin Avenue, E.B., Private way, from 1141 Bennington Street to southwesterly at the M.B.T.A. Railroad.	1	12	1	9	02128	*Avon Place, Chsn., Private way, from near and opposite 72 Sullivan Street to southeasterly.	2	5	1	1	02129
Austin Street, Chsn., Public way, from 140 Main Street to the John F. Gilmore Bridge.	2	1	1	1	02129	<b>Avon Street,</b> W.R., Public way, from 431 Pond Street to the Boston and Brookline Boundary Line.	19	2	6	2	02130
Austin Street, H.P., from 35 Gordon Avenue to 90 Sherrin Street. Public way, from 35 Gordon Avenue to 134 Windham Road.						<b>Avondale Street,</b> Dor., Public way, from opposite 15 Richmond Street to 28 St. Gregory Street.	17	13	3	7	02124
*Private way, from 134 Windham Road to 90 Sherrin Street. 1 - 137, 2 - 136 119 - 249, 140 - 260	18 18	12 22	5 5	8 8	02136 02136	Ayles Road, H.P., from 99 Safford Street to approximately 124 feet southeast of 34 Edwardson Street. Public way, from 99 Safford Street to 34					
*Austin Street, W.R., Private way, from 156 American Legion Highway to 337 Harvard Street. Odd	14	11	3	7	02124	Edwardson Street. *Private way, from 34 Edwardson Street to approximately 124 feet southeasterly. 1 - 35, 2 - 36 37 - 101, 46 - 102	18 18	8 15	5 5	8 8	02136 02136
Even	14	9	4	7	02124	Ayr Road, Bri., Public way, from 1914 Beacon Street to opposite 27 Orkney Road.	21	14	9	4	02146



Street		Wd	Prec	Dist	PWI	D Zip	Street	Wd	Prec I	Dist	PWD	Zip
<b>B Street,</b> H.P., Public way, from 14 Park Avenue to the Neponset River		18	18	5	8	02136	<b>Baker Avenue,</b> Dor., Public way, from 18 Bodwell Street to 266 Quincy Street.	15	1	3	3	02125
<b>B</b> Street, S.B., Public way, fro Seventh Street at 284 Dorchester A	Avenue to						<b>*Baker Court,</b> Dor., Private way, from 85 Willow Court to northeasterly.	7	8	2	3	02125
Cypher Street and after an inter 390 Congress Street to 145 Boulevard. <b>Note;</b> the portion of B Street, fror Street to West First Street, is ina for public use. 1 - 249	Seaport n Cypher	6	1	2	5	02127	<ul> <li>Baker Place, W.R., from 346 Baker Street to southwesterly.</li> <li>Public way, from 346 Baker Street to approximately 385 feet southwesterly.</li> <li>*Private way, from the end of the public way to southwesterly.</li> </ul>	20	17	6	6	02132
251 - 399		6	1	2	5	02210	*Baker Street, H.P., Private way, from a					
<b>B Street Footway,</b> H.P., Public w opposite 8 B Street, across the River, to between 39 and 50 Avenue.	Neponset ) Easton	18	18	5	8	02136	passageway in the Town of Dedham to southeasterly. <b>Note;</b> this street, is within the City of Boston, running contiguous to the Boston and Dedham Boundary Line.	18	23	5	8	02136
*Babbitt Street, B.P., Private w 110 Cummington Street to 6 St Street.		20	2	8	10	02215	<b>Baker Street</b> , W.R., Public way, from 2315 Centre Street to the Boston and Newton Boundary Line.					
Babcock Street, B.P., Bri., Pub from Ashford Street to Commonwealth Avenue.							1 - 165, 2 - 166 171 - 367, 180 - 278 290 - 910, 375 - 641	20 20 20	16 5 17	6 6 6	6 6 6	02132 02132 02132
Odd Even		21 21	2 3	8 9	4 4	02215 02215	<b>Baker's Alley,</b> B.P., Private way, from 192 North Street to northwesterly.	3	1	1	1	02113
Babe Ruth Park Drive, S.E Columbia Road to William Boulevard.							<b>Bakersfield Street,</b> Dor., Public way, from 110 Stoughton Street to 26 Willis Street.	13	6	3	3	02125
<b>Note;</b> this is a park road, under control and custody of the D.C.R.	the care,	6	9	2	5	02127	<b>*Baldwin Place,</b> B.P., Private way, from 116 Salem Street to southwesterly.	3	4	1	1	02113
<b>Babson Street,</b> Dor., Public way, fr Blue Hill Avenue to 1556 B Avenue.							*Baldwin Place, Bri., Private way, from 374 Washington Street to southwesterly.	22	3	9	4	02135
1 - 11, 2 - 116 15 - 45 69 - 117		18 18 18	2 3 21	4 5 5	7 7 7	02126 02126 02126	<b>Baldwin Street,</b> Chsn., Public way, from 500 Medford Street to 463 Rutherford Avenue.	2	7	1	1	02129
119 - 135, 120 - 130 <b>*Back Street,</b> B.P., Private was Embedding to Charlescont	ay, from	18	4	4	7	02126	<b>Baldwin Street,</b> H.P., Private way, from 43 Suncrest Road to northwesterly at the M.B.T.A. Railroad.	18	5	5	8	02126
Embankment Road to Charlesgate after an interval, from Charlesgate Granby Street. From Clarendon Street	e West to						<b>Balfour Street,</b> Dor., Public way, from opposite 7 Dalkeith Street to 99 Wayland Street.	13	1	7	3	02125
Embankment Road. From Clarendon Street to		5	6	8	1	02116	Balina Place, Dor., Public way, from 179	15	1	,	5	02125
Street. From Exeter Street to G		5	7	8	1	02116	Norfolk Street to approximately 184 feet northwesterly at the M.B.T.A. Railroad.	17	7	4	7	02124
Street. From Charlesgate East to G	loucester	5 5	8	8	1	02116 02215	Ball Street, Rox., Public way, from Shawmut Avenue opposite Hammond			_		
Street. From Charlesgate West to Street.	Granby	5	9 10	8 8	1	02215	Street to opposite 2000 Washington Street. Ballard Street, W.R., Public way, from 804	9	3	7	10	021119
<b>*Badger Place,</b> Chsn., Private w 65 Green Street to northwesterly.	vay, from	2	4	1	1	02129	Centre Street to 29 Custer Street. *Ballard Way, W.R., Private way, from 31	19	9	6	2	02130
Badger Road, H.P., Public way, Cranmore Road to near 200 V		2	-	1	1	0212)	Jamaica Street to northeasterly. Ballou Avenue, Dor., Public way, from	11	9	6	2	02130
Avenue.		18	17	5	8	02136	opposite 95 Willowwood Street to between 52 and 70 Woodrow Avenue.				_	
<b>Bagnal Street,</b> Bri., Public way, Aldie Street to 48 Holton Street.	from 16	22	2	9	4	02134	1 - 27 2 - 162, 31 - 163	14 14	10 13	4 4	7 7	02124 02124
Bailey Street, Dor., Public way, fr Dorchester Avenue to 824 Wa Street.	ashington	17	11	4	7	02124	*Ballou Place, Dor., Private way, from 14 Ballou Avenue to southeasterly at the M.B.T.A. Railroad. Odd	14	13	4	7	02124
Baird Street, Dor., Public way, fr Blue Hill Avenue to 652 Morton S Odd		14	11	4	7	02124	Even *Balmoral Park, S.B., Private way, from	14	10	4	7	02124
Even		14	14	4	7 7	02124 02124	667 East Eighth Street to southerly.	7	1	2	5	02127

Street	Wd	Prec	Dist	PW	D Zip	Street Wd PrecDist PWD Zip
<b>Balsam Street,</b> Dor., Public way, from 1090 Blue Hill Avenue to opposite 40 Irma Street.	14	12	4	7	02124	Barrows Street, Bri., Public way, from opposite 40 Armington Street to 514 Cambridge Street.2169402134
<b>Bancroft Street,</b> Rox., Public way, from 1891 Columbus Avenue to 43 West Walnut Park.	11	4	6	10	02119	Barry Park, Dor., Public way, from 12 Barry Street to approximately 152 feet southeasterly.153302125
<b>Banfield Avenue</b> , Dor., Public way, from 17 Wooddale Avenue to approximately 413 feet northeasterly.	18	2	4	7	02126	Barry Street, Dor., Public way, from 425 Quincy Street to 42 Richfield Street.1 - 61, 8 - 64153302125
<b>Bangor Road,</b> W.R., Public way, from 26 Bonad Road to 167 Russett Road.	20	19	6	6	02132	69 - 95, 74 - 104152430212597 - 1091513302125
*Banks Street, W.R., Private way, from 65 Brook Farm Road to 33 Furbush Road.	20	17	6	6	02132	<b>Barry Street,</b> H.P., from 1378 River Street to southeasterly at the M.B.T.A. Railroad. Public way, from 1378 River Street to 42
<b>Banton Street,</b> Dor., Public way, from 1815 Dorchester Avenue to approximately 332 feet northwesterly at the M.B.T.A. Railroad.	16	3	3	7	02124	Business Street. *Private way, from 42 Business Street to southeasterly at the M.B.T.A. Railroad. Odd 18 19 5 8 02136
Bantry Way, S.B., Public way, from 734	7	1	2	5	02127	Even 18 18 5 8 02136
East Eighth Street to 183 N Street. Barbara Street, W.R., Public way, from	7	1	2	5	02127	*Barstow Street, Bri., Private way, from 36 Saunders Street to northwesterly. 21 6 9 4 02134
413 Centre Street to 404 South Huntington Avenue.	19	3	6	2	02130	*Bartlett Avenue, W.R., Private way, from 40 and 41 Billings Street to northeasterly and southwesterly.
<b>Barclay Road,</b> W.R., Public way, from opposite 537 La Grange Street to approximately 355 feet southwesterly.	20	13	6	6	02132	<b>Note;</b> Bartlett Avenue, goes in two different directions, from 40 Billings Street to northeasterly and from 41 Billings Street
<b>*Bard Avenue,</b> Rox., Private way, from 235 Dudley Street to southwesterly.	8	4	7	10	02119	to southwesterly.20166602132Bartlett Place, B.P., from 98 Salem Street
<b>Bardwell Street,</b> W.R., Public way, from 20 Ballard Street to 39 South Street.	19	9	6	2	02130	to 18 Cooper Street and 13 Wiget Street. Public way, from 98 Salem Street to approximately 50 feet northwesterly.
<b>Barker Street,</b> Bri., Public way, from opposite 80 Goodenough Street to 109 Parsons Street.	22	12	9	4	02135	*Private way, from the end of the public way to 18 Cooper Street and 13 Wiget Street. 3 4 1 1 02113
*Barlow Street, W.R., Private way, from 28 and 29 Wachusett Street to southeasterly and northwesterly. Note; Barlow Street, goes in two different directions, from 28 Wachusett Street to approximately 206 feet southeasterly and from 29 Wachusett Street to approximately 195 feet northwesterly.	19	7	6	2	02130	Bartlett Street, Chsn., Public way, from 30 Monument Square to 55 School Street and after an interval, from 18 Pearl Street to 37 Walker Street.         2         4         1         1         02129           2 - 26         2         3         1         1         02129           30 - 76, 45 - 91         2         5         1         1         02129           80 - 122, 97 - 125         2         6         1         1         02129
Barna Road, Dor., Public way, from opposite 27 Galty Avenue to opposite 19						Bartlett Street, Rox., Public way, from near
Range Road.	17	4	3	7	02124	3 Dudley Street at 1 John Eliot Square to 2499 Washington Street.9571002119
*Barnard Place, S.B., Private way, from 597 East Second Street to southerly.	6	5	2	5	02127	Basile Street, W.R., Public way, from 14Lindall Street to 4196 Washington Street.19135202131
*Barnard Place, S.B., Private way, from 540 East Third Street to northerly.	6	5	2	5	02127	Basto Terrace, W.R., Public way, from 835         South Street to approximately 328 feet         northeasterly.       20       4       5       2       02131
<b>Barnes Avenue,</b> E.B., Public way, from Shawsheen Road to approximately 110 feet southwest of 3 Thurston Street and from 44 Barnes Avenue to approximately 85 feet northeasterly at the M.B.T.A. Railroad.	1	12	1	9	02128	Batchelder Street, Dor., Public way, from           69 Burrell Street to 68 Clifton Street.           1 - 15, 2 - 30         8 5 7 3 02125           17 - 71, 34 - 62         8 6 7 3 02119
<b>Barnes Street,</b> W.R., Private way, from Durant Street to approximately 95 feet southeast of Berwick Street.	20	17	6	6	02132	Bateman Street, H.P., W.R., Public way, from 583 Beech Street to 20 Grassmere Road.
<b>*Barrett Avenue,</b> S.B., Private way, from 211 M Street to westerly.	7	1	2	5	02127	1 - 89, 2 - 104         18         22         5         8         02131           91 - 119, 106 - 120         18         22         5         8         02136
<b>Barrington Road,</b> Dor., Public way, from 16 Beaumont Street to Elmer Road opposite Rundel Park.	16	8	3	7	02124	Bateswell Road, Dor., Public way, from 68Beaumont Street to opposite 72 ElmerRoad.1683702124

Street	Wd	Prec	Dist	PWI	D Zip	Street	Wd	Prec	Dist	PWD	Zip
<b>Battery Street,</b> B.P., Public way, from 441 Hanover Street to approximately 242 feet northeast of 357 Commercial Street.	2				00100	<b>Beachview Road,</b> E.B., Public way, from 63 Montmorenci Avenue at Drumlin Road to 63 Orient Avenue.	1	14	1	9	02128
1 - 41 2 - 50	3 3	1 2	1 1	1 1	02109 02109	Beacon Street, B.P., Bri., Public way, from					
<b>Battery Wharf</b> , B.P., Private way, from opposite 390 Commercial Street to northeasterly.	3	2	1	1	02109	opposite 58 Tremont Street to the Boston and Brookline Boundary Line (at St. Mary's Street) and after an interval (Beacon Street passes through the Town of Drachling) for the Destreet Deschling					
<ul> <li>Batterymarch Street, B.P., Public way, from 174 High Street to Water Street at 1 Liberty Square.</li> <li>Note; there is a branch to Batterymarch Street, from 42 Batterymarch Street to 75 Broad Street, this branch, is part of the</li> </ul>						<ul> <li>Brookline), from the Boston and Brookline</li> <li>Boundary Line (at Ayr Road) to the Boston and Newton Boundary Line (at Stone Avenue).</li> <li>Note; the portion of Beacon Street, from 700 Beacon Street to approximately 440 feet southwest of Mountfort Street, is under</li> </ul>					
Public way.	3	6	1	1	02109	the care, control and custody of the					
<b>Baxter Street,</b> S.B., Public way, from opposite 62 C Street to opposite 207 E Street.	6	2	2	5	02127	M.D.O.T. 1 - 7, 2 - 22, 9 - 25 27 - 65, 28 - 66	3 5	6 3	1 8	1 1	02108 02108
	0	2	2	5	02127	67 - 99, 68 - 98	5	5	8	1	02108
<b>*Bay Street,</b> B.P., Private way, from 56 Fayette Street to southeasterly.	5	1	2	1	02116	100 - 180, 101 - 201 182 - 280, 203 - 297	5 5	6 7	8 8	1 1	02116 02116
<b>Bay Street,</b> Dor., Public way, from 1152						282 - 400, 299 - 399	5	8	8	1	02116
Dorchester Avenue to approximately 90						401 - 489, 402 - 504	5	9 9	8	1	02115
feet southeast of South Sydney Street at the M.B.T.A. Railroad.						491 - 535, 504 - 538 541 - 721, 590 - 722	5 5	9 10	8 8	1 10	02215 02215
1 - 69, 2 - 34	15	6	3	3	02125	776 - 880, 777 - 843	21	2	8	4	02215
40 - 70	13	10	3	3	02125	845 - 925, 896 - 930	21	14	9	4	02146
Bayard Street, Bri., Public way, from 21						1862A - 1868, 1914 - 1960 1927 - 1975	21 21	14 14	9 9	4 4	02146 02146
Myrick Street to 243 North Harvard Street.	22	1	9	4	02134	1962 - 2002	21	15	9	4	02140
<b>Bayside Street,</b> Dor., Public way, from 183 Savin Hill Avenue to approximately 279 feet southwesterly at the McConnell Park.	13	10	3	3	02125	1977 - 2193 2496 2498 - 2506	21 21 21	16 16 16	9 9 9	4 4 4	02146 02167 02146
	15	10	5	5	02125				-	-	
*Bay State Place, S.B., Private way, from 543 East First Street to southerly.	6	5	2	5	02127	<b>Beacon Street,</b> H.P., Public way, from 172 Fairmount Avenue to the Boston and Milton Boundary Line.	18	16	9	4	02136
<b>Bay State Road,</b> B.P., Public way, from opposite 583 Beacon Street at Charlesgate West to Soldiers Field Road.						*Beal Place, H.P., Private way, from 20 Imbaro Road to southeasterly.	18	19	5	8	02136
<b>Note;</b> the portion of Bay State Road, from Granby Street to Soldiers Field Road, is under the care, control and custody of the D.C.R.						<b>Beale Street,</b> Dor., Public way, from 1996 Dorchester Avenue to approximately 551 feet northeasterly at the M.B.T.A. Railroad.	16	8	3	7	02124
1 - 219, 2 - 218 225 - 343, 226 - 342	5 21	10 2	8 8	10 10	02215 02215	Bearse Avenue, Dor., Public way, from near 30 Medway Street to approximately 320					
<b>Bayswater Street,</b> E.B., from 1035 Saratoga Street near Barnes Avenue to southeast of 36 Annavoy Street.						feet northeast of Butler Street at the Neponset River Reservation.	17	13	3	7	02124
Public way, from 1035 Saratoga Street to 36 Annavoy Street.						Beatty Circle, Dor. Note; see Dr. Mary Moore Beatty Circle.					
*Private way, from 36 Annavoy Street to southeasterly.	1	12	1	9	02128	<b>Beaufield Street</b> , Dor., Public way, from 27 Granite Avenue to approximately 304 feet southwesterly.	16	11	3	7	02124
<b>*Bay View Place,</b> S.B., Private way, from 558 East Eighth Street to northerly.	7	2	2	5	02127	*Beauford Lane, Dor., Private way, from Dacia Street between Dewey Street and					
<b>Beach Street,</b> B.P., Public way, from 727 Atlantic Avenue to 684 Washington Street.	3	8	2	1	02111	Woodcliff Street to opposite 120 Howard Avenue.	13	1	7	10	02125
<b>Beach Street,</b> Dor., Public way, from 193 Freeport Street to 37 Park Street.	16	2	3	7	02122	<b>Beaufort Road,</b> W.R., Public way, from 539 Centre Street to Lakeville Road.	19	5	6	2	02130
<b>Beacham Street,</b> Chsn., Public way, from 20 Arlington Avenue to Main Street (at the rear of 10 Alford Street) near Sullivan						<b>Beaumont Street,</b> Dor., Public way, from 697 Adams Street to 26 Carruth Street.	16	8	3	7	02124
Square. Beach Point Place, Dor., Private way, from	2	7	1	1	02129	*Beaver Place, B.P., Private way, from 71 Brimmer Street to David G. Mugar Way.	5	5	8	1	02108
Harbor Point Boulevard to Ocean View Drive.	13	3	3	3	02125	<b>Beaver Street,</b> B.P., Public way, from 91 Beacon Street to opposite 25 Beaver Place.	5	5	8	1	02108

Street	Wd	Prec	Dist	PW	D Zip	Street	Wd	Prec	Dist	PWD	Zip
<b>Beaver Street,</b> H.P., from Enneking Parkway to opposite 244 Reservation Road.						<b>Beethoven Street,</b> W.R., Public way, from opposite 4 Arcadia Street to 3099 Washington Street.	11	4	6	6	02119
Public way, from opposite 244 Reservation Road to approximately 525 feet northeast of 45 Cleveland Street.						<b>Belden Square,</b> Dor., Public way, from 15 Belden Street to Ramsey Street.	7	10	7	3	02125
*Private way, from the end of the public way to Enneking Parkway.	18	12	5	8	02136	Belden Street, Dor., Public way, from 764 Dudley Street to 20 Humphreys Street.	7	10	7	3	02125
<b>Beck Street</b> , E.B., Public way, from Bremen Street to between 481 and 570 Chelsea Street.						<b>Belfort Street,</b> Dor., Public way, from 1048 Dorchester Avenue to opposite 75 Saxton Street.					
East side. West side.	1 1	11 10	1 1	9 9	02128 02128	1 - 43 2 - 60	13 13	9 8	3 3	3	02125 02125
<b>Becket Street,</b> Dor., Public way, from 338 Gallivan Boulevard to 3 Van Winkle Street.	16	11	3	7	02124	45 - 53 Belgrade Avenue, W.R., Public way, from	13	10	3	3	02125
Beckler Avenue, S.B., Public way, from 292 K Street to approximately 221 feet	ſ			-	00107	1736 Centre Street to 760 South Street. 1 - 207, 2 - 232 209 - 347, 234 - 338	20 20	2 8	5 5	6 6	02131 02131
northeasterly. *Beckwith Street, Dor., Private way, from	6	6	2	5	02127	340 - 370, 349 - 365 392 - 404, 399 - 447	20 20	8 7	5 6 6	6 6	02132 02132
Hillsboro Street to 9 Harrow Street and from 24 Harrow Street to approximately 88 foot northworteely	7	10	7	7	02125	408 - 420 434 - 446	20 20	11 18	6	6 6	02132 02132
feet northwesterly. <b>Bedford Street,</b> B.P., Public way, from 50 Chauncy Street to 125 Summer Street at	/	10	/	/	02123	*Belgrade Terrace, W.R., Private way, from 361 Belgrade Avenue to approximately 125 feet northeasterly at the	•	0	_	ć	
Church Green. Beech Street, H.P., W.R., Public way, from	3	8	2	1	02111	M.B.T.A. Railroad. Belgravia Place, B.P., Private way, from 19	20	8	5	6	02132
Beechmont Footway to 408 Belgrade Avenue.						Charter Street to northeasterly. <b>*Bell Court,</b> S.B., Private way, from 104 D	3	1	1	1	02113
58 - 64 59 - 67	20 20	7 11	6 6	6 6	02132 02132	Street to 70 Old Colony Avenue.	6	2	2	5	02127
92 - 184, 93 - 203 186 - 370, 205 - 319 325 - 573	20 20 18	8 9 11	5 5 5	6 6 6	02131 02131 02131	Bellaire Road, W.R., Public way, from opposite 19 Burnside Avenue to 47 Cerdan Avenue.	20	6	6	6	02131
374 - 580 577 - 665, 584 - 664	18 18	10 22	5 5	6 6	02121 02121 02131	Bellamy Street, Bri., from 51 Burton Street to easterly.					
<b>Beechcroft Street,</b> Bri., Public way, from 272 Faneuil Street to 505 Washington Street.	22	10	9	4	02135	Public way, from 51 Burton Street to Matchett Street. *Private way, from Matchett Street to		10	0		
<b>Beecher Street,</b> W.R., Public way, from 50 Payleton Street to 05 Payl Core Street	19	1	6	2	02120	easterly. Belle Avenue, W.R., Public way, from 84	22	13	9	4	02135
Boylston Street to 95 Paul Gore Street. Beech Glen Street, Rox., Public way, from		1	6		02130	Baker Street to opposite 80 Northdale Road.	20	16	6	6	02132
60 Fort Avenue to 165 Highland Street. Beechland Circle, W.R., Public way, from	11	1	7	10	02119	<b>Bellevue Street,</b> Dor., Public way, from 89 Barry Street to 435 Columbia Road.					
Beechland Circle to between and opposite 4555 and 4577 Washington Street.						1 - 145, 2 - 20 24 - 34 36 - 80	15 15	1 4 2	33	3	02125 02125 02125
<b>Note;</b> this street, was formerly called Beechland Street.	18	11	5	6	02131	82 - 104	15 15	3 2	3 4	3 3	02125 02125
<b>Beechmont Footway,</b> H.P., Public way, from near 665 Beech Street to near 705 Beechmont Street.	18	22	5	6	02136	Bellevue Street, W.R., Public way, from 89 Bellevue Hill Road to 1942 Centre Street. 1 - 5, 2 - 6	20	12	6	6	02132
Beechmont Street, H.P., Public way, from Beechmont Footway to near 141 Sherrin						13 - 223, 68 - 226 14 - 60 225 - 327, 228 - 328	20 20 20	14 11 10	6 6 6	6 6 6	02132 02132 02132
Street at Goff Street. <b>Beechmont Terrace</b> , H.P., Public way, from 758. Backboort Street to approximately	18	22	5	6	02136	Bellevue Hill Road, W.R., from 87 La Grange Street to 767 West Roxbury					
<ul><li>758 Beechmont Street to approximately 668 feet northeasterly and northwesterly.</li><li>Beechwood Street, Dor., Private way, from</li></ul>	18	22	5	6	02136	Parkway. <b>Note;</b> this is a park road, under the care, control and custody of the D.C.R.	20	10	6	6	02132
opposite 50 Wilrose Street to southwesterly.	14	1	4	3	02121	<b>Bellflower Street,</b> Dor., Public way, from 134 Boston Street to 769 Dorchester Avenue.	7	8	2	3	02125
*Beechwood Street, Dor., Private way, from opposite 201 Geneva Avenue to Jeanne Drive.	14	1	4	8	02121	Avenue. Bellingham Place, B.P., Private way, from 85 Revere Street to northwesterly.	5	8 4	2	5	02125
		•		5		in the subsection for the country.	2		5		

Street	Wd	Prec	Dist	PW	D Zip	Street	Wd	Prec	Dist	PWD	Zip
<b>Bellvista Road,</b> Bri., Public way, from 198 Allston Street to the Boston and Brookline Boundary Line.	21	8	9	4	02146	Berkeley Street, B.P., Public way, from James J. Storrow Memorial Drive to 505 Tremont Street.					
<b>*Belmont Place,</b> E.B., Private way, from 122 Everett Street to northeasterly.	1	2	1	1	02128	<b>Note;</b> the portion of Berkeley Street, from Beacon Street to the James J. Storrow Memorial Drive, is under the care, control					
<b>Belmont Street,</b> Chsn., Public way, from 295 Bunker Hill Street to between 354 and 412 Medford Street.	2	5	1	1	02129	and custody of the D.C.R. <b>Note;</b> the portion of Berkeley Street, from a point approximately 55 feet northwest of Cortes Street to approximately 252 feet					
<b>Belmore Terrace,</b> W.R., Public way, from 14 Boylston Street to 15 Oakview Terrace.	19	1	6	2	02130	southeasterly, is under the care, control and custody of the M.D.O.T.	-		•		
Belnap Road, H.P., Public way, from 6 Eastmont Road to 80 Leighton Road.	18	19	5	8	02136	1 - 221, 2 - 140 142 - 218 224 - 308, 225 - 307	5 4 5	1 2 6	2 2 8	1 1 1	02116 02116 02116
<b>Belnel Road,</b> H.P., Public way, from 57 Osceola Street to between 36 Poydras Street and 750 River Street.	18	5	5	8	02126	*Berkshire Street, Dor., Private way, from 79 Beaumont Street to 33 Westmoreland Street.	16	8	3	7	02124
Belton Street, Dor., Public way, from 629 Gallivan Boulevard to 184 Milton Street.	16	12	3	7	02124	Bernard Street, Dor., Public way, from 144 Harvard Street to approximately 1,000 feet	10	0	5	,	02121
<b>Belvidere Street,</b> B.P., Rox., Public way, from opposite 120 Huntington Avenue at West Newton Street to 154 Massachusetts						southeast of 91 Talbot Avenue at the M.B.T.A. Railroad. 1 - 19	14	2	4	3	02124
Avenue.						2 - 164, 43 - 93	14	2	4	3/7	02124
1 - 71, 2 - 42	4	6	8	1	02115	21 - 41	14	7	4	3	02124
50 - 108	4	2	2	1	02115	95 - 159	14	10	4	7	02124
75 - 123	4	5	7	1	02115	Bernard Ollistics Circle Drivet the					
<b>Bennet Place,</b> E.B., Private way, from 24 White Street to northerly.	1	8	1	9	02128	Bernardo O'Higgins Circle, Bri., at the junction of Kilsyth Road and Lanark Road.	21	12	9	4	02146
-						Bernice Street, Dor., Private way, from 65 Ashland Street to southerly.	16	2	3	7	02122
<b>Bennet Street,</b> B.P., Public way, from between and opposite 150 and 200 Harrison Avenue to approximately 240 feet porthwasterly	3	8	2	1	02111	*Berry Street, Dor., Private way, from 47 Redfield Street to southeasterly.	16	2 10	3	7	02122
northwesterly. Bennett Street, Bri., Public way, from 359 Market Street to 91 Oakland Street.	3	0	2	1	02111	Bertram Street, Bri., Public way, from 210 North Harvard Street to 9 Travis Street.	22	1	9	4	02122
1 - 27, 41 - 89 2 - 38, 29 - 37	22 22	12 3	9 9	4 4	02135 02135	Bertson Avenue, W.R., Public way, from		1	,	·	02151
42 - 126, 95 - 131	22	10	9	4	02135	opposite 180 Dent Street to 632 La Grange Street.					
,						Odd	20	17	6	6	02132
<b>Bennington Street,</b> E.B., Public way, from 2 Porter Street at Central Square to the Boston and Revere Boundary Line.						Even	20	12	6	6	02132
1 - 125, 2 - 200	1	6	1	9	02128	Berwick Street, W.R., Public way, from 382 Baker Street to Barnes Street.	20	17	6	6	02132
149 - 187	1	5	1	9	02128	582 Daker Street to Dames Street.	20	1/	0	0	02132
202 - 466, 215 - 465	1	10	1	9	02128	Beryl Street, W.R., Public way, from 38					
467 - 619, 468 - 704	1	11	1	9	02128	Aldrich Street to 317 Cornell Street.			_		
621 - 1349, 1170 - 1350	1	12	1	9	02128	1 - 49	20	9	5	6	02131
708 - 1154	I	13	1	9	02128	2 - 78	20	8	5 5	6	02131
Benson Street, Bri., Public way, from 32 Antwerp Street to 35 Litchfield Street.	22	5	9	4	02135	57 - 79 Bethune Way, Rox., Public way, from	20	2	3	6	02131
<b>Bentham Road,</b> Dor., Public way, from opposite 50 Draper Street to between 97 and 107 Mt. Ida Bood	15	0	2	2	02122	Eustis Street between 1010 Harriosn Avenue and opposite 36 Dearborn Street to opposite 93 Zeigler Street.	8	4	7	10	02119
and 107 Mt. Ida Road.	15	9	3	3	02122	Beverly Street, B.P., from Causeway Street					
<b>Bentley Street,</b> Bri., Public way, from 35 Henshaw Street to 22 Sparhawk Street.	22	3	9	4	02135	between Haverhill Street and Medford Street to opposite 45 North Washington					
Benton Street, Rox., Public way, from 716 Columbus Avenue to 981 Tremont Street.	9	4	7	10	02120	Street. <b>Note;</b> this street, is under the care, control and custody of the M.D.O.T.	3	4	1	1	02114
Beram Avenue, W.R., Public way, from 417 Beech Street to Beechland Circle.	18	11	5	6	02131	<b>Bexley Road,</b> W.R., Public way, from 122 Florence Street to 4164 Washington Street.	19	13	5	2	02131
						<b>Bickford Avenue,</b> Rox., Public way, from 107 Heath Street to 36 Wensley Street.	10	-	0	10	00100
						Odd Even	10 10	5 6	8 6	10 10	02120 02120

Street	Wd	Prec	Dist	PWI	) Zip	Street	Wd	Prec	Dist	PWD	Zip
<b>Bickford Street,</b> Rox., Public way, from between and opposite 288 and 296 Centre Street to opposite 89 Heath Street. 1 - 21, 2 - 116 31 - 115	10 10	7 6	6 6	10 10	02130 02130	<ul> <li>Birchland Terrace, W.R., Public way, from 45 Birchland Avenue to approximately 155 feet northwesterly.</li> <li>Birchwood Street, W.R., Public way, from</li> </ul>	20	16	6	6	02132
Bicknell Street, Dor., Public way, from opposite 31 Bradshaw Street to 165						351 Grove Street to 5268 Washington Street.	20	15	6	6	02132
Harvard Street. Odd Even	14 14	2 7	4 4	3 3	02121 02121	<ul> <li>*Bird Place, W.R., Private way, from 1931 Centre Street to northwesterly.</li> <li>Bird Street, Dor., Public way, from 21</li> </ul>	20	12	6	6	02132
<b>Bigelow Circle,</b> Bri., Public way, from 129 Bigelow Street to approximately 180 feet southeasterly.	22	7	9	4	02135	Hancock Street to 160 Magnolia Street. 1 - 53 2 - 102, 61 - 103 109 - 137, 110 - 138	13 15 13	5 1 4	7 3 7	3 3 3	02125 02125 02125
<b>Bigelow Street,</b> Bri., Public way, from 71 Brooks Street to opposite 602 Washington Street.						Birmingham Parkway, Bri. Note; see Leo M. Birmingham Parkway.				-	
2 - 118 3 - 205 128 - 260	22 22 22	13 7 11	9 9 9	4 4 4	02135 02135 02135	<b>*Biscoe Place,</b> Chsn., Private way, from 56 Russell Street to southwesterly.	2	6	1	1	02129
<b>*Billings Lane,</b> W.R., Private way, from 251 Pond Street to approximately 608 feet						<b>Bishop Street,</b> W.R., Public way, from 15 Everett Street to 6 Newbern Street.	19	6	6	2	02130
<ul><li>Billings Street, W.R., Public way, from 102 Oakmere Street to 304 Spring Street.</li></ul>	19 20	2 16	6 6	6	02130 02132	<b>Bishop Joe L. Smith Way,</b> Dor., Public way, from between 74 and 91 Geneva Avenue to 98 Washington Street.	14	3	4	3	02121
<b>Bilodeau Road,</b> Dor., Public way, from 36 Washington Street to approximately 250 feet northeasterly.	14	3	4	3	02121	<b>*Bismarck Street,</b> Dor., Private way, from 755 Cummins Highway to approximately 142 feet southwest of 80 Fairlawn Avenue.	18	21	5	8	02126
<b>Biltmore Street,</b> W.R., Public way, from 258 Chestnut Avenue to 291 Lamartine	14	5	1	5	02121	<b>Bismarck Street,</b> W.R., Public way, from 173 Boylston Street to Porter Street.	11	6	6	6	02130
Street. Odd Even	19 19	4 6	6 6	2 2	02130 02130	<b>Bispham Street,</b> Dor., Public way, from 60 Gibson Street to 112 Park Street.	16	1	3	7	02122
<b>Binford Street,</b> S.B., from a point approximately 499 feet northwest of and	19	0	0	2	02150	<b>Blaban Place,</b> Chsn., Private way, from 92 Pearl Street to northwesterly.	2	5	1	1	02129
between 200 and 300 A Street to approximately 300 feet southeast of and between 200 and 300 A Street.						Black Falcon Avenue, S.B., Private way, from 1 Design Center Place to easterly.	6	1	2	5	02210
Public way, from between 200 and 300 A Street to approximately 499 feet northwesterly.						*Blackfan Circle, Rox., Private way, from 283 Longwood Avenue to approximately 373 feet northeasterly.	4	10	8	10	02115
*Private way, from between 200 and 300 A Street to approximately 300 feet southeasterly.	6	1	2	5	02210	*Blackfan Street, Rox., Private way, from 300 Longwood Avenue to southwesterly.	4	10	8	10	02115
<b>Binney Street,</b> Rox., from near and opposite 74 Fenwood Road to northeast of 333 Longwood Avenue.						<b>Blackinton Street,</b> E.B., Public way, from between 1072 and 1088 Bennington Street at Ashley Street to opposite 202 Leyden Street.	1	13	1	9	02128
Public way, from near and opposite 74 Fenwood Road to 333 Longwood Avenue. *Private way, from 333 Longwood Avenue to northeasterly.	4	10	8	10	02115	<b>Blackstone Street,</b> B.P., Public way, from North Street opposite Clinton Street to Sudbury Street at Haymarket Square.	3	6	1	1	02109
*Biosquare Drive, B.P., Private way, from East Concord Street at the rear of 710 Albany Street to Frontage Road	·		÷			<b>Blackwell Street,</b> Dor., Public way, from near 4 Bowman Street to 321 Neponset Avenue.	16	10	3	7	02122
(Southbound side).	8	1	2	5	02118	<b>Blackwood Street,</b> B.P., Public way, from 158 St. Botolph Street to approximately					
<b>*Birch Road,</b> W.R., Private way, from Dana Road at the rear and opposite of 241 Cottage Road to 165 Grove Street.	20	15	6	6	02132	266 feet southeasterly at the M.B.T.A. Railroad.	4	5	7	1	02115
<b>Birch Street,</b> W.R., Public way, from 166 Durnell Avenue to 760 South Street.	20	2	5	6	02131	<b>Blagden Street,</b> B.P., Public way, from 90 Exeter Street to 1 Huntington Avenue.	4	2	2	10	02116
<b>Birchcroft Road,</b> H.P., Public way, from 40 Blake Street to approximately 150 feet northwest of 38 Pinewood Street.	18	6	5	8	02126	<b>Blaine Street,</b> Bri., Public way, from 120 Braintree Street to approximately 405 feet southwesterly.	22	2	9	4	02134
<b>Birchland Avenue,</b> W.R., Public way, from 77 Cass Street to 39 Johnson Street.	20	16	6	6	02132	Blake Street, Dor., H.P., Public way, from 146 Greenfield Road to 811 River Street. 1 - 47	18	5	5	8	02126

Street	Wd	Prec	Dist	PWI	) Zip	Street	Wd	Prec	Dist	PWD	Zip
2 - 150, 49 - 153 Blakemore Street, W.R., Public way, from opposite 225 Florence Street to 435 Hyde	18	6	5	8	02126	Blue Hill Avenue, Dor., Rox., W.R., Public way, from 409 Dudley Street to 530 River Street at Mattapan Square. Note; the bridge crossing over the					
Park Avenue. From Florence Street to the M.B.T.A. Railroad, Odd. From Florence Street to the M.B.T.A.	19	13	5	2	02131	M.B.T.A. Railroad, near Woodhaven Street, is under the care, control and custody of the M.D.O.T.	10	7	2	2/10	02121
Railroad, Even.	19	10	5	2	02131	Franklin Park side. 1 - 65, 35 - 130	12 8	7 7	3 7	3/10	
From Hyde Park Avenue to the M.B.T.A. Railroad, Odd.	19	12	6	2	02131	2 - 34 67 - 249	8 12	5 4	7 7	3/10 3/10	02119 02119
From Hyde Park Avenue to the M.B.T.A. Railroad, Even.	18	7	5	2	02131	134 - 218, 230 - 292 253 - 279	13 12	1 6	7 7		02119 02119
<b>Blakeville Street,</b> Dor., Public way, from 150 Bowdoin Street to 58 Olney Street.	15	2	4	3	02121	281 - 345 294 - 310 312 - 428	12 13 14	6 1 1	7 7 4	3/10 3/10	02121 02121 02121
<b>Blanchard Street,</b> Rox., Public way, from 64 Bartlett Street to 40 Norfolk Street.	9	5	7	3	02119	347 - 451 430 - 476 453 - 577	12 14 12	2 1 7	7 4 7		02121 02121 02121
Blanche Street, Dor., Public way, from opposite 55 Everdean Street to 116 Victory Road.	16	2	3	7	02122	478 - 658 660 - 680 682 - 760 762 - 788	14 14 14 14	3 6 7 7	4 4 4 4	3/10 3 3 3	02121 02121 02121 02121 02124
<b>Blandford Street Steps</b> , B.P., Public way, from near 700 Beacon Street at the bridge crossing over the Massachusetts Turnpike to Blandford Street (Now Discontinued).	5	10	8	1	02215	783 - 939, 798 - 870 890 - 966 947 - 1141 968 - 1138	14 14 14 14	9 10 11 12	4 4 4 4	7 7 7 7 7	02124 02124 02124 02124 02124
Blanvon Road, W.R., Public way, from 299 Hyde Park Avenue to approximately 208 feet northwesterly at the M.B.T.A. Railroad. Odd Even	19 19	7 12	6 6	2 2	02130 02130	1140 - 1170 1143 - 1175 1177 - 1305 1178 - 1246 1248 - 1282 1284 - 1376	14 14 14 14 14 18	13 14 14 5 14 2	4 4 4 4 4	7 7 7 7 7 7	02124 02124 02126 02126 02126 02126 02126
Blenford Road, Bri., Public way, from 125 Colborne Road at 24 Melton Road to the rear of 28 Priscilla Road. 28 - 52 33 - 41	21 21	11 13	9 9	4	02135 02135	1323 - 1357 1379 - 1473, 1410 - 1468 1489 - 1537, 1510 - 1520 1526 - 1680, 1539 - 1671 <b>Blue Hills Parkway,</b> Dor., from near 530	14 18 18 18	8 3 21 4	4 5 5 4	7 7 7 7	02126 02126 02126 02126
<b>Bloomfield Street,</b> Dor., Public way, from 451 Geneva Avenue to 50 Greenbrier Street.	17	2	4	3	02124	River Street at Mattapan Square to the Boston and Milton Boundary Line. <b>Note;</b> this is a park road, under the care, control and custody of the D.C.R.	18	4	4	7	02126
Bloomington Street, Dor., Public way, from 32 Tolman Street to 985 William T. Morrissey Boulevard.	16	10	3	7	02122	*Blue Jay Circle, W.R., Private way, from West Main Street to West Main Street.	14	9	4	7	02124
<b>Blossom Court,</b> B.P., Public way, from Blossom Street between Emerson Place and William Cardinal O'Connell Way to						*Blue Ledge Drive, W.R., Private way, from East Boundary Road to opposite 4607 Washington Street.	18	11	5	6	02131
approximately 270 feet northeasterly. Blossom Street, B.P., Public way, from	3	5	8	1	02114	<b>Blue Ledge Terrace,</b> W.R., Private way, from Blue Ledge Drive to southeasterly.	18	11	5	6	02131
opposite 236 Cambridge Street to near 275 Charles Street.	3	5	8	1	02114	Blue Star Memorial Highway, W.R., from 320 Spring Street to the Boston and Dedham Boundary Line.					
<b>Bluefield Terrace,</b> Dor., Public way, from 75 Gladeside Avenue to 34 Ridgeview Avenue.	18	4	4	7	02126	Note; this was a portion of the Veterans of Foreign Wars Parkway, that was re-named, under Chapter 435 of the Acts of 1947. Note; this highway, is under the care, control and custody of the M.D.O.T.	20	16	6	6	02132
						<b>*Blueview Circle,</b> W.R., Private way, from 5 Blueview Road to approximately 330 feet southerly.	20	3	6	6	02132
						*Blueview Road, W.R., Private way, from West Boundary Road to 74 Woodley Avenue.	20	3	6	6	02132

**Board Alley,** B.P., Public way, from 237 Hanover to southeasterly.

3 3 1 1 02113

					) Zip	Street
<b>Boardman Street,</b> E.B., Public way, from 2 Ford Street at 970 Saratoga Street to near and opposite 440 William F. McClellan Highway.	1	13	1	9	02128	Boston University Bridge, from 78: Commonwealth Avenue (in the City o Boston) to Memorial Drive (in the City o Cambridge. Note; this bridge, is under the care, contro
<b>Bobolink Street,</b> W.R., Public way, from 40 La Grange Street to opposite 45 Pheasant Street.	20	10	6	6	02132	and custody of the D.C.R.
Bodwell Street, Dor., Public way, from 92 Bird Street to 410 Columbia Road.	15	10	3	3	02132	<b>Boston Wharf Road,</b> S.B., Public way from Seaport Boulevard to approximatel 300 feet southwest of 381 Congress Stree
<b>Bogandale Road,</b> W.R., Public way, from 2160 Centre Street to approximately 785 feet southeasterly.	20	5	6	6	02123	at West Service Road. <b>Bostonia Avenue,</b> Bri., Public way, from 5- Breck Avenue to approximately 285 fee southeast of 12 Regal Street.
<b>Bolster Street,</b> Rox., Public way, from opposite 28 Mozart Street to 10 Wyman Street.	10	9	6	2	02130	*Boswell Lane, Chsn., Private way, from 146 Bunker Hill Street to Concord Avenue.
*Bolton Place, Chsn., Private way, from 133 High Street to northeasterly.	2	9	6	2	02130	<b>Bosworth Street</b> , B.P., from 45 Provinc Street to 100 Tremont Street.
<b>Bolton Street,</b> S.B., Public way, from 47 Dorchester Street to opposite 100 West Second Street at A Street.						Public way, from 100 Tremont Street to Chapman Place. *Private way, from Chapman Place to 4: Province Street.
<b>Note;</b> the portion of Bolton Street, from a point approximately 325 southeast of opposite 100 West Second Street at A						<b>Bothwell Road,</b> Bri., Public way, from 23' Faneuil Street to 19 Hobson Street.
Street to a point approximately 127 feet northwest of opposite 135 B Street, has been discontinued as a public way.	ć			-		<b>Boulevard Terrace,</b> Bri., Public way, from opposite 196 Allston Street to 1462 Commonwealth Avenue.
1 - 149, 2 - 144 153 - 245, 156 - 194 202 - 314, 253 - 317	6 6 6	1 3 4	2 2 2	5 5 5	02127 02127 02127	<b>Bourne Street,</b> W.R., Public way, from Neponset Avenue opposite 628 Canterbury Street to 89 Walk Hill Street.
<b>Bonad Road,</b> Dedham, W.R., Private way, from Lower East Street (in the Town of Dedham) to a point near the rear of 5341						1 - 21. 2 - 216 25 - 215
Washington Street (in the City of Boston). <b>Bonad Road,</b> W.R., Public way, from 443 Weld Street to the Boston and Brookline	20	15	6	6	02026	<b>Bournedale Road,</b> W.R., Public way, from Northbourne Road opposite 40 Bourne Street to opposite 259 Wachusett Street.
Boundary Line. Bonair Street, W.R., Public way, from 51	20	19	6	6	02132	Bourneside Street, Dor., Public way, from 114 Melville Avenue to 228 Park Street. 1 - 31. 2 - 40
Dwinell Street to 741 Veterans of Foreign Wars Parkway.	20	17	6	6	02132	43 Boutwell Street, Dor., Public way, from 213
*Bond Drive, S.B., Private way, from Courthouse Way to Marina Park Drive.	6	1	2	5	02210	Neponset Avenue to 142 Train Street. <b>Bow Street,</b> H.P., Public way, from opposite
Bond Street, B.P., Public way, from near 1 Hanson Street to 2A Milford Street.	3	7	2	1	02118	<ul><li>232 Dana Avenue to Garfield Avenue.</li><li>Bowditch Road, W.R., Public way, from 3</li></ul>
*Bonell Terrace, Rox., Private way, from 2499 Washington Street to northwesterly.	9	5	7	10	02119	Moss Hill Road to approximately 824 fee northwesterly.
Border Street, E.B., Public way, from 5 Condor Street to 60 Sumner Street. 60 - 178, 61 - 177	1	4	1	9	02128	<b>Bowdoin Avenue,</b> Dor., Public way, from the junction of 2 Bowdoin Street and 352 Washington Street to 25 Eldon Street.
180 - 270, 219 - 265 273 - 399, 274 - 400 401 - 447, 402 - 448	1 1 1	6 7 8	1 1 1	9 9 9	02128 02128 02128	<b>Bowdoin Park</b> , Dor., Public way, from 240 Bowdoin Street to approximately 212 fee
<b>Boston Street,</b> Dor., S.B., Public way, from 716 Columbia Road at Edward Everett Square to opposite 598 Dorchester Avenue at Andrew Square.						northwesterly. <b>Bowdoin Street,</b> B.P., Public way, from 23 Beacon Street to 106 Cambridge Street. 1 - 49, 86 - 88
1 - 45 2 - 174, 79 - 215 176 - 274, 221 - 273	7 7 7	6 8 9	2 2 2	5 3 3	02127 02125 02125	2 - 72 100 - 156 State House.
1/0 - 2/4, 221 - 2/3						

Wd Prec Dist PWD Zip

21 2 8 4 02215

1 5

9

4 1 1

4

1 1 02108

4

 $\begin{array}{ccc} 6 & 2 \\ 6 & 2 \end{array}$ 

2

8

4 7

16 7 3 7

18 17 5

9 4

3 6

22

2

3 6

22 10 9

21 9

19 12 6

19 7 19 12

16 1 3 7

17 3

19 2 6 2

14 4 4 3

15 2

6 1 1

6 6 3

4 3

 $\begin{array}{ccc}
 1 & 1 \\
 1 & 1 \\
 8 & 1
 \end{array}$ 

4

02210

02135

02129

02135

02134

02130 02130

02130

02124

02124

02122

02136

02130

02121

02122

02114 02114 02108

02133

Street	Wd	Prec	Dist	PW	D Zip	Street	Wd	Prec	Dist	PWD	Zip
Bowdoin Street, Dor., Public way, from 151 Hancock Street to 352 Washington Street. 1 - 11 2 - 124 13 - 91 93 - 121 123 -153 130 - 244, 157 - 245 247 - 281 248 - 316, 283 - 329 320 - 434, 331 - 431	17 14 15 15 15 15 15 15 15	1 5 5 5 2 7 3 4	4 4 4 4 3 3 3	3 3 3 3 3 3 3 3 3 3 3	02124 02124 02122 02122 02124 02122 02122 02122 02122 02122	<ul> <li>Boylston Street, B.P., Rox., Public way, from 200 Brookline Avenue near Park Drive to oppsoite 636 Washington Street.</li> <li>Note; from Dalton Street to the southwesterly line of Massachusetts Avenue, is under the care, control and custody of the M.D.O.T.</li> <li>Note; from Hemenway Street and Ipswich Street to Ipswich Street and Park Drive, is under the care, control and custody of the D.C.R.</li> <li>Note; from a point approximately 240 feet</li> </ul>					
<b>Bowen Street,</b> S.B., Public way, from 183 D Street to 157 Dorchester Street. 141 - 192, 148 - 196 199 - 243, 201 - 242 252 - 298, 257 - 293	6 6 7	2 3 4	2 2 2	5 5 5	02127 02127 02127	northeast of Brookline Avenue to Brookline Avenue, is under the care, control and custody of the D.C.R. Boston Common and Public Garden. 1 - 63, 2 - 64	535	3 8 1	8 2 2	1 1 1	02116 02116 02116
<b>Bower Street,</b> Rox., Public way, from 150 Walnut Avenue to 158 Walnut Avenue.	12	5	7	3	02119	72 - 426 351 - 535 452 - 980	5 5 4	1 6 2	2 8 2	1 1 1	02116 02116 02116
<ul><li>Bowker Street, B.P., Public way, from 25 Hawkins Street to opposite 24 New Chardon Street.</li><li>Bowman Street, Dor., Public way, from 12</li></ul>	3	6	1	1	02114	537 - 691 693 - 889 891 - 999 998 - 1130	5 5 5 4	7 8 9 6 10	8 8 8 8	1 1 1 1	02116 02116 02115 02115 02115
Blackwell Street to 35 Chickatawbut Street.	16	10	3	7	02122	1005 - 1113 1115 - 1361 1134 - 1154	5 5 4	2 7	8 8	1 1	02115 02215 02215
<b>Boxford Terrace,</b> W.R., Public way, from 235 Park Street to approximately 230 feet southwesterly.	20	11	6	6	02132	1240 - 1352 1365 - 1399 1385 - 1400	5 21 21	2 1 1	8 8 8	1 1 1	02215 02215 02215
<b>Boyd Street,</b> Dor., Public way, from 106 Dakota Street to 101 Westville Street.	15	5	4	3	02124	<b>Boylston Street,</b> W.R., Public way, from 456 Centre Street to 3161 Washington					
<b>Boyden Street,</b> Dor., Public way, from 68 Callender Street to 71 Woodrow Avenue.	14	10	4	7	02124	Street. 1 - 27 2 - 56A	19 19	3 1	6 6	2 2	02130 02130
<b>Boyle Street,</b> Chsn., Public way, from 29 Cordis Street to 52 Pleasant Street.	2	3	1	1	02129	31 - 107, 58 - 106 119 - 219 120 - 220	19 11 11	4 6 4	6 6 6	2 2 2	02130 02130 02130
Boyle Way, S.B. Note; see Mary Boyle Way.						<b>Boynton Street,</b> W.R., Public way, from 103 McBride Street to 136 South Street.	11	10	6	2	02130
<b>*Boylston Place,</b> B.P., Private way, from 124 Boylston Street to southeasterly.	5	1	2	1	02116	Brackett Street, Bri., Public way, from opposite 357 Faneuil Street to 583					
<b>Boylston Place,</b> W.R., Public way, from 156 Boylston Street to approximately 254 feet northeasterly.	11	4	6	2	02130	Washington Street. Bradbury Street, Bri., Public way, from 81	22	7	9	4	02135
<b>*Boylston Square,</b> B.P., Private way, from 32 Boylston Street to opposite 660	11	4	0	2	02150	Franklin Street to 52 Mansfield Street. Odd Even	22 22	2 1	9 8	4 4	02134 02134
Washington Street.	3	8	2	1	02116	<b>Braddock Park</b> , B.P., Public way, from 437 Columbus Avenue to approximately 455 feet northwesterly at the M.B.T.A. Railroad.	4	3	2	1	02116
						<b>Bradeen Street,</b> W.R., Public way, from 4050 Washington Street to approximately 960 feet southeasterly.	19	11	5	2	02131
						<b>Bradeen Street Footway,</b> W.R., Public way, from 60 Bradeen Street to Brookway Terrace.	19	11	5	2	02131
						Bradfield Avenue, W.R., Public way, from 1540 Centre Street to 963 South Street.	20	7	6	2	02131
						<b>*Bradford Circle,</b> W.R., Private way, from between 979 and 987 South Street to approximately 175 feet northerly.	20	7	6	2	02131
						<b>Bradford Road,</b> Dor., Private way, from 150 River Street to the rear of 168 River Street.	18	1	4	7	02126

- **Bradford Street**, B.P., Public way, from 254 Shawmut Avenue to opposite 50 Waltham Street.
- **Bradlee Court,** H.P., Public way, from 81 Bradlee Street to approximately 240 feet northeasterly.
- **Bradlee Lane,** H.P., Public way, from 61 Bradlee Street to approximately 235 feet northeasterly.
- **Bradlee Park**, H.P., Public way, from 49 Bradlee Street to approximately 235 feet northeasterly.
- **Bradlee Street,** Dor., Public way, from 39 School Street to between 389 and 407 Washington Street at Algonquin Square.
- **Bradlee Street,** H.P., Public way, from Meacham Street at 138 Bradlee Street near American Legion Highway to 54 Safford Street.
- **Bradshaw Street,** Dor., Public way, from 56 Esmond Street to opposite 128 Glenway Street. 1 - 27
- 2 24 28 - 70, 29 - 65 **Bradston Street,** Rox., from opposite 99 Atkinson Street to the junction of 850 Massachusetts Avenue and 70 Southampton Street. **Note:** this street, is under the care, control
- and custody of the M.D.O.T.
- **\*Bradstreet Avenue,** W.R., Private way, from 65 Mt. Hope Street to southwesterly.
- **Bradwood Street,** W.R., Public way, from 316 Belgrade Avenue to opposite 64 Colberg Avenue.
- **Braeburn Road,** H.P., Public way, from 75 Myopia Road to approximately 140 feet southwest of Chestnut Street.
- Braemore Road, Bri., Public way, from 14 Chiswick Road to opposite 1867 Commonwealth Avenue. Odd Even
- **Braewood Street,** H.P., Public way, from 58 Austin Street to 38 Braeburn Road.
- **Bragdon Street,** Rox., Public way, from 114 Amory Street to 3003 Washington Street.
- **Brahms Street,** W.R., from 4597 Washington Street to northwest of 41 Nikisch Avenue.
- Public way, from 4597 Washington Street to 41 Nikisch Avenue.
- \*Private way, from 41 Nikisch Avenue to northwesterly.
- **Brainard Street,** H.P., Public way, from opposite 61 Cleveland Street to 253 Reservation Road.
- **Brainerd Road,** Bri., Public way, from 227 Harvard Avenue to 244 Kelton Street. 1 - 75, 2 - 12 42 - 132, 83 - 123

Wd	Prec	Dist	PW	D Zip	
3	7	2	1	02118	
18	8	5	8	02136	
18	8	5	8	02136	
18	8	5	8	02136	
17	1	4	3	02124	
18	8	5	8	02136	
14 14 14	6 2 7	4 4 4	3 3 3	02121 02121 02121	
8	2	2	3	02118	
18	7	5	2	02131	
20	8	5	6	02131	
18	12	5	8	02136	
21 21	16 15	9 9	4 4	02146 02146	
18	12	5	8	02136	
11	4	6	10	02119	
20	9	5	6	02131	
18	12	5	8	02136	
21 21	5 8	9 9	8 8	02134 02134	

Street	Wd	Prec I	Dist	PWD	Zip
Braintree Street, Bri., Public way, from 95 Everett Street to 20 Franklin Street.	22	2	9	4	02134
<b>Branch Street,</b> B.P., Public way, from 17 Charles Street to 2 Spruce Street.	5	3	8	1	02108
<b>Branchfield Street,</b> Dor., Public way, from Butler Street at the M.B.T.A. Railroad to 24 Medway Street.	17	13	3	7	02124
*Brandywyne Drive, E.B., Private way, from 864 Saratoga Street to 910 Saratoga Street.	1	13	1	9	02128
<ul> <li>Brannon-Harris Way, B.P., Private way, from 589 Shawmut Avenue to northwesterly.</li> <li>Note; this way, is under the care, control</li> </ul>					
and custody of the B.H.A.	9	3	7	1	02118
Branton Street, Dor., Public way, from 586 Gallivan Boulevard to 134 Minot Street.	16	9	3	7	02122
Brattle Way, B.P., Public way, from 65 Cambridge Street to 40 Hawkins Street. Note; this way, is a public footway.	3	6	1	1	02114
<b>Braves Field Way</b> , B.P., Private way, from Babcock Street at the rear of 1001 Commonwealth Avenue to 8 Harry Agganis Way.	21	2	8	4	02215
<b>Bray Street,</b> Rox., Public way, from 1900 Columbus Avenue to 3025 Washington Street.	11	4	6	10	02119
<b>Brayton Road,</b> Bri., Public way, from 119 Kenrick Street to the Boston and Newton Boundary Line.	22	4	9	4	02135
<b>Brayton Terrace,</b> Bri., Private way, from 118 Brayton Road to southeasterly.	22	4	9	4	02135
<b>Breck Avenue,</b> Bri., Public way, from opposite 60 Brayton Road to 610 Washington Street.					
1 - 151, 32 - 154 2 - 26	22 22	4 7	9 9	4 4	02135 02135
<b>Breed Square,</b> E.B., at the junction of Bennington Street, Breed Street and Saratoga Street.	1	12/13	1	9	02128
Breed Street, E.B., Public way, from 1010 Bennington Street to 176 Gladstone Street.	1	13	1	9	02128
<b>Bremen Street,</b> E.B., Public way, from Curtis Street to between 230 and 239 Sumner Street.					
1 - 161. 2 - 86 100 - 162	1 1	3 4	1 1	9 9	02128 02128
165 - 311, 172 - 312 319 - 545, 320 - 550	1 1	5 10	1 1	9 9	02128 02128
551 - 659, 552 - 664	1	10	1	9	02128
<b>Bremen Terrace,</b> W.R., Public way, from 50 Orchardhill Road to approximately 180 feet northeasterly.	11	8	6	2	02130
Brent Street, Dor., Public way, from opposite 28 Melbourne Street to 660 Washington Street. 1 - 49, 2 - 46	17	6	4	7	02124
64 - 82, 65 - 101	16	3	3	7	02124
<b>Brenton Street,</b> Dor., Public way, from 172 Glenway Street to opposite 124 Greenwood Street.	14	3	4	3	02121


Street	Wd	Prec	Dist	PW	D Zip	Street	Wd	Prec	Dist	PWD	Zip
<b>Brentwood Street,</b> Bri., Public way, from 231 Everett Street to 116 Franklin Street.	22	2	9	4	02134	<b>*Broadlawn Park</b> , W.R., Private way, from a point approximately 620 feet south of the Besten and Newton Poundary Line to the					
<b>Brewer Street,</b> W.R., Public way, from 20 Burroughs Street to 21 Eliot Street.	19	8	6	2	02130	Boston and Newton Boundary Line to the Boston and Newton Boundary Line.	20	20	6	6	02167
<b>Brewster Street,</b> S.B., Public way, from 526 East Eighth Street to 501 East Seventh Street.	7	2	2	5	02127	<b>Broadway</b> , B.P., S.B., Public way, from 8 Piedmont Street to opposite 78 Charles Street South and after an interval, from Albany Street across the Fort Point Channel to Dorchester Avenue at West					
<b>Briarcliff Terrace,</b> Dor., Public way, from 9 Gladeside Avenue to opposite 7 Ridgeview Avenue.	18	4	4	7	02126	Broadway. 50 - 100	5	1	2	5	02116
Brier Road, W.R., Public way, from 200 La Grange Street to between 140 and 185 St.						Broadway, from Albany Street to Dorchester Avenue. Brock Street, Bri., Public way, from 94	6	1	2	5	02127
Theresa Avenue. Odd Even	20 20	5 10	6 6	6 6	02132 02132	Oakland Street to 487 Washington Street. Brockton Street, Dor., from 770 Cummins	22	10	9	4	02135
<b>*Briggs Place,</b> B.P., Private way, from 242 Shawmut Avenue to southeasterly.	3	7	2	1	02118	Highway to northeasterly. Public way, from 770 Cummins Highway to approximately 206 feet northeast of					
Brigham Circle, Rox. Note; see Francis G. Hanlon Square.						Messinger Street. Private way, from the end of the public way to northeasterly. 1 - 37, 6 - 38	19	21	5	7	02126
<b>Brigham Street,</b> E.B., Public way, from Ruth Street at the rear of 210 Marginal Street to 177 Webster Street.	1	1	1	9	02128	41 - 47, 42 - 52	18 18	21 3	5 5	7 7	02126
Brighton Avenue, Bri., Public way, from 460 Cambridge Street to 1103						<b>Bromfield Street,</b> B.P., Public way, from 102 Tremont Street to 369 Washington Street.	3	6	1	1	02108
Commonwealth Avenue. 1 - 59, 2 - 80 61 - 261	21 21	3 4	9 9	4 4	02134 02134	<b>Bromley Street,</b> Rox., Public way, from 31 Heath Street to 38 New Heath Street.	10	7	6	10	02130
84 - 188 190 - 264	21 21	5 6	9 9	4 4	02134 02134	<b>Bronx Road,</b> W.R., Public way, from opposite 51 Birchland Avenue to 2253 Centre Street.					
Brighton Square, Bri., at the junction of Academy Hill Road and Chestnut Hill Avenue.						1 - 29 2 - 48, 23 - 51	20 20	5 16	6 6	2 2	02132 02132
Note; also know as George A. Wilson Square. Brighton Street, Chsn., from 89 Cambridge	22	3/9	9	4	02135	<b>Brook Avenue,</b> Dor., Public way, from 493 Dudley Street to 571 Dudley Street. 1 - 61, 2 - 62	8 13	5	7	3	02119
Street to Maffa Way. Public way, from 89 Cambridge Street to Perkins Street and after an interval, from a						63 - 87 64 - 136, 89 - 135 <b>*Brook Street,</b> W.R., Private way, from 76	13	1 2	7 7	3 3	02125 02125
point approximately 310 feet southeast of Caldwell Street to Maffa Way. *Private way, from Perkins Street to						Mt. Hope Street to approximately 797 feet northeasterly.	18	7	5	2	02131
approximately 292 feet northerly. Brimmer Street, B.P., Public way, from 84	2	7	1	1	02129	<b>Brookdale Street,</b> W.R., Public way, from 193 Florence Street to opposite 156 Sycamore Street.	10	10	_		
Beacon Street to 112 Pinckney Street. Brinsley Street, Dor., Public way, from 151	5	5	8	1	02108	1 - 23 2 - 60, 29 - 59	19 19	13 10	5 5	2 2	02131 02131
Columbia Road to 142 Washington Street. Brinton Street, Rox., from 2856	14	4	4	3	02121	Brook Farm Road, W.R., Public way, from near 585 Baker Street to 330 Corey Street.	20	17	6	6	02132
Washington Street to approximately 165 feet southeast of Codman Park. Public way, from 2856 Washington Street to approximately 75 feet southeast of Codman						<b>Brookfield Street,</b> W.R., Public way, from 830 South Street to 49 South Fairview Street.	20	4	5	2	02131
Park. *Private way, from a point approximately 75 feet southeast of Codman Park to						<b>Brookford Street,</b> Dor., Rox., Public way, from 188 Blue Hill Avenue to 77 Howard Avenue.	13	1	7	3	02125
approximately 90 feet southeasterly. Broad Street, B.P., Public way, from the	11	3	7	3	02119	<b>Brookledge Street</b> , Rox., Public way, from near and opposite 118 Elm Hill Avenue to 268 Humboldt Avenue.	12	7	7	10	02121
John F. Fitzgerald Expressway Surface Road to 113 State Street. 1 - 77	3	6	1	1	02109	<b>Brookley Road,</b> W.R., Public way, from 297 Forest Hills Street to between and					
2 - 70 72 - 112, 79 - 149	3 3	6 6	1 1	1 1	02109 02110	opposite 3521 and 3553 Washington Street.	11	8	6	2	02130

Wd Prec Dist PWD Zip Brookline Avenue, B.P., Rox., Public way, from 645 Beacon Street and 540 Commonwealth Avenue at Kenmore Square to the Boston and Brookline Boundary Line. Note; from a point approximately 300 feet northeast of Park Drive to a point approximately 180 feet southwest of Riverway (this the portion of Brookline Avenue that goes across Park Drive), is under the care, control and custody of the D.C.R. 1 - 31 48 - 126 51 - 239, 140 - 240 241 - 503, 242 - 482 484 - 504 Brook Marshall Road, Rox., Public way, from Raynor Circle to Sojourner Truth Court. Brooks Street, Bri., Public way, from 307 Faneuil Street to near 460 North Beacon Street. Note; the portion of Brooks Street, from near 460 North Beacon Street to the Massachusetts Turnpike, is under the care, control and custody of the D.C.R. 1 - 71, 2 - 58 62 - 144, 87 - 147 Brooks Street, E.B., Public way, from 282 Bremen Street to between 97 and 121 Condor Street. 1 - 69.2 - 70 71 - 113, 74 - 112 116 - 200, 141 - 155 125 - 139 157 - 231, 202 - 246 Brooksdale Road, Bri., Public way, from 228 Parsons Street to 17 Ranelegh Road. 2.2. Brookside Avenue, W.R., from opposite 186 Boylston Street to southwesterly. Public way, from opposite 186 Boylston Street to 157 Green Street. \*Private way, from 157 Green Street to southwesterly. Brookstone Street, W.R., Private way, from 3968 Washington Street to southeasterly. Brookvale Street, Dor., Public way, from 2092 Dorchester Avenue to between 21 and 37 Hutchinson Street. Brookview Street, Dor., Public way, from 1059 Blue Hill Avenue to between 436 and 468 Harvard Street. Brookway Footpath, W.R., Public way, from Brookway Terrace to 335 Hyde Park Avenue.

Street	Wd	Prec D	ist	PWD	Zip
<b>Brookway Road,</b> W.R., from Brookway Terrace near 173 Brookway Road to 3904 Washington Street.					
Public way, from Brookway Terrace near 173 Brookway Road to a point approximately 95 feet southwest of Aldwin Road.					
*Private way, from 3904 Washington Street to approximately 95 feet southwest of Aldwin Road. 1 - 39, 61 - 173	19	11	5	2	02131
40 - 60	19		6	2	02131
<b>Brookway Terrace,</b> W.R., Public way, from Brookway Footpath to 173 Brookway Road.	19	11	5	2	02131
<b>Brown Avenue,</b> W.R., Public way, from near 229 Florence Street at Ridge Street to 292 Poplar Street.	19	10	5	2	02131
<b>*Brown Terrace,</b> W.R., Private way, from 11 Seaverns Avenue to southwesterly.	19	6	6	2	02130
Brown Way, Dor. Note; see Louis D. Brown Way.					
<b>Browning Avenue,</b> Dor., Public way, from between 37 and 45 Bernard Street to 116 Wales Street.					
Odd Even	14 14		4 4	3 3	02124 02124
<b>Brownson Terrace,</b> W.R., Public way, from 16 Allandale Street to approximately 500 feet southerly and northwesterly.	20	6	6	2	02130
<b>Bruce Street,</b> Dor., Public way, from 324 Ashmont Street to 61 Wrentham Street.	16	6	3	7	02124
<b>Brucewood Street,</b> W.R., Public way, from 10 Rickerhill Road to 530 Veterans of Wars Parkway.	20	10	6	6	02122
1 - 27 2 - 76, 31 - 75	20 20		6 6	6 6	02132 02132
<b>Brunswick Street</b> , Dor., Rox., Public way, from 244 Columbia Road to approximately 316 feet northwesterly and after an interval, from between 43 and 61 Normandy Street to approximately 270 feet northwest of 575 Warren Street. 1 - 67, 20 - 68 77 - 211, 78 - 210	12 14		7 4		02121 02121
<ul> <li>Brush Hill Terrace, H.P., from between 232 and 256 Dana Avenue to the Boston and Milton Boundary Line.</li> <li>Public way, from between 232 and 256 Dana Avenue to 128 Neponset Avenue.</li> <li>*Private way, from 128 Neponset Avenue to the Boston and Milton Boundary Line.</li> </ul>	18	17	5	8	02136
<b>*Brushwood Circle,</b> H.P., Private way, from 965 Metropolitan Avenue to approximately 305 feet southwesterly.	18	16	5	8	02136
Bryant Road, W.R., Public way, from 139 Stimson Street to approximately 270 feet northeasterly.	20	15	6	6	02132
J.		-	-		

Street	Wd	Prec	Dist	PWD	) Zip	Street	Wd	Prec	Dist	PWD	Zip
<b>Bryon Road,</b> Newton, W.R., Private way, from between 200 and 300 La Grange Street to between 200 and 300 La Grange Street, with a branch extending						<b>Burard Street,</b> W.R., Public way, from opposite 152 Dent Street to 580 La Grange Street.	20	12	6	6	02132
southwesterly. <b>Note;</b> the portion of Bryon Road, from between 200 and 300 La Grange Street to						<b>Burbank Street,</b> Rox., Public way, from Edgerly Road between Norway Street and Westland Avenue to 64 Hemenway Street.	4	E	7	10	02115
between 200 and 300 La Grange Street, is within the City of Newton and the portion of Bryon Road, from 62 Bryon Road						1 - 41 2 - 82 49 - 75	4 4 4	5 7 6	7 8 8	10 10 10	02115 02115 02115
extending southwesterly, is within the City of Boston.	20	20	6	6	02167	<b>Burgess Street,</b> Dor., Public way, from 630 Dudley Street to 37 Leyland Street.	8	5	7	3	02125
Buchanan Road, W.R., Public way, from 1369 Centre Street to 25 Morey Road.	20	6	6	6	02131	<b>Burgoyne Street,</b> Dor., Public way, from 365 Ashmont Street to 104 Beaumont Street.	16	8	3	7	02124
Buckingham Street, H.P., Public way, from 161 Neponset Valley Parkway to 104 Readville Street.	18	20	5	8	02136	<b>Burke Street,</b> Rox., Public way, from between 716 and 748 Columbus Avenue to 1011 Tremont Street.	9	4	7	10	02120
*Buckley Avenue, Rox., Private way, from 2 Johnson Avenue to northeasterly and southwesterly.	10	7	7	10	02130	Burke Street, S.B. Note; see Reverend Richard A. Burke	9	4	7	10	02120
Bucknam Street, Rox., Public way, from 90 Fisher Avenue to 11 Lawn Street. 1 - 17. 2 - 22	10	6	6	10	02120	Street. Burke's Court, E.B., Private way, from 84 Everett Street to northeasterly.	1	2	1	9	02128
19 - 23 *Buick Street, B.P., Private way, from 881	10	5	8		02120	Burley Street, W.R., Public way, from 76 Dale Street to 355 Metropolitan Avenue.	18	2	5	8	02128
Commonwealth Avenue to approximately 471 feet northeasterly.	21	3	9	1	02215	<b>Burlington Avenue,</b> B.P., Public way, from 121 Brookline Avenue to approximately					
<ul><li>Bulfinch Place, B.P., Public way, from 15 New Chardon Street to opposite 15 Sudbury Street.</li><li>Note; this street, is a public footway only.</li></ul>	3	6	1	1	02114	506 feet northwesterly. <b>Burmah Street,</b> Dor., Public way, from 95 Edgewater Drive to approximately 341 feet	21	1	8	1	02215
<b>Bullard Street,</b> Dor., Public way, from 52 Bowdoin Avenue to opposite 105 Bowdoin	-		_			northwesterly. <b>Burnett Street,</b> W.R., from 3553 Washington Street to 3585 Washington	18	4	4	8	02126
Street. *Bullock Street, S.B., Private way, from Butler Street to D Street.	14 6	4	4	-	02121 02210	Street. Public way, from 3553 Washington Street to 3585 Washington Street.					
*Bumstead Court, B.P., Private way, from opposite 2 Boylston Street to	Ū		-	U	00	*Private way, from 59 Burnett Street to southwesterly.	11	8	6	2	02130
northwesterly. *Bungalow Road, W.R., Private way, from	3	8	2	1	02116	<b>Burney Street,</b> Rox., Public way, from between 59 and 73 Delle Avenue to 1502 Tremont Street.	10	2	8	10	02120
opposite 25 Camp Road to near 85 Overlook Road. Bunker Street, H.P., Private way, from	20	15	6	6	02132	<b>Burnham Place,</b> S.B., Public way, from 476 East Third Street to approximately 153 feet northerly.	6	5	2	5	02127
Neponset Valley Parkway near 1724 River Street to southeast of Manila Avenue. Odd	18	19	5	8	02136	<b>Burnside Avenue,</b> W.R., Public way, from 27 Peak Hill Road to 234 Weld Street.	20	6	6	6	02127
Even Bunker Hill Court, Chsn., Public way,	18	20	5	8	02136	<b>Burr Street,</b> W.R., Public way, from 37 Boylston Street to opposite 55 Spring Park Avenue.	19	4	6	6	02130
from between 314 and 322 Bunker Hill Street to approximately 163 feet southwesterly.	2	5	1	1	02129	*Burrage Street, W.R., Private way, from 572 Centre Street to northeasterly.	19	4 5	6 6	2	02130
<b>Bunker Hill Street,</b> Chsn., Public way, from Lowney Way to opposite 525 Main Street at Medford Street.						<b>Burrell Street,</b> Dor., Public way, from 524 Dudley Street to between 202 and 273 Norfolk Avenue.					
1 - 105, 2 - 112 113 - 219, 118 - 210 212 - 330, 223 - 325	2 2 2	2 4 5	1 1 1	1	02129 02129 02129	1 - 35 2 - 106, 39 - 105	8 8	5 6	7 7	3 3	02119 02119
327 - 452, 370 - 460 332 - 366	2 2 2	5 7 6	1 1 1	1	02129 02129 02129	<b>*Burrill Place,</b> S.B., Private way, from 165 I Steet to westerly.	7	2	2	5	02127
<b>Bunker Hill Industrial Park</b> , Chsn., Public way, from 420 Rutherford Avenue to approximately 1,825 feet southwesterly						Burroughs Street, W.R., Public way, from 697 Centre Street to 100 Pond Street. Odd	19	5	6	2	02130
and northwesterly.	2	2	1	1	02129	Even	19	8	6	2	02130

Street	Wd	Prec	Dist	PW	D Zip	Street	Wd	Prec	Dist	PWD	Zip
<b>Burrwood Road,</b> W.R., Public way, from 11 Gretter Road to 18 Morey Road.	20	6	6	6	02131	<b>*Butland Court,</b> S.B., Private way, from 141 O Street to westerly.	6	8	2	5	02127
Burt Street, Dor., Public way, from 101 Ashmont Street to 800 Washington Street. Odd	17	9	3	7	02124	<b>*Butler Row</b> , B.P., Private way, from Butler Square to 100 State Street.	3	6	1	1	02109
Even	17	11	4	7	02124	<b>Butler Square,</b> B.P., Public way, from Butler Row to 55 Chatham Street.	3	6	1	1	02109
<b>*Burton Avenue,</b> Rox., Private way, from 27 Copeland Street to southeasterly.	12	4	7	10	02119	<b>Butler Street,</b> Dor., Public way, from opposite 98 Richmond Street to the Butler					
<b>Burton Street,</b> Bri., from 725 Washington Street to northeasterly. Public way, from 725 Washington Street to						Street Walkway and from the Butler Street Walkway to 46 Ventura Street.	17	13	3	7	02124
approximately 225 feet northeast of Bellamy Street. Private way, from the end of the public way						<b>*Butler Street,</b> S.B., Private way, from Cypher Street between D Street and E Street to Fargo Street between D Street and					
to northeasterly.	22	13	9	4	02135	E Street.	6	1	2	5	02210
<b>Burwell Road,</b> W.R., Public way, from 108 Church Street to 115 Theodore Parker Road.	20	19	6	6	02132	<b>Butler Street Walkway</b> , Dor., Public way, from 68 Butler Street across the M.B.T.A. Railroad to Branchfield Street.	17	13	3	7	02124
Bushnell Street, Dor., Public way, from	20	19	0	0	02132	*Buttonwood Court, Dor., Private way,					
1894 Dorchester Avenue to 25 Weyanoke Street.						from 45 Buttonwood Street to northeasterly.	13	7	3	3	02125
1 - 83, 2 - 82 84 - 100, 85 - 99	16 16	8 11	3 3	7 7	02124 02124	<b>Buttonwood Street,</b> Dor., Public way, from 10 Crescent Avenue to 19 Locust Street.					
<b>Business Street,</b> H.P., Public way, from 1318 River Street opposite Gordon Avenue						1 - 51, 7 - 50 72 - 162, 87 - 161	13 7	7 8	3 2	3 3	02125 02125
to 1502 River Street opposite Hillis Road. 1 - 35, 2 - 40	18	18	5	8	02136	<b>Bynner Street,</b> Rox., W.R., Public way, from 20 Creighton Street to 218					
39 - 133, 44 - 136	18	19	5	8	02136	Jamaicaway. 1 - 25, 91 - 121	10	8	8	10	02130
*Business Terrace, H.P., Private way, from 68 Business Street to southeasterly.	18	19	5	8	02136	2 - 124, 29 - 75	10	9	6	10	02130
<b>Bussey Street,</b> W.R., Public way, from between 380 and 563 South Street to Walter Street between 1200 Centre Street						<b>Byrd Avenue,</b> W.R., Public way, from 79 Neponset Avenue to opposite 22 Starbird Avenue.	18	7	5	2	02131
and 2 Weld Street. <b>Note;</b> this street, passes through the Arnold	19	2	6	2	02121	<b>*Byron Street,</b> B.P., Private way, from 70 Brimmer Street to 16 River Street.	5	5	8	1	02108
Arboretum. Buswell Street, B.P., Public way, from 64	19	2	6	2	02131	Byron Street, E.B., Public way, from 138					
Mountfort Street, b.1., 1 uone way, non 64 Mountfort Street at 15 Arundel Street to 74 St. Mary's Street (in the Town of Brookline).						Coleridge Street to near 121 William F. McClellan Highway. 41 - 114, 45 - 205	1	11	1	9	02128
1 - 17, 2 - 24 21 - 55, 32 - 52	21 21	2 1	8 8	1 1	02215 02215	140 - 210	1	12	1	9	02128
	21		5	•	02210	1					



Street	Wd	Prec	Dist	PW	D Zip	Street	Wd	Prec	Dist	PWD	Zip
<b>C Street,</b> S.B., Public way, from 54 Old Colony Avenue to 51 West Seventh Street and after an interval, from 230 West Broadway to New Cypher Street. 1 - 325 2 - 330	6 6	2 1	2 2	5 5	02127 02127	Cambridge Street, B.P., Public way, from Somerset Street and Sudbury Street to 100 West Cedar Street at Charles Circle. 1 - 135, 155 - 191, 218 141 - 151, 199 - 363 222 - 342	3 3 5	6 5 4	1 8 8	1 1 1	02114 02114 02114
<b>Cabot Street,</b> Rox., Public way, from 1004 Tremont Street near 110 Hammond Street to approximately 163 feet southwesterly and after an interval, from opposite 83 Ruggles Street to Whittier Street. 1 - 195, 84 - 154 2 - 76 156 - 266, 197 - 291	9 9 9	4 3 5	7 7 7	10 10 10	02120 02120 02120	350 - 362 <b>Cambridge Street,</b> Bri., Public way, from the Boston and Cambridge Boundary Line to 288 Washington Street. <b>Note;</b> the portion of Cambridge Street, from Lincoln Street to Soldiers Field Road, is under the care, control and custody of the M.D.O.T.	5	5	1	1	02114
Caddy Road, Dor., Public way, from 17 Monson Street to between 46 and 58 Sanford Street.	17	14	3	7	02126	1 - 295, 2 - 330 303 - 491 334 - 450 460 - 616, 501 - 667	22 22 21 21	1 2 4 6	9 9 9 9	4 4 4 4	02134 02134 02134 02134
*Cahners Place, B.P., Private way, from 219 Columbus Avenue to opposite 35 Stanhope Street.	4	2	2	1	02116	624 - 630 632 - 780 697 - 717 731 - 779	21 21 22 22	9 9 6 3	9 9 9 9	4 4 4 4	02134 02135 02135 02135
Calder Street, W.R., Public way, from 24 American Legion Highway to 829 Blue Hill Avenue.	14	9	4	7	02124	<b>Cambridge Street</b> , Chsn., Public way, from Maffa Way at Sullivan Square near 572 Rutherford Avenue to the Boston and Somerville Boundary Line.	2	7	1	1	02129
<ul> <li>Caldwell Street, Chsn., Public way, from Maffa Way to 71 Perkins Street.</li> <li>Caledonian Avenue, W.R., from 1440 Veterans of Foreign Wars Parkway to</li> </ul>	2	7	1	1	02129	*Cambridge Street Avenue, B.P., Private way from 309 Cambridge Street to Charles Street at Charles Circle.	3	5	8	1	02129
southeast of 3 Laurie Avenue. Public way, from 1440 Veterans of Foreign Wars Parkway to 3 Laurie Avenue. *Private way, from 3 Laurie Avenue to	20	16	ć	ć	00100	*Cambridge Terrace, Bri., Private way, from 542 Cambridge Street to 12 Imrie Road.	21	6	9	4	02134
southeasterly. Call Street, W.R., Public way, from 142 Carolina Avenue opposite Williams Street to near 116 McBride Street.	20 11	16 9	6	6 2	02132 02130	<b>Camden Street,</b> B.P., Public way, from 561 Shawmut Avenue to approximately 398 feet northwest of 627 Columbus Avenue at the M.B.T.A. Railroad. 1 - 239, 2 - 138	9	3	7	1	02118
<b>Callahan Tunnel</b> , B.P., E.B., from Cross Street to Porter Street. <b>Note:</b> this tunnel, is under the care, control and custody of the M.D.O.T.						<ul> <li>140 - 240</li> <li>*Camelia Road, H.P., Private way, from 25 Birchcroft Road to Trelawney Street between Blake Street and Laurel Avenue.</li> </ul>	9	4	7	1	02118
<b>Callender Street,</b> Dor., Public way, from 1000 Blue Hill Avenue to Tucker Street. 1 - 207, 2 - 176	14	10	4	7	02124	Camelot Court, Bri., Public way, from 79 Gordon Street to 110 Warren Street.	18 21	6 9	5 9	8	02126 02135
178 - 250, 211 - 263 <b>Caltha Road,</b> Bri., Public way, from opposite 25 Undine Road to approximately	14	12	4	7	02124	<b>Cameron Street,</b> Dor., Public way, from 141 Hancock Street to approximately 165 feet southwest of Tovar Street.	15	4	3	3	02125
<ul><li>350 feet southerly.</li><li>Calumet Street, Rox., Public way, from 260 Parker Hill Avenue to 724 Huntington</li></ul>	22	8	9	4	02135	*Camp Road, W.R., Private way, from near and opposite 221 Cottage Road to near 25 Spring Road at the rear and opposite 71 Stimson Street.	20	15	6	6	02132
Avenue opposite 1643 Tremont Street. 1 - 131, 2 - 136 133 - 213, 140 - 234	10 10	3 5	8 8	10 10	02120 02120	*Canaan Street, Dor., Private way, from 102 Livermore Street to southeast of 182 Savannah Street.	18	21	5	7	02126
*Calvin Place, S.B., Private way, from 44 Stillings Street to 47 Thomson Street.	6	1	2	5	02210	Canal Street, B.P., Public way, from 125 Causeway Street to New Chardon Street.	3	6	1	1	02114
<b>Calvin Road,</b> W.R., Public way, from 84 Louder's Lane to 93 Westchester Road.	19	2	6	2	02130	*Candor Place, W.R., Private way, from 305 Chestnut Avenue to northwesterly.	19	6	6	2	02130
<b>Cambria Street,</b> Rox., Public way, from 1044 Boylston Street at 134 Massachusetts Avenue to beneath the Dalton Street Bridge.	4	6	8	1	02115	<b>Canterbury Lane,</b> W.R., Public way, from Canterbury Street to Morton Street.	18	7	5	2	0213

Wd Prec Dist PWD Zip

Street

Canterbury Street, W.R., Public way, from American Legion Highway between Austin Street and Morton Street to 1 Grew Avenue opposite 363 Poplar Street. Franklin Park side only, from American Legion Highway to Morton Street.	12	7	7	2	02131	*Carmody Court, S.B., Private way, from Columbia Road between Mercer Street and Old Harbor Street to East Eighth Street between Mercer Street and Old Harbor Street opposite Gates Street. Note; this court, passes through a Housing Development.					-
300 - 478 301 - 625 570 - 924, 631 - 925	14 19 18	7 8 7 7	7 4 7 5	2 2 2	02131 02131 02131	Ôdd Even	7 7	6 7	2 2	5 5	02127 02127
930 - 1004, 937 - 1001 1008 - 1100 1011 - 1099	18 18 18	8 9 10	5 5 5	2 2 2	02131 02131 02131	*Carney Court, Chsn., Private way, from Medford Street between Monument Street and Polk Street to O'Reilly Way between Monument Street and Polk Street.					
<b>Capen Place,</b> Dor., Public way, from 31 Capen Street to approximately 185 feet southwesterly.	17	10	4	7	02124	Note; this court, passes through a Housing Development. Carol Avenue, Bri., Public way, from	2	4	1	1	02129
<b>Capen Street,</b> Dor., Public way, from opposite 253 Norfolk Street to 12 Wilmington Avenue.				_		Allston Street between Melvin Avenue and Summit Avenue to 1526 Commonwealth Avenue.	21	10	9	4	02146
1 - 121, 60 - 118 2 - 50 120 - 158, 123 - 157	17 17 17	10 7 12	4 4 3	7 7 7	02124 02124 02124	<b>Carol Circle,</b> W.R., Public way, from 4959 Washington Street to approximately 460 feet northwesterly.	20	10	6	6	02132
Capital Street, W.R., from 488 Baker Street to between 952 and 1100 Veterans of Foreign Wars Parkway. Public way, from 488 Baker Street to approximately 342 feet southwesterly.						<b>Carolina Avenue,</b> W.R., Public way, from Call Street at Everett Street and Williams Street to 62 South Street. 1 - 137	11	9	6	2 2	02130
*Private way, from the end of the public way to between 952 and 1100 Veterans of Foreign Wars Parkway.	20	17	6	6	02132	2 - 142 *Carolina Place, W.R., Private way, from 111 Carolina Avenue to southeasterly.	19 11	6 9	6 6	2	02130 02130
Capstan Way, S.B., Private way, from Fid Kennedy Avenue to South Jetty. Note; this way, is not for public use.	6	1	1	5	02210	*Carolina Square, W.R., Private way, from 7 Carolina Avenue to southeasterly.	11	9	6	2	02130
<b>Cardington Street,</b> Rox., Public way, from 5 Cobden Street to approximately 218 feet northeasterly at Fenner Street.	11	3	7	3	02119	<b>Carpenter Street,</b> S.B., Public way, from 10 General William H. Devine Way to 15 Preble Street.	7	6	2	5	02127
<b>Carlford Road,</b> W.R., Public way, from 311 Hyde Park Avenue to approximately 210 feet northwesterly at the M.B.T.A. Railroad.	19	12	6	2	02130	<b>Carroll Street,</b> W.R., Public way, from 293 Vermont Street to 886 Veterans of Foreign Wars Parkway.	20	17	6	6	02132
Carlisle Street, Rox., Public way, from 504 Warren Street to approximately 406 feet	19		6 7			<b>Carrolton Road,</b> W.R., Public way, from 30 Schiller Road to the Boston and Dedham Boundary Line.	20	15	6	6	02132
northeasterly. Carlos Street, Dor., Public way, from 156 Callender Street to opposite 146 Woodrow		6 10		10 7	02121	<b>Carruth Street,</b> Dor., Public way, from 235 Ashmont Street to 410 Gallivan Boulevard. 1 - 41, 2 - 40 43 - 81, 46 - 84	16 16	8 11	3	7 7	02124 02124
Avenue. Carlotta Street, Dor., Public way, from 355 Centre Street to approximately 221 feet southeasterly.	14	5	4	7	02124 02122	<b>Carson Street,</b> Dor., Public way, from 44 Crescent Avenue to Sydney Street between Crescent Avenue and Moseley Street.	13	7	3	3	02125
<b>Carlson Circle,</b> W.R., Public way, from opposite 174 Church Street to opposite 350 Weld Street.	20	19	6	6	02132	<b>Carter Street,</b> Chsn., Public way, from 108 Cambridge Street to opposite 40 Roland Street.	2	7	1	1	02129
<b>Carlson Road,</b> H.P., Public way, from the Boston and Milton Boundary Line to approximately 75 feet southwesterly.	18	16	5	8	02136	<b>Carver Street,</b> B.P., Public way, from 162 Boylston Street to approximately 100 feet southerly.	5	1	2	1	02116
<b>Carmel Street,</b> Rox., Public way, from near 73 Delle Avenue to 1528 Tremont Street.	10	2	8	10	02120	*Cary Place, Chsn., Private way, from 127 High Street to northeasterly and southeasterly.	2	6	1	1	02129
Carmela Lane, Dor., Public way, from 54 Bailey Street to 14 Burt Street.	17	11	4	7	02124	<b>Cary Street,</b> W.R., Private way, from Forest Hills Avenue to 16 Yale Terrace.	11	8	6	2	02129
<b>Carmen Street,</b> Dor., Public way, from 48 Norwell Street to 25 Vassar Street.	14	2	4	3	02121	<b>Caryll Street,</b> Dor., Public way, from opposite 53 Maryknoll Street to 1087 Morton Street.	17	14	3	7	02126

Street	Wd	Prec	Dist	PW	D Zip	Street	Wd	Prec	Dist	PWD	Zip
Casey Highway, W.R. Note; see Monsignor William J. Casey Highway.						<b>Causeway Street,</b> B.P., Public way, from 164 Prince Street to 150 Staniford Street at Lomasney Way. 1 - 141	3	6	1	1	02114
<b>Caspar Street,</b> W.R., Public way, from 30 Addington Road to 790 Veterans of Foreign Wars Parkway.	20	17	6	6	02132	2 - 250 147 - 293 294 - 298	3 3 3	5 4 2	8 1 1	1 1 1	02114 02114 02114 02114
<b>Caspian Way</b> , Dor., Public way, from 176 Savin Hill Avenue to approximately 56 feet northeast of 20 Rockmere Street at Savin Hill Park.	12	10	3	3	02125	<b>Cawfield Street,</b> Dor., Public way, from opposite 10 Eastman Street to opposite 23 Elder Street.	7	10	7	3	02125
Cass Street, W.R., from 2205 Centre Street to 92 Spring Street. Public way, from 2205 Centre Street to 20	13	10	5	5	02125	<b>Cazenove Street,</b> B.P., Public way, from 77 Chandler Street to approximately 275 feet northwesterly at the M.B.T.A. Railroad.	5	1	2	1	02116
<ul> <li>Powell Street.</li> <li>*Private way, from opposite 20 Powell Street to 92 Spring Street.</li> </ul>						<b>Cedar Avenue,</b> Dor., Private way, from 126 Bowdoin Avenue at 303 Geneva Avenue to 120 Olney Street.	14	4	4	3	02124
1 - 93 2 - 110, 95 - 111 <b>Cassnet Street,</b> Dor., Public way, from 52	20 20	16 5	6 6	6 6	02132 02132	*Cedar Park, Rox., Private way, from 114 Cedar Street to 40 Highland Park Street. Note; there is a branch to Cedar Park, from					
<ul><li>Dickens Street to approximately 160 feet northerly.</li><li>Castle Court, B.P., Public way, from East</li></ul>	15	8	3	3	02122	3 Cedar Park to northwesterly. Cedar Place, Dor., Public way, from 61 Bird Street and 69 Monadnock Street to the	11	1	7	10	02119
Berkeley Street between Shawmut Avenue and Tremont Street to Emerald Court. *Castle Court, E.B., Private way, from 166	5	1	7	1	02118	M.B.T.A. Railroad. Odd Even	13 15	5 1	7 7	3 3	02125 02125
Everett Street to southeasterly.	1	1	1	9	02128	*Cedar Road, W.R., Private way, from 51 Chestnut Road to opposite 119 Dana Road.	20	15	6	6	02132
<b>Castlegate Road,</b> Dor., Public way, from 490 Blue Hill Avenue to opposite 190 Normandy Street at 53 Washington Street.	14	3	4	3	02121	<b>Cedar Square,</b> Rox., Private way, from between and opposite 7 and 21 Juniper Street to opposite 45 Thornton Street.	9	5	7	10	02119
Castle Rock Street, Dor., Public way, from 10 Caspian Way to 9 Grampian Way.	13	10	3	3	02125	Cedar Street, Chsn., Public way, from 6 Bartlett Street to 27 High Street.	2	3	1	1	02129
<b>Castleton Street,</b> W.R., Public way, from 234 Jamaicaway to 351 South Huntington Avenue.	10	9	6	2	02130	<b>Cedar Street,</b> Dor., Public way, from opposite 197 Manchester Street to 101 River Street.	17	14	3	7	02126
<b>Cataumet Street,</b> W.R., from 215 Pond Street at 5 Arborway to approximately 460 feet northeasterly.						Cedar Street, Rox., Public way, from 100 Terrace Street to 2665 Washington Street. 1 - 69, 2 - 26	9	5	7	10	02119
Public way, from 215 Pond Street at 5 Arborway to approximately 270 feet northeasterly.						28 - 102, 71 - 95 99 - 177, 104 - 178	11 11	2 1	7 7	10 10	02119 02119
*Private way, from the end of the public way to approximately 190 feet northeasterly.	19	2	6	2	02130	*Cedarcrest Circle, W.R., Private way, from opposite 22 Cedarcrest Road to approximately 540 feet southwesterly.	20	3	6	6	02132
Catawba Street, Rox., Public way, from Charlame Street to 10 Laurel Street.	12	5	7	3	02119	*Cedarcrest Lane, W.R., Private way, from 41 Cedarcrest Road to West Boundary Road.	20	3	6	6	02132
<ul> <li>*Catbird Court, W.R., Private way, from West Main Street to West Main Street.</li> <li>*Catenaccia Way, W.R., Private way, from</li> </ul>	14	9	4	7	02124	*Cedarcrest Road, W.R., Private way, from West Boundary Road to 82 Woodley		-	Ū		
opposite and near 113 Morton Street to northwesterly.	11	8	6	2	02130	Avenue. *Cedarcrest Terrace, W.R., Private way,	20	3	6	6	02132
Cathedral Square, B.P., at the junction of Union Park Street and Washington Street.	3/8	1/7	2	1	02118	from 70 Cedarcrest Road to approximately 240 feet southwesterly.	20	3	6	6	02132
<b>Catherine Street,</b> W.R., Public way, from 133 Bourne Street to opposite 70 Florian Street.	19	12	6	2	02131	<b>Cedar Grove Street</b> , Dor., Public way, from 1 Hill Top Street at Hallet-Davis Street to 23 Whitridge Street.	16	12	3	7	02124
<b>Caton Street,</b> H.P., Public way, from 144 Hollingsworth Street to 645 River Street.	18	5	5	8	02126	Cedar Lane Way, B.P., Public way, from 59 Chestnut Street to approximately 170 feet northwest of 115 Pinckney Street. Note; from 115 Pinckney Street to					
						approximately 170 feet northwesterly, is a public footway only.	5	5	8	1	02108

Street	Wd	Prec	Dist	PW	D Zip	Street	Wd	Prec	Dist	PWD	Zip
Cedarwood Road, W.R., Public way, from 19 Hillcroft Road to 10 Moss Hill Road.	19	2	6	2	02130	Centre Court, Dor., Public way, from 386 Centre Street to approximately 220 feet	16	E	2	7	02122
<b>Cedric Street,</b> Rox., Public way, from opposite 63 Langdon Street to opposite 60 Magazine Street. Odd	8	5	7	10	02119	northerly. *Centre Lane, W.R., Private way, from 2330 Centre Street to approximately 379 feet southeasterly.	16 20	5 5	3	7 6	02122 02132
Even	8	6	7	10	02119	*Centre Place, Dor., Private way, from 218	16	2	2	7	02122
<b>Cedrus Avenue,</b> W.R., Public way, from 174 Walworth Street to approximately 628 feet southeast of Washington Street. 1 - 15, 2 - 20	20	9	5	6	02131	Centre Street to northwesterly. *Centre Place, Rox., Private way, from 61 Centre Street to northwesterly.	16 11	3	3 7	7 10	02122 02119
22 - 70, 25 - 67 *Cefalo Road, W.R., Private way, from 1689 Centre Street to approximately 423	18	10	5	6	02131	<b>Centre Street,</b> Dor., Public way, from 411 Adams Street to opposite 607 Washington Street at Codman Square and to opposite 369 Talbot Avenue at Codman Square.	1.5	ć		_	
feet northwesterly. Celia Road, W.R., Public way, from 200 Bellevue Street to approximately 210 feet	20	7	6	6	02132	1 - 91, 2 - 170 107 - 249, 192 - 260 265 - 321, 272 - 356	17 16 16	6 3 4	4 3 3	7 7 7	02124 02124 02122
northeasterly.	20	14	6	6	02132	339 - 399, 364 - 404 <b>Centre Street,</b> Rox., W.R., Public way,	16	5	3	7	02122
<ul> <li>*Cemetery Lane, Dor., Private way, from 984 Washington Street to the Dorchester South Cemetery.</li> <li>Cemetery Road, W.R., Public way, from</li> </ul>	17	4	3	7	02126	from 50 John Eliot Square opposite 205 Roxbury Street to Columbus Avenue at Heath Street and after an interval, from 1542 Columbus Avenue to the Boston and					
opposite 297 Forest Hills Street to Morton Street (southeast of the Forest Hills Rotary).	11	8	5	2	02130	Dedham Boundary Line. <b>Note;</b> the portion of Centre Street, from the Arborway to the Veterans of Foreign Wars Parkway, is under the care, control and					
Cenacle Road, Bri., Public way, from 185 Lake Street to 31 Willoughby Street.	22	8	9	4	02135	custody of the D.C.R. 1 - 45, 2 - 68	9	5	7	10	02119
<b>Centervale Park</b> , Dor., Public way, from 31 Bourneside Street to between 5 and 13 Upland Avenue.	15	2		-	00104	47 - 249, 80 - 250 251 - 309, 252 - 316 315 - 339 324 - 360, 341 - 399	11 10 10 10	1 7 6 9	7 6 6	10 10 2 2	02119 02130 02130 02130
1 - 17 2 - 18	17 16	3 1	4 3	7 7	02124 02124	364 - 456 401 - 515, 462 - 502	19 19	13	6 6	2 2	02130 02130
<b>Centola Street,</b> Bri., Public way, from 60A Leo M. Birmingham Parkway to approximately 150 feet easterly.	22	5	9	4	02135	512 - 534 535 - 697, 542 - 620 622 - 670, 674 - 754 701 - 881	19 19 19 19	4 5 6 8	6 6 6	2 2 2 2	02130 02130 02130 02130
<b>Central Avenue,</b> Dor., Public way, from 70 River Street to the Boston and Milton Boundary Line.	17	14	3	7	02126	762 - 880, 887 - 895 902 - 1198, 911 - 1161 1171 - 1449, 1509 - 1633 1200 - 1518, 1453 - 1507	19 19 20 20	9 2 6 1	6 6 5	2 2 6 6	02130 02130 02131 02131
<b>Central Avenue,</b> H.P., Public way, from 655 Metropolitan Avenue and 71 Westminster Street to 1185 River Street. 1 - 17, 2 - 18	18	18	5	8	02136	1520 - 1736, 1651 - 1735 1741 - 1889, 1744 - 1884 1886 - 1954, 1891 - 1965 1964 - 2084	20 20 20 20	18 12 14	6 6 6	6 6 6	02132 02132 02132 02132
19 - 89, 20 - 90	18	13	5 5 5	8	02136	1977 - 2257, 2088 - 2384 2261 - 2423	20 20 20	5 16	6 6	6 6	02132 02132 02132
94 - 150, 97 - 117 121 - 149	18 18	14 15	5 5	8 8	02136 02136	2388 - 2680, 2425 - 2679	20	5	6	6	02132
<b>Central Square,</b> E.B., at the junction of Bennington Street, Border Street, Liverpool Street, Meridian Street, Porter Street and Saratoga Street.						*Centre Street Terrace, Rox., Private way, from opposite 137 Centre Street to 147 Marcella Street. Centre Terrace, W.R., Public way, from	11	1	7	10	02119
<b>Note;</b> this square, is also called, William C. Kelly Square.	1	4/6	1	9	02128	2268 Centre Street to approximately 604 feet southeasterly.	20	5	6	6	02132
<b>Central Street,</b> B.P., Public way, from Atlantic Avenue (the remaining portion of Atlantic Avenue, at it's original location, before it was relocated, in "1971")						<b>Cerdan Avenue,</b> W.R., Public way, from 178 Weld Street to approximately 170 feet southwest of 2 Peak Hill Road.	20	6	6	6	02131
between Milk Street and State Street to 36 Broad Street.	3	6	1	1	02109	<b>Cerina Road,</b> W.R., Public way, from 298 Lamartine Street to between 9 and 13 Oakdale Street.	19	6	6	2	02130
<b>Central Wharf</b> , B.P., Private way, from 248 Atlantic Avenue to Boston Harbor.	3	6	1	1	02110	<b>Ceylon Street,</b> Dor., Public way, from near 126 Bird Street to 310 Columbia Road.					
<b>Centre Avenue,</b> Dor., Public way, from 197 Centre Street to 1683 Dorchester Avenue.	16	3	3	7	02124	1 - 31, 2 - 32 33 - 105, 34 - 106	13 14	4 1	7 4	3 3	02125 02125

Street	Wd	Prec	Dist	PWI	D Zip	Street	Wd	Prec	Dist	PWD	Zip
<b>Chamberlain Street,</b> Dor., Public way, from 25 Algonquin Street to 30 Harvard Street.	17	1	4	3	02124	<b>Charles Street,</b> B.P., Public way, from opposite 200 Boylston Street to Leverett Circle.					
<b>Chamblet Street,</b> Dor., Public way, from 38 Hartford Street to opposite 90 Magnolia Street.	13	4	7	3	02125	<b>Note</b> ; from a point approximately 30 feet south of the southerly line of Silver Place to Leverett Circle, is under the care, control and custody of the D.C.R.	_				
<b>Champlain Circle,</b> Dor., Public way, from opposite 21 School Street to approximately 150 feet southeasterly.	17	1	4	3	02124	3 - 29 2 - 176, 31 - 175 183 - 401 From Beacon Street to Boylston Street.	5 5 3 5	3 5 5 3	8 8 8 8	1 1 1 1	02114 02114 02114 02114
<b>Champney Place,</b> B.P., Private way, from 43 Anderson Street to westerly.	5	4	8	1	02114	Charles Street, Chsn., Public way, from	5	5	0	1	02114
<b>Champney Street,</b> Bri., Public way, from 431 Faneuil Street to 28 Justin Road.	22	13	9	4	02135	opposite 411 Bunker Hill Street to between and opposite 472 and 504 Main Street.	2	7	1	1	02129
<b>Chandler Street,</b> B.P., Public way, from 312 Columbus Avenue to approximately 400 feet northeast of Berkeley Street.						Charles Street, Dor., Public way, from 1461 Dorchester Avenue to 462 Geneva Avenue.	15	8	3	3	02122
1 - 87, 2 - 98 101 - 139, 100 - 152	5 4	1 1	2 2	1 1	02116 02116	<b>Charles Street,</b> H.P., Public way, from 18 Roxana Street to Town Street.	18	19	5	8	02136
<b>Channel Street,</b> S.B., Private way, from Harbor Street to Northern Avenue.	6	1	2	5	02210	Charles Street Footway, Dor., Public way, from 23 Charles Street to 7 Toledo Terrace. Note; this footway, goes around the Grover					
*Channel Center Street, S.B., Private way, from Binford Street to Iron Street.	6	1	2	5	02210	Cleveland School.	15	8	3	3	02122
<b>Chapel Place,</b> B.P., Private way, from 165 Friend Street to northeasterly.	3	6	1	1	02114	*Charles Street Place, Chsn., Private way, from 461 Main Street to approximately 280 feet northeasterly.	2	7	1	1	02129
<b>Chapel Road,</b> H.P., Public way, from 64 Farrar Avenue to opposite 125 Safford Street.	18	8	5	8	02136	Charles Street South, B.P., Public way, from 200 Boylston Street to 333 Tremont Street.	5	1	2	1	02116
<ul> <li>Chapin Avenue, W.R., from opposite 458</li> <li>La Grange Street to 20 Mt. Vernon Street.</li> <li>Public way, from 20 Mt. Vernon Street to Preston Road.</li> <li>*Private way, from opposite 458 La Grange</li> </ul>						Charlesbank Road, B.P., from 170 Charles Street to David G. Mugar Way. Note; this is a park road, is under the care, control and custody of the D.C.R.	5		-	I	02110
Street to Preston Road.	20	13	6	6	02132	From Charles Street to the Longfellow Bridge.	3	5	8	1	02114
<b>Chapman Place,</b> B.P., Public way, from Bosworth Street to 52 School Street.	3	6	1	1	02108	From the Longfellow Bridge to Embankment Road.	5	5	8	1	02114
<b>Chappie Street,</b> Chsn., Public way, from 385 Bunker Hill Street to 478 Medford Street.	2	7	1	1	02129	<b>Charles Ernest Andrews Footbridge,</b> E.B., Public way, from 158 Wordsworth Street to 175 Wordsworth Street.	1	11/12	1	9	02128
<b>Charbonnier Street,</b> Chsn., Public way, from 436 Main Street to 472 Main Street.	2	7	1	1	02129	Charlesgate, B.P., Rox., the portion of the Parkway, southwest of Massachusetts					
<b>Charlame Place,</b> Rox., Public way, from opposite 140 Charlame Street to approximately 172 feet southwesterly.	12	5	7	10	02119	Avenue, from the Charles River to the Back Bay Fens. <b>Note;</b> this is a park road, is under the care, control and custody of the D.C.R.	5	2/9/10	8	10	02215
<b>Charlame Street,</b> Rox., Public way, from 12 Catawba Street to opposite 27 Laurel Street.	12	5	7	10	02119	Charlesgate East, B.P., Rox., from 1111 Boylston Street to near 30 Ipswich Street	5.	2/ // 10	0	10	02213
<b>Charlemont Street,</b> Dor., Public way, from near 51 Delmont Street to 113 Minot Street.	16	9	3	7	02122	and after an interval, from near 425 Newbury Street to Charlesgate. <b>Note;</b> this is a park road, is under the care, control and custody of the D.C.R.	5	9	8	10	02215
Charles Circle, B.P., at the junction of Cambridge Street, Charles Street, Embankment Road and the Longfellow Bridge. Note; this circle, is under the care, control						<ul> <li>Charlesgate West, B.P., Rox., from James J. Storrow Memorial Drive at Charlesgate to near 523 Newbury Street.</li> <li>Note; this is a park road, is under the care, control and custody of the D.C.R.</li> </ul>	5	9 10	8		02215
and custody of the D.C.R. *Charles Road, Dor., Private way, from 183 Norfolk Street to northwesterly.	3 17	5 7	8 4	1 7	02114 02124	<b>Charles Park Road,</b> W.R., Public way, from 99 Rivermoor Street at Gardner Street to 1249 Veterans of Foreign Wars Parkway.	20	5	5	6	02132
,						Charles River Avenue, Chsn., Public way,	20	5	5	0	02132
						from near 75 Constitution Road to approximately 375 feet southeasterly.	2	1	1	1	02129

Street	Wd	Prec	Dist	PWI	D Zip	Street	Wd	Prec	Dist	PWD	Zip
<ul> <li>Charles River Dam, B.P., Cambridge, from Charles Street at Leverett Circle (in the City of Boaton) to Land Boulevard (in the City of Cambridge).</li> <li>Note: this dam, is under the care, control and custody of the D.C.R.</li> </ul>	3	5	8	1	02114	Chelsea Street, E.B., Public way, from 50 Maverick Square to the Chelsea Street Bridge. 1 - 53 2 - 118, 55 - 119 120 - 316, 121 - 291	1 1 1	3 4 5	1 1 1	9 9 9	02128 02128 02128
*Charles River Square, B.P., Private way, from Embankment Road between 32 Embankment Road and 141 Revere Street	-					297 - 547, 318 - 464 466 - 630 549 - 597	1 1 1	10 9 11	1 1 1	9 9 9	02128 02128 02128 02128
to approximately 200 feet easterly. <b>Note;</b> there is a branch to Charles River Square, from 16 Charles River Square to	_	_				*Chelsea Terrace, E.B., Private way, from 138 Chelsea Street to northwesterly. Cheney Street, Rox., Public way, from 487	1	5	1	9	02128
between 117 and 141 Revere Street. <b>Charlesview Street,</b> Bri., Public way, from 110 Bigelow Street to between 54 and 120 Newton Street.	5	5	8	1	02114	Blue Hill Avenue to 74 Elm Hill Avenue. 1 - 55, 2 - 98 57 - 97	12 12	7 2	7 7	10 10	02121 02121
Odd Even	22 22	11 13	9 9	4 4	02135 02135	*Cheriton Road, W.R., Private way, from 5 Edgemere Road to 258 Grove Street.	20	3	6	6	02132
Charlotte Street, Dor., Public way, from 706 Blue Hill Avenue to opposite 50		_				Cherokee Street, Rox., Public way, from 35 Hillside Street to 44 Pontiac Street.	10	5	8	10	02120
Bradshaw Street. Charme Avenue, W.R., Public way, from 61 Neponset Avenue to opposite 60	14	7	4	3	02121	*Cherry Road, W.R., Private way, from near and opposite 3 Cedar Road to Cottage Road.	20	15	6	6	02132
<ul><li>Charter Street, B.P., Public way, from 556 Commercial Street to 392 Hanover Street.</li></ul>	18	7	5	6	02131	<b>Cheryl Lane,</b> H.P., Public way, from 51 Stonehill Road to approximately 375 feet westerly and northerly.	18	19	5	8	02136
1 - 23, 2 - 24 23 - 115, 26 - 114	3 3	1 2	1 1	1 1	02113 02113	<b>Chesbrough Road,</b> W.R., Public way, from 409 Baker Street to Tarleton Road.	20	5	6	6	02122
<b>Chase Street,</b> Dor., Public way, from opposite 226 East Cottage Street to 17 Willis Street.						1 - 29, 2 - 90 33 - 123 94 - 116	20 20 20	5 13 17	6 6 6	6 6 6	02132 02132 02132
Odd Even	13 7	6 9	3 2	3 3	02125 02125	<b>Cheshire Street,</b> W.R., Public way, from 74 Green Street to approximately 461 feet northeasterly.	19	6	6	6	02130
Chatham Row, B.P., Public way, from between 55 and 61 Chatham Street to 148 State Street.	3	6	1	1	02109	*Chester Park, Dor., Private way, from 1519 Blue Hill Avenue to 76 Regis Road.	18	21	5	7	02126
<b>Chatham Street,</b> B.P., Public way, from 8 Commercial Street to 21 Merchants Row.	3	6	1	1	02109	*Chester Place, W.R., Private way, from 56 Maple Street to southwesterly.	20	18	6	6	02132
Chaucer Street, E.B., Public way, from 28 Moore Street to William F. McClellan Highway.	1	11	1	9	02128	Chester Street, Bri., Public way, from 35 Ashford Street to 1177 Commonwealth Avenue.	21	2	0	4	02124
Chauncy Street, B.P., Public way, from 50 Essex Street to 55 Summer Street.	3	8	2	1	02111	$\begin{array}{c} 1 - 83, 2 - 50 \\ 62 - 110, 89 - 103 \end{array}$	21 21	3 4	9 9	4 4	02134 02134
*Cheever Court, E.B., Private way, from 357 Sumner Street to southwesterly.	1	1	1	9	02128	Chesterfield Street, H.P., Public way, from Neponset Valley Parkway between Buckingham Street and Milton Street to 91 Vallaro Road.					
<b>Chellman Street,</b> W.R., Public way, from 56 Addington Road to 760 Veterans of Foreign Wars Parkway.	20	17	6	6	02132	1 - 61, 2 - 114 65 - 111	18 18	20 19	5 5	8 8	02136 02136
<b>Chelmsford Street</b> , Dor., Public way, from 722 Adams Street to opposite 19 Charlemont Street.	16	9	3	7	02122	Chesterton Street, Rox., Public way, from Allerton Street between Gerard Street and Pompeii Street to 911 Massachusetts	0	ć	_	10	
Chelsea Court, E.B., Private way, from 154 Chelsea Street to northwesterly.	1	5	1	9	02122	Avenue. Chestnut Avenue, Rox., W.R., Public way, from 278 Centre Street at Wyman Place to	8	6	7	10	02119
Chelsea Street, Chsn., Public way, from New Rutherford Avenue at City Square to						58 Green Street. 1 - 77, 2 - 74 80 - 260, 165 - 269	10 19	7 4	6 6	2 2	02130 02130
Terminal Street. 1 - 97. 2 - 102	2	1	1	1	02129	81 - 107 111 - 161	10 19	9 1	6 6	2 2 2	02130 02130
104 - 108 109 - 193, 112 - 192	2 2	3 2	1 1	1 1	02129 02129	268 - 312, 271 - 311	19	6	6	2	02130
						<b>Chestnut Place,</b> Bri., Private way, from 48 Winship Street to southeasterly.	22	3	9	2	02135

Street	Wd	Prec	Dist	PW	D Zip	Street	Wd	Prec	Dist	PWD	Zip
*Chestnut Place, W.R., Private way, from 221 Chestnut Avenue to westerly.	19	4	6	2	02130	<b>Child Street,</b> H.P., Public way, from 12 Chestnut Street to 215 Reservation Road.	18	12	5	8	02136
*Chestnut Road, W.R., Private way, from 48 Linden Road to Oak Road between Cottage Road and Pond Road.	20	15	6	6	02132	<b>Child Street,</b> W.R., Public way, from 89 Call Street to 90 South Street.	11	9	6	2	02130
Chestnut Square, W.R., from 202 Chestnut Avenue to 226 Chestnut Avenue.	20	15	0	0	02132	*Children's Way, Rox., Private way, from 43 Binney Street to Shattuck Street.	4	10	8	10	02115
Public way, from 202 Chestnut Avenue to approximately 283 feet southwest of 5 Glenvale Terrace. *Private way, from the end of the public way to 226 Chestnut Avenue.	19	4	6	2	02130	Chilton Road, W.R., from 678 Veterans of Foreign Wars Parkway to 625 Weld Street. Public way, from Maple Street between Avalon Road and Corey Street to 625 Weld Street.					
Chestnut Street, B.P., Public way, from David G. Mugar Way to 21 Walnut Street. 1 - 57, 2 - 78	5	3	8	1	02108	*Private way, from Maple Street between Avalon Road and Corey Street to 678 Veterans of Foreign Wars Parkway.	20	20	6	6	02132
57A - 115, 80 - 144 Chestnut Street, Chsn., Public way, from	5	5	8	1	02108	Chipman Street, Dor., Public way, from 68 Norfolk Street to opposite 62 Torrey Street.	17	8	4	7	02124
Lowney Way at 28 Adams Street to 7 Monument Square. 1 - 21, 2 - 20	2	1	1	1	02129	*Chisholm Lane, W.R., Private way, from 35 Chisholm Road to 30 Highfield Road.	18	10	5	6	02131
22 - 72, 25 - 73 Chestnut Street, H.P., Public way, from 40	2	3	1	1	02129	Chisholm Road, W.R., Public way, from 15 Cornell Street to opposite 438 Poplar Street.	18	10	5	6	02131
Austin Street to 62 Braeburn Road.	18	12	3	8	02136	Chisholm Terrace, W.R., Public way, from	10	10	5	0	02131
<b>Chestnut Street,</b> W.R., from 203 Perkins Street to the Boston and Brookline Boundary Line.						31 Chisholm Road to approximately 143 feet northwesterly.	18	10	5	6	02131
Note; this is a park road, under the care, control and custody of the D.C.R. Odd Even	19 10	3 9	6 6	2 2	02130 02130	<b>Chiswick Road,</b> Bri., Public way, from opposite 122 Englewood Avenue to approximately 94 feet northwest of Chiswick Terrace.					
*Chestnut Terrace, W.R., Private way, from 235 Lamartine Street to						1 - 61, 20 - 98 2 - 14	21 21	15 16	9 9	4 4	02146 02146
northwesterly.	19	4	6	2	02130	63 - 153 100 - 150 157 - 205, 158 - 204	21 21 22	13 15 9	9 9 9	4 4 4	02146 02135 02135
<b>Chestnut Hill Avenue,</b> Bri., Public way, from 360 Washington Street to the Boston and Brookline Boundary Line.	22	2	0	4	02135	Chiswick Terrace, Bri., Public way, from 197 Chiswick Road to 45 Portina Road.	22	9	9	4	02135
1 - 31, 2 - 56 35 41 - 81, 66 - 184 83 - 225	22 22 21 22	3 9 13 9	9 9 9 9	4 4 4	02135 02135 02135 02135	<b>Chittick Road,</b> H.P., Public way, from 842 Truman Parkway to approximately 435 feet southeast of 96 Washington Street.					
190 - 210 229 - 348 230 - 340	21 21	15 16	9 9 0	4 4	02135 02135	6 - 40, 15 - 49 68 - 138, 71 - 139	18 18	18 17	5 5	8 8	02136 02136
230 - 340 350 - 374 351 - 381 392 - 402	21 21 21 21	16 15 16 14	9 9 9 9	4 4 4 4	02135 02146 02146 02146	<b>Chmielinski Square, S.B.</b> <b>Note;</b> see Reverend John M. Chmielinski Square.					
<b>Chestnut Hill Driveway</b> , Bri., from Beacon Street, going around the Chestnut Hill Reservoir to 1950 Commonwealth Avenue.						<b>Chopin Plaza,</b> Rox., Public way, at the junction of Huntington Avenue and Massachusetts Avenue.					
<b>Note;</b> this is a park road, under the care, control and custody of the D.C.R.	21	16	9	4	02135	<b>Note;</b> in front of Symphony Hall. <b>Christopher Street,</b> Dor., from 1534	4	8	8	10	02115
<b>Cheverus Road,</b> Dor., Public way, from near 1709 Dorchester Avenue to approximately 378 feet southwesterly.	6	3	3	7	02124	Dorchester Avenue to northeast of 12 Sturtevant Street. Public way, from 1534 Dorchester Avenue					
*Chickamauga Park, Rox., Private way, from 153 Highland Street to approximately 180 feet northwesterly.	11	2	7	10	02119	to approximately 286 feet northeasterly and after an interval, from opposite 309 Adams Street to 11 Sturtevant Street. Private way, from 12 Sturtevant Street to					
<b>Chickatawbut Street,</b> Dor., Public way, from 40 Glide Street to 361 Neponset Avenue.						northeasterly. 1 - 21, 2 - 20 70 - 84, 71 - 85	16 16	1 2	3 3	7 7	02122 02122
1 - 47, 2 - 30 32 - 82 1/2, 49 - 81	16 16	10 9	3 3	7 7	02122 02122	*Christy Lane, H.P., Private way, from 110 Turtle Pond Parkway northwesterly.	18	19	5	8	02136
<b>Chilcott Place,</b> W.R., Public way, from 3160 Washington Street to approximately 477 feet southeasterly.	11	5	7	2	02130	*Church Avenue, S.B., Private way, from 357 West Broadway to southwesterly.	6	3	2	5	02127

Street	Wd	Prec	Dist	PW	D Zip	Street	Wd	Prec	Dist	PWD	Zip
*Church Court, Chsn., Private way, from 109 Warren Street to northeasterly.	2	3	1	1	02129	Clare Avenue, H.P., W.R., Public way, from opposite 969 Canterbury Street at Navarre Street to opposite 21 Collins Street.	18	8	5	8	02131
Church Green, B.P., at the junction of Bedford Street, Lincoln Street and Summer Street.	3	6	1	1	02111	<b>Claremont Park</b> , B.P., Public way, from 535 Columbus Avenue to approximately 446 feet northwesterly at the M.B.T.A.	10	0	U	U	02101
<b>Church Street,</b> B.P., Public way, from opposite 27 Columbus Avenue to 351 Tremont Street.	5	1	2	1	02116	Railroad. Clarence Street, Rox., Public way, from	4	4	7	1	02118
<b>Church Street,</b> Dor., Public way, from Adams Street at 339 Bowdoin Street at Eaton Square to 23 East Street.	15	4	3	3	02122	<ul> <li>436 Dudley Street to 113 George Street.</li> <li>*Clarendon Park, W.R., Private way, from 178 Metropolitan Avenue to 77 Whitford</li> </ul>	8	5	7	3	02119
<b>Church Street,</b> H.P., from 1557 River Street to 66 Sunnyside Street.						Street. Clarendon Square, B.P., at the junction of Clarendon Street and Columbus Avenue.	18 4/5	9	5 2	6	02131 02116
Public way, from 1557 River Street to 48 Hillis Road. *Private way, from 63 Hillis Road to 66 Sunnyside Street.	18	19	5	8	02136	<b>Clarendon Street</b> , B.P., Public way, from James J. Storrow Memorial Drive to 557	4/3	1	2	1	02110
<b>Church Street,</b> W.R., Public way, from opposite 1646 Centre Street to the Boston and Brookline Boundary Line.						Tremont Street. <b>Note;</b> the portion of Clarendon Street, from 180 Beacon Street to James J. Storrow Memorial Drive, is under the care, control					
1 - 61	20	6	6	6	02132	and custody of the D.C.R. 1 - 79	5	1	2	1	02116
2 - 50	20	7 19	6	6	02132	2 - 80	3 4	1	2	1	02116
84 - 220, 95 - 229	20	19	6	6	02132	125 - 209, 130 - 208	4	2	$\frac{2}{2}$	1	02110
Churchill Road, W.R., Public way, from 64						211 - 285	5	6	8	1	02116
St. Theresa Avenue to approximately 444	20	1.4	(	(	00100	212 - 280	5	7	8	1	02116
feet northeasterly.	20	14	6	6	02132	Claridge Terrace, Dor., Public way, from					
Ciao Footway, E.B. Note; see Reverend Anthony Ciao Footway.						17 Wentworth Street to approximately 199 northwesterly.	17	8	4	7	02124
*C:						Clark Street, B.P., Public way, from near					
*Circuit Avenue, H.P., Private way, from Commonwealth Road to Ruskin Road.	18	8	5	8	02136	300 Commercial Street to 391 Hanover Street.	3	1	1	1	02109
<b>Circuit Square,</b> Rox., Private way, from 34 Circuit Street to opposite 47A Circuit Street.	12	1	7	3	02119	<b>Clarken Court,</b> Chsn., Public way, from 314A Bunker Hill Street to approximately 155 feet southwesterly.	2	5	1	1	02129
<b>Circuit Street,</b> Rox., Public way, from 39 Walnut Avenue to opposite 2591 Washington Street.						Clarkson Street, Dor., Public way, from 80 Barry Street to opposite 27 Hendry Street. 1 - 21, 2 - 20	15	4	3	3	02125
1 - 23, 45 - 103	12	1	7	3	02119	25 - 85, 28 - 88	15	3	3	3	02125
2 - 48, 25 - 41	12	3	7	3	02119	87 - 195, 90 - 116	15	2	4	3	02125
50 - 100 <b>City Square,</b> Chsn., at the junction of	9	5	7	3	02119	Clarkwood Street, Dor., Public way, from 1268 Blue Hill Avenue to 495 Norfolk					
Chelsea Street, Harvard Street, Main Street, New Rutherford Avenue, North Washington Street, Park Street and Warren						Street. Claron Street, W.R., Public way, from 531	14	14	4	7	02126
Avenue. City Hall Avenue, B.P., Public way, from	2	1	1	1	02129	Beech Street to opposite 32 Hautevale Street.	18	11	5	6	02131
Court Square (at the rear of 45 School Street at Pie Alley) to 31 School Street.	3	6	1	1	02108	<b>Claxton Street,</b> W.R., Public way, from Brookway Road between Aldwin Road and Elven Road to 3936 Washington Street.			_		
*City Point Court, S.B., Private way, from near 881 East First Street to southerly.	6	7	2	5	02127	Odd Even	19 19	11 7	5 6	2 2	02131 02131
*City View Road, Bri., Private way, from opposite 269 Summit Avenue to approximately 298 feet southwesterly.	21	10	9	4	02146	*Clay Street, H.P., Private way, from 56 Harvard Avenue to 1188 Hyde Park Avenue.	18	13	5	8	02136
<b>Clancy Road,</b> Dor., Public way, from 14 Pleasant Hill Avenue to 935 Washington Street.	17	4	3	7	02124	<b>Claybourne Street,</b> Dor., Public way, from 11 Bowdoin Street to Park Street between Greenbrier Street and Washington Street.	. –				
<b>Clapp Street,</b> Dor., Public way, from 221 Boston Street to 1200 Massachusetts Avenue.						1 - 105, 34 - 60 2 - 22 74 - 110	17 15 17	1 5 3	4 4 4	3 3 3	02124 02124 02124
Odd Even	7 7	8 9	2 2	3 3	02125 02125	<b>Claymont Terrace,</b> Dor., Public way, from 145 Neponset Avenue to 21 Queen Street.	16	5	3	7	02122
						'					

Street	Wd	Prec	Dist	PW	D Zip	Street	Wd	Prec	Dist	PWD	Zip
Claymoss Road, Bri., Public way, from 1619 Commonwealth Avenue to opposite 23 Monastery Road. 1 - 27	21	10	9	4	02135	Cliffmont Street, W.R., from between 1002 and 1022 Canterbury Street to 60 Grew Avenue. Public way, from between 1002 and 1022					
2 - 86, 31 - 91	21	10	9	4	02135	Canterbury Street to approximately 1,183 feet southwesterly,					
<b>Clayton Place,</b> Dor., Private way, from 54 Clayton Street to southeasterly.						*Private way, from the end of the public way to 60 Grew Avenue.	18	9	5	8	02131
1 - 3 2	15 15	6 8	3 3	3 3	02122 02122	<b>Clifford Street,</b> H.P., Public way, from 223 Neponset Valley Parkway to approximately					
<b>Clayton Street,</b> Dor., Public way, from 67 Greenwich Street to 51 Park Street.						250 feet southwest of 59 Millstone Road. Clifford Street, Rox., Public way, from 165	18	20	5	8	02136
1 - 39, 2 - 48 41 - 89, 50 - 90	15 15	6 8	3 3	3 3	02122 02122	Blue Hill Avenue to 300 Warren Street.	12	4	7	10	02119
91 - 131, 92 - 132	16	2	3	3	02122	<b>Clifton Street,</b> Dor., Rox., Public way, from 51 Shirley Street to 71 Clifton Street at					
Clearwater Drive, Dor., Public way, from opposite 77 Maryknoll Street to 1111 Morton Street. Clearway Street, Rox., from Belvidere	17	14	3	7	02126	Batchelder Street and from a point approximately 350 feet east and south of 71 Clifton Street at Batchelder Street to opposite 675 Dudley Street at the Uphams					
Street to 200 Massachusetts Avenue. Public way, from 200 Massachusetts Avenue to Dalton Street.						Corner M.B.T.A. Railroad Station. 1 - 15, 21 - 121, 38 - 100 2 - 36, 17 - 19	8 8	5 6	7 7	3 3	02119 02119
*Private way, from Dalton Street to Belvidere Street.	4	6	8	10	02115	<b>Cliftondale Street,</b> W.R., Public way, from 35 Kittredge Street to 24 Rosecliff Street.	18	10	5	6	02131
Cleary Square, H.P., at the junction of Hyde Park Avenue and River Street.	18	12/18	5	8	02136	*Clinton Place, Chsn., Private way, from near 83 Cambridge Street to 40 Perkins Street.					
*Cleaves Street, W.R., Private way, from 2037 Columbus Avenue to 4 School Street Place.	11	5	7	10	02119	<b>Note;</b> vehicular access from 40 Perkins Street only.	2	7	1	1	02129
<b>Clematis Street,</b> Dor., Public way, from 291 Centre Street to opposite 29 Whitten Street.	16	4	3	7	02119	<b>Clinton Street,</b> B.P., Public way, from the John F. Fitzgerald Expressway to opposite 20 North Street.					
<b>Clement Avenue,</b> W.R., from 152 Park Street to 641 West Roxbury Parkway.						Odd Even	3 3	6 1	1 1	1 1	02109 02109
Public way, from 152 Park Street to 73 Anawan Avenue. *Private way, from 74 Anawan Avenue to						Clipper Ship Lane, E.B., Public way, from Monsignor Albert A. Jacobbe Road to opposite 156 Sumner Street.	1	3	1	9	02128
641 West Roxbury Parkway. Clementine Park, Dor., Public way, from	20	11	6	6	02132	<b>Clive Street,</b> W.R., Public way, from 47 Boylston Street to opposite 69 Spring Park	10	4	(	2	02120
near 168 Centre Stree to opposite 3 Dayton Street.	17	6	4	7	02124	Avenue. Clover Street, Dor., Public way, from 756	19	4	6	2	02130
<b>Clermont Street,</b> Dor., Public way, from 51 Bailey Street to opposite 38 Fuller Street.	17	11	4	7	02124	Gallivan Boulevard to 24 Minot Street. Cobden Street, Rox., Public way, from 291	16	10	3	7	02122
Cleveland Circle, Bri., at the junction of Beacon Street, Chestnut Hill Avenue and						Walnut Avenue to opposite 2989 Washington Street.	11	3	7	3	02119
Sutherland Road. *Cleveland Park, Rox., Private way, from	21	16	9	4	02146	<b>Cocoanut Grove Lane,</b> B.P., Private way, from opposite 18 Piedmont Street to Shawmut Street.	5	1	2	1	02116
4 Cleveland Street to southeasterly. Cleveland Place, B.P., Public way, from 16	12	1	7	10	02119	Codman Park, Rox., Public way, from 11	5	1	2	1	02110
Margaret Street to 17 Snow Hill Street.	3	3	1	1	02113	Brinton Street to approximately 61 feet southwest of 15 Townsend Street.	11	3	7	10	02119
Cleveland Street, H.P., Public way, from 37 Brainard Street to 1385 River Street.	18	12	5	8	02136	<b>Codman Square,</b> Dor., at the junction of Centre Street, Norfolk Street, Talbot Avenue and Washington Street.	17	5	4	7	02124
<b>Cleveland Street,</b> Rox., Public way, from 28 Moreland Street to 37 Winthrop Street.	12	1	7	10	02119	<b>Codman Street,</b> Dor., Public way, from 88 Gallivan Boulevard to Nevada Street		-			
<b>Clevemont Avenue,</b> Bri., Public way, from 19 Everett Street to approximately 202 feet southeasterly.	22	2	9	4	02134	between and opposite Driscoll Drive and Fendale Avenue.	17	4	3	7	02124
						<b>Codman Hill Avenue,</b> Dor., Public way, from opposite 165 Milton Avenue to 905 Washington Street.	17	4	3	7	02124
						<b>Coffey Street,</b> Dor., Public way, from 283A Neponset Avenue to 14 Newhall Street.	16	10	3	7	02122

Street	Wd	Prec	Dist	PWI	D Zip	Street	Wd	Prec	Dist	PWD	Zip
Cohasset Street, W.R., Public way, from 73 Albano Street to 27 Corinth Street. Colberg Avenue, W.R., Public way, from	20	2	5	6	02131	<b>Colonial Avenue,</b> Dor., Public way, from New England Avenue between Mallard Avenue and Southern Avenue to 287 Talbot	17	~	4	7	02124
234 Belgrade Avenue to between 684 and 700 West Roxbury Parkway. 1 - 153, 84 - 158 2 - 64	20 20	8 2	5 5	6 6	02131 02131	Avenue. <b>Colorado Street,</b> Dor., from 654 Cummins Highway to 90 Mattapan Street. Public way, from 90 Mattapan Street to 55 Monterey Avenue and after an interval,	17	5	4	7	02124
<b>Colbert Street,</b> W.R., Public way, from 1680 Centre Street to 87 Guernsey Street.	20	7	6	6	02132	from 88 Messinger Street to approximately 480 feet southwesterly.					
<b>Colborne Path</b> , Bri., Public way, from 68 Colborne Road to 111 Nottinghill Road.	21	11	9	4	02135	*Private way, from 56 Monterey Avenue to near 83 Messinger Street and from a point approximately 480 feet southwest of 88					
<b>Colborne Road,</b> Bri., Public way, from 52 Blenford Road to 1677 Commonwealth Avenue.	21	11	9	4	02135	Messinger Street to 654 Cummins Highway. 1 - 157, 20 - 158 161 - 273, 162 - 274	18 18	3 21	7 5	7 7	02126 02126
<b>Colburn Street,</b> Rox., Private way, from 872 Huntington Avenue to approximately 125 feet southeasterly and from 40 South Huntington Avenue to approximately 168 feet northeasterly.	10	8	8	10	02130	<b>Columbia Road,</b> Dor., S.B., Public way, from 612 Blue Hill Avenue to Marine Park at Farragut Road and William J. Day Boulevard. <b>Note;</b> from Edward Everett Square (the	10		U		
<b>Colby Road,</b> W.R., Public way, from 1453 Centre Street to 160 Weld Street. 1 - 21, 22 - 26 2 - 20	20 20	6 1	6 5	6 6	02131 02131	junction of Boston Street, Columbia Road, East Cottage Street and Massachusetts Avenue) to Old Colony Avenue, is under the care, control and custody of the D.C.R.	14	2	4	2	02121
<b>Colchester Street,</b> H.P., Public way, from 237 Neponset Valley Parkway to approximately 240 feet southwest of 67 Millstone Road.	18	20	5	8	02136	1 - 15, 2 - 164 21 - 111 115 - 163 165 - 295, 166 - 310 317 - 499, 320 - 490	14 14 14 14 15	3 6 4 1 1	4 4 4 3	3 3 3 3 3	02121 02121 02121 02121 02121 02125
<b>Colebrook Street,</b> S.B., Public way, from 151 H Street to approximately 223 feet westerly.	7	3	2	5	02127	500 - 588, 505 - 589 592 - 700, 595 - 701 703 - 801, 708 - 800 802 - 898	13 7 7 7	5 10 9 8	7 7 2 2	3 3 3 3	02125 02125 02125 02125
<b>Coleman Street,</b> Dor., Public way, from 118 Hamilton Street to 12 Hendry Street. 1 - 19, 2 - 20 23 - 99, 24 - 96	15 15	4 3	3 3	3 3	02125 02125	809 - 875 900 - 916 928 - 1180, 939 - 1297 1188 - 1238	13 7 7 7	7 8 7 6	3 2 2 2	3 3 5 5	02125 02127 02127 02127
<b>Coleridge Street,</b> E.B., from 1 Short Street to approximately 200 feet northeast of 186 Wordsworth Street. 1 - 139, 2 - 138	1	11	1	9	02128	1240 - 1326 1299 - 1519, 1328 - 1478 1482 - 1518 1522 - 1812, 1523 - 1849	7 7 7 7 6	4 3 2 1 9	2 2 2 2 2 2	5 5 5 5 5	02127 02127 02127 02127 02127
141 - 183, 146 - 184	1	12	1	9	02128	1824 - 1890, 1851 - 1889 <b>Columbia Square,</b> Dor., at the junction of	0	9	2	3	02127
<b>Coleus Park</b> , Dor., Public way, from opposite 119 Intervale Street to 99 Lawrence Avenue.	14	1	4	3	02121	Columbia Road, Dudley Street and Stoughton Street.	7/13	5/10	7	3	02125
<b>Colgate Road,</b> W.R., Public way, from 3969 Washington Street to approximately 461 feet northwesterly at the M.B.T.A.						<b>Columbia Street,</b> H.P., Private way, from opposite 980 American Legion Highway to 104 Navarre Street.	18	8	5	8	02136
Railroad. Collins Street, H.P., Public way, from 870	19	11	5	2	02131	<b>*Columbia Terrace,</b> Dor., Private way, from 2 Richfield Street and 315 Columbia Road to southeasterly.	15	1	3	3	02125
Hyde Park Avenue to approximately 330 feet northeast of 115 Bradlee Street.	18	8	5	8	02136						
<b>Colliston Road,</b> Bri., Public way, from 78 Kilsyth Road to 27 Lanark Road.	21	12	9	4	02146						
<ul> <li>Colonel Michael J. McDonough Way, S.B., Private way, from General Lawrence J. Logan Way between Monsignor Dennis F. O'Callaghan Way and Old Colony Avenue to Old Colony Avenue between General William H. Devine Way and General Lawrence J. Logan Way.</li> <li>Note; this street, passes through a Housing Development.</li> </ul>	7	7	2	5	02127						

ם ייים מם . Columbus Avenue, B.P., Rox., Public way, Co from near 20 Park Plaza at Park Square to F Melnea Cass Boulevard and after an interval, from Malcolm X Boulevard at E Tremont Street to 377 Walnut Avenue. N 1 - 187, 2 - 262 195 - 389 ( 280 - 380 а 399 - 475, 400 - 450 N 474 - 560, 479 - 559 R 561 - 575, 564 - 574 C 576 - 622, 577 - 629 N 630 - 734, 631 - 731 A 733 - 841, 736 - 834 a 1167 - 1499, 1206 - 1430 u 1432 - 1500 Ν N 1501 - 1573, 1502 - 1572 1574 - 1850 A 1575 - 1963, 1852 - 1948 S В 1952 - 2080, 1965 - 2079 Columbus Square, B.P., at the junction of Columbus Avenue and Warren Avenue. Colwell Avenue, Bri., Public way, from 36 Portina Road to approximately 300 feet southeasterly. Comet Place, B.P., Public way, from 137 Northampton Street to opposite 537 Shawmut Avenue. Commercial Court, B.P., Private way, from 488 Commercial Street to southwesterly. Commercial Street, B.P., Public way, from near 164 Prince Street to Clinton Street and after an interval, from near 64 Chatham Street to 160 State Street. 1 - 47, 2 - 28 38 - 376, 49 - 371 377 - 601, 440 - 594 384 - 420 426 - 438 598 - 610 Commercial Wharf East, B.P., Private way, from 104 Atlantic Avenue to southeasterly. Commercial Wharf West, B.P., Private way, from 79 Atlantic Avenue to 145 Co Commercial Street. f \*Commodore Terrace, H.P., Private way, а from 20 Perkins Avenue to approximately Co 170 feet southwesterly. f Commodore Winslow Square, Rox., at the t junction of Dudley Street and Warren C Street. 9/12 1/5 f C Common Street, Chsn., Public way, from 14 Adams Street to 37 Winthrop Street. Co

<ul> <li>Commonwealth Avenue, B.P., Bri., Rox., Public way, from between 11 and 15 Arlington Street to the Boston and Newton Boundary Line.</li> <li>Note; the portion of Commonwealth Avenue, from Charlesgate East to Charlesgate West, is under the care, control and custody of the D.C.R.</li> <li>Note; the bridge crossing over the Muddy River, is under the care, control and custody of the M.D.O.T.</li> <li>Note; the portion of Commonwealth Avenue, from Essex Street to approximately 403 feet northwesterly, is under the care, control and custody of the M.D.O.T.</li> <li>Note; the portion of Commonwealth Avenue, from between 11 and 15 Arlington Street to Kenmore Street, is part of, the</li> </ul>						
Boston Park Road System. 1 - 89, 2 - 90 91 - 193, 92 - 192 194 - 280, 195 - 277 281 - 387, 282 - 366 370 - 390, 425 - 661 389 - 419 392 - 596 612 - 728, 671 - 1005 732 - 1054, Town of Brookline. 1007 - 1123 1056 - 1122 1124 - 1222 1125 - 1197 1201 - 1269, 1226 - 1322 1277 - 1400 1330 - 1386 1396 - 1400 1401 - 1427 1402 - 1504 1429 - 1597 1516 - 1576, 1607 - 1619 1578 - 1700 1625 - 1725 1706 - 1782, 1729 - 1799 1784 - 1860, 1807 - 1857 1863 - 1965, 1866 - 2200 1995 - 2025 2029 - 2299	5 5 5 5 5 5 5 5 5 5 5 5 5 5 5 5 5 5 5	6 7 8 9 10 9 10 2 2 3 3 3 5 7 8 9 7 9 9 10 12 11 13 15 16 9 8	888888899999999999999999999999999999	$1 \\ 1 \\ 1 \\ 1/4 \\ 1 \\ 1/4 \\ 4 \\ 4 \\ 4 \\ 4 \\ 4 \\ 4 \\ 4 \\ 4 \\ 4 \\$	$\begin{array}{c} 02116\\ 02116\\ 02116\\ 02115\\ 0215\\ 0215\\ 0215\\ 02215\\ 02215\\ 02215\\ 02215\\ 02215\\ 02215\\ 02134\\ 02134\\ 02134\\ 02134\\ 02134\\ 02135$	
<b>Commonwealth Court,</b> Bri., Public way, from 1488 Commonwealth Avenue to approximately 128 feet southeasterly.	21	9	9	4	02135	
<b>Commonwealth Road,</b> H.P., Private way, from near 980 American Legion Highway to 121 Ruskin Road.	18	8	5	8	02136	
<b>Commonwealth Terrace,</b> Bri., Public way, from opposite 208 Allston Street to 1474 Commonwealth Avenue.	21	9	9	4	02146	
<b>Como Road,</b> H.P., Public way, from 11 Ernest Avenue to 137 Readville Street.	18	20	5	8	02136	
*Concord Avenue, Chsn., Private way, from Jefferson Avenue at the rear of 9 Trenton Street to southeast of 3 Lexington Street. Concord Place, B.P., Private way, from 4	2	4	1	1	02129	
Concord Square to 109 Worcester Street. <b>Note;</b> there is a branch to Concord Place, from the rear of 4 Concord Square to Private Alley No. 517 (at the rear of 42 Concord Square).	4	4	7	1	02118	

Street


Street	Wd	Prec	Dist	PW	D Zip	Street	Wd	Prec	Dist	PWD	) Zip
<b>Concord Square,</b> B.P., Public way, from 510 Columbus Avenue to 719 Tremont Street.	4	4	7	1	02118	<b>Constitution Wharf</b> , B.P., Private way, from 409 Commercial Street to northeasterly.	3	2	1	1	02109
<b>Concord Street,</b> Chsn., Public way, from 150 Bunker Hill Street to 29 Monument	2	4	1	1	02120	<b>Convent Path</b> , E.B., Public way, from 51 Breed Street to 136 Gladstone Street.	1	13	1	9	02128
Square. <b>Condor Street,</b> E.B., Public way, from 429 Border Street to near and opposite 317 East	2	4	1	1	02129	<b>Converse Street</b> , Bri., Public way, from 195 Parsons Street to approximately 312 feet northeasterly.	22	11	9	4	02135
Eagle Street at Lexington Square. 1 - 187, 2 - 172 174 - 334, 193 - 331	1 1	8 9	1 1	9 9	02128 02128	<b>Conway Street,</b> W.R., Public way, from 23 Fairview Street to 805 South Street.	20	4	5	6	02131
<b>Congress Street,</b> B.P., S.B., Public way, from 295 Northern Avenue to 50 Sudbury						<b>Cook Street,</b> Chsn., Public way, from 259 Bunker Hill Street to 330 Medford Street.	2	5	1	1	02129
Street. <b>Note;</b> the portion of Congress Street, from Boston Wharf Road to Northern Avenue, is under the care, control and custody of the						*Cook Street Court, Chsn., Private way, from 20 Cook Street to northwest of Sheafe Street.	2	5	1	1	02129
M.P.A. 1 2 - 95 113 - 258	3 3 3	6 6 6	1 1 1	1 1 1	02114 02109 02110	Cookson Terrace, Dor., from 98 Babson Street to 10 Dania Street. Public way, from 98 Babson Street to 27 Merola Park.					
263 - 303 308 - 384, 313 - 389	3 6	6 1	1 2	1 5	02210 02210	*Private way, from 26 Merola Park to 10 Dania Street.	18	4	4	7	02126
<b>Congreve Street,</b> W.R., Public way, from 1528 Centre Street to 931 South Street. Odd	20	1	5	6	02131	*Coolidge Avenue, B.P., Private way, from 120 Cambridge Street to southeasterly and from 34 Temple Street to northeasterly.	3	6	1	1	02114
Even Coniston Road, W.R., Public way, from 52	20	7	6	6	02131	<b>Coolidge Place,</b> S.B., Private way, from 112 Bolton Street to 217 West Second Street.	6	1	2	5	02127
Selwyn Street to 84 Walter Street.	20	4	5	6	02131	<b>Coolidge Road,</b> Bri., Public way, from 41 Mansfield Street to 283 North Harvard Street.					
<b>Conley Street,</b> Dor., Public way, from Tenean Street (the portion of Tenean Street, located on the easterly side of the State Highway near Lawley Street) to 944						1 - 73, 2 - 54 62 - 70 *Coolidge Road, Dor., Private way, from	22 22	1 2	9 9	4 4	02134 02134
William T. Morrissey Boulevard. <b>Note;</b> the portion of Conley Street, from 60 Tenean Street to Tenean Street (the portion of Tenean Street, located on the easterly						<ul> <li>872 Washington Street to approximately 148 feet northeasterly.</li> <li>Cooper Street, B.P., Public way, from 45 North Washington Street to 110 Salem</li> </ul>	17	4	3	7	02124
side of the State Highway near Lawley Street, is under the care, control and custody of the D.C.R.	16	10	3	7	02122	Street. Copeland Park, Rox., Public way, from 59 Copeland Street to approximately 126 feet	3	4	1	1	02113
<b>Conrad Street,</b> Dor., Public way, from 33 Sumner Street to approximately 226 feet northwesterly.	7	10	7	3	02125	southeasterly. *Copeland Place, Rox., Private way, from	12	4	7	10	02119
Conry Crescent, W.R., Public way, from 305 Pond Street to 14 Rockwood Street.	, 19	2	6	2	02123	69 Copeland Street to southeasterly. Copeland Street, Rox., Public way, from 75	12	4	7	10	02119
Constance Road, W.R., from 107 Baker Street to 124 Spring Street.	19	2	0	2	02150	Moreland Street to 260 Warren Street at Waverly Street. Odd Even	12 12	4	7 7	10 10	02119 02119
Public way, from 107 Baker Street to approximately 466 feet northeasterly. *Private way, from the end of the public way to 124 Spring Street.	20	16	6	6	02132	<b>Copenger Street,</b> Rox., Public way, from 27 Parker Hill Avenue to approximately 195 feet southwesterly.	12	8	8	10	02119
<b>Constitution Plaza,</b> Chsn., at 75 Constitution Road opposite Joiner Street.	2	1	1	1	02129	<b>Copley Square,</b> B.P., at the junction of Boylston Street, Dartmouth Street,	10	Ũ	Ũ	10	02120
<b>Constitution Road,</b> Chsn., Public way, from Chelsea Street to Warren Avenue (under the North Washington Street						Huntington Avenue, St. James Avenue and Trinity Place. Copley Street, Rox., W.R., Public way,	4	2	2	1	02116
Bridge). Constitution Road, Dor., Public way, from 47 Faunce Road to approximately 142 feet	2	1	1	1	02129	from opposite 158 School Street to approximately 138 feet northeast of Atherton Street.	11	4	6	2	02119
southeast of 19 Dania Street. Odd Even	18 18	4 1	4 4	7 7	02126 02126	<b>Coppens Square, Dor.</b> <b>Note;</b> see Reverend Francis X. Coppens Square.					

Wd	Prec	Dist	PWI	D Zip	Street	Wd	Prec	Dist	PWD	Zip
1	4	1	9	02128	<b>Cornell Street,</b> W.R., Public way, from 84 Colberg Avenue to 475 Poplar Street. 1 - 221, 2 - 220	18	10	5	6	02131
3	2	1	1	02113	222 - 358, 229 - 319 321 - 389, 360 - 400 395 - 401	20 20 20	9 8 2	5 5 5	6 6 6	02131 02131 02131
-					<b>Cornhill</b> , B.P., Public way, from Franklin Avenue to approximately 144 feet southeasterly.	3	6	1	1	02108
3	2	1	1	02113	<b>Cornwall Street,</b> W.R., Public way, from 364 Amory Street to 3251 Washington Street	11	6	6	2	02130
2	5	1	1	02129	Corona Street, Dor., Public way, from 51		Ū	U	-	02100
17	10	4	7	02124	Avenue.	15	5	4	3	02124
18	16	5	8	02136	Belnel Road to 9 Osceola Street.	18	5	5	8	02126
2	3	1	1	02129	Arlington Street to 119 Berkeley Street.	5	1	2	1	02116
2	3	1	1	02129	Arcadia Street to near 261 Westville Street. Odd	15 15	9 8	3	3	02122 02122
					*Costello Circle, S.B., Private way, from Crowley-Rogers Way to Crowley-Rogers		0	-	-	
21 21 21	12 10 8	9 9 9	4 4 4	02146 02146 02146	Costello Place, Dor.	6	1	2	5	02227
					Place. *Cottage Court, Rox., Private way, from			_		
2	2	1	1	02129	*Cottage Place, H.P., Private way, from 12		-			02125
20	10	6	6	02122	*Cottage Road, W.R., Private way, from					02136
20 20 20	12 12	6 6	6 6	02132 02132 02132	Cottage Street, E.B., Public way, from 118	20	15	0	0	02132
20 20	20 17	6 6	6 6	02132 02132	1 - 81 2 - 86	1 1	1 3	1 1	9 9	02128 02128
20	18	6	6	02132	*Cottage Street, S.B., Private way, from	1	2	1	9	02128
					Street.	7	5	2	5	02127
					<b>Cotting Street,</b> B.P., Public way, from Lomasney Way to approximately 225 feet northeasterly.	3	5	8	1	02114
20	2	5	6	02131	<b>Cotton Street,</b> W.R., Public way, from 46 Fairview Street to 109 Walter Street.	20	4	5	6	02131
		5	7	02126	*Cottrell Street, Dor., Private way, from 84 Mt. Vernon Street to the State Highway	7	o	2	2	02125
19	10	2	6	02131	Cotuit Street, W.R., Public way, from 416 Baker Street to Barnes Street between					
19	10	5	6	02131	Countryside Drive, Dor., Public way, from	20	17	6	6	02132
10	1	8	10	02120	opposite 1082 Morton Street to approximately 435 feet southwesterly.	17	14	3	7	02126
					<b>Court Square,</b> B.P., Public way, from opposite 17 Court Street around the Old City Hall Annex Building to 40 Court Street.	3	6	1	1	02108
	1 3 2 17 18 2 2 20 20 20 20 20 20 20 20	1       4         3       2         3       2         3       2         2       5         17       10         18       16         2       3         2       3         21       12         21       10         21       12         20       18         20       12         20       12         20       12         20       12         20       12         20       12         20       12         20       12         20       12         20       12         20       12         20       17         20       18         21       18         22       11         20       2         18       21         19       10         19       10	14132132125117104181652312312312212212018620176201862017620186201762018620175182151910519105	1419321132112511171047181658231123112112942211201866201266201766201866201766201866201766201866201766191056191056	3211 $02113$ 3211 $02113$ 2511 $02129$ 171047 $02124$ 181658 $02136$ 2311 $02129$ 2311 $02129$ 2311 $02129$ 2311 $02129$ 2211 $02129$ 2211 $02129$ 2211 $02129$ 2211 $02129$ 2211 $02129$ 21866 $02132$ 201266 $02132$ 201866 $02132$ 201866 $02132$ 201866 $02132$ 201866 $02132$ 201866 $02132$ 201866 $02132$ 201866 $02132$ 20256 $02131$ 182157 $02126$ 191056 $02131$	1       4       1       9       02128         1       4       1       9       02128         1       4       1       9       02128         3       2       1       1       02113         3       2       1       1       02113         3       2       1       1       02113         3       2       1       1       02113         2       5       1       1       02129         3       2       1       1       02129         17       10       4       7       02124         18       16       5       8       02136         2       3       1       1       02129         2       3       1       1       02129         2       3       1       1       02129         2       3       1       1       02129         2       3       1       1       02129         2       3       1       1       02129         2       1       1       02129       Corensation fore to opposite 378       Geneva Avenue to aposite 378	1       4       1       9       02128       Cornell Street, W.R. Public way, from 84 Colberg Avenue to 475 Poplar Street.       1         1       4       1       9       02128       Cornell Street, W.R. Public way, from 54 Cornell, B.P. Public way, from Franklin Avenue to approximately 144 feet southeasterly.       3         3       2       1       1       02113       Cornell Street, W.R. Public way, from Franklin Avenue to approximately 144 feet southeasterly.       3         2       5       1       1       02129       Cornal Street, Dor, Public way, from 145 Arlington Street to 2251 Washington Street.       11         18       16       5       8       02136       Cornado Road, H.P. Public way, from 145 Arlington Street to 119 Berkeley Street.       5         2       3       1       1       02129       Cortes Street, B.P. Public way, from 145 Arlington Street to 119 Berkeley Street.       5         2       3       1       1       02129       Cortage Court, Rox, Private way, from Torokey-Rogers Way to Crowley-Rogers       Way.       6         2       1       1       02129       Cottage Court, Rox, Private way, from 12 Warshow Street to southwesterly.       18         2       2       1       1       02129       Cottage Court, Rox, Private way, from 12 Warishow Street to southwesterly.       18	1       4       1       9       02128       Cornell Street, W.R. Public way, from 84 Colberg Avenue to 475 Poplar Street.       1	1       4       1       9       0212         1       4       1       9       0212         3       2       1       1       02113         3       2       1       1       02113         3       2       1       1       02113         3       2       1       1       02113         3       2       1       1       02113         3       2       1       1       02113         3       2       1       1       02113         4       7       02124       Cornall Street, W.R. Public way, from Fanklin Avenue to approximately 144 feet assuthastorly.       6         2       5       1       02129       Cornal Street, Dor., Public way, from 15         6       7       0214       Coronado Road, H.P. Public way, from 145         7       10       4       7       02129         11       02129       Coris Street, B.P., Public way, from 17         7       Arcana Street to onear 261 Westville Street.       15       8         2       3       1       02129       Coris Street, B.P., Public way, from 17       Arcana Street to 30 Julian Street.       15       8	1       4       1       9       02128       Cornell Street, W.R., Public way, from 84 Colberg Avenue 0 475 Poplar Street. 1:221, 2:20       18       10       5       6         3       2       1       1       02113       Cornell Street, W.R., Public way, from Franking       3       6       1       1         3       2       1       1       02113       Cornell Street, W.R., Public way, from Franking       3       6       1       1         2       5       1       1       02113       Corneal Street, W.R., Public way, from 7aking       3       6       1       1         2       5       1       1       02129       Corneal Street, D.R., Public way, from 18       3       6       1       1         3       1       1       02129       Corneal Street, D.R., Public way, from 14       5       5       8         18       16       5       8       02146       Correal Street, D.R., Public way, from 17       7       7       1       8       5       5       8       3       3       3       3       3       3       3       3       3       3       3       3       3       3       3       3       3       3       3

Street	Wd	Prec	Dist	PWI	D Zip	Street	Wd	Prec	Dist	PWD	Zip
<b>Court Street,</b> B.P., Public way, from 2 Tremont Street to 201 Washington Street.	3	6	1	1	02108	<b>Crawford Street,</b> Rox., Public way, from opposite 273 Walnut Avenue at Holworthy Street to 621 Warren Street.					
<b>Courthouse Way,</b> S.B., Public way, from Liberty Drive to 12 Northern Avenue.	6	1	2	5	02210	1 - 39, 2 - 38 40 - 88, 41 - 77	12 12	2 9	7 7	10 10	02121 02120
<b>Courtland Road,</b> Dor., Public way, from 544 Harvard Street to 619 Morton Street. 1 - 35 2 - 30	14 14	11 14	4	7 7	02126 02126	81 - 165, 90 - 166 <b>Creek Square,</b> B.P., Public way, from 54 Blackstone Street to 10 Marshall Street.	12 3	8 6	7 1	10 1	02121 02108
<b>Courtney Road,</b> W.R., from 90 Parklawn Road to southwest of 176 Russett Road. Public way, from 90 Parklawn Road to 176			·	·		Crehore Road, W.R., Public way, from opposite 106 Leland Road to 260 West Roxbury Parkway. Creighton Street, Rox., Public way, from	20	6	6	6	02167
Russett Road at the Boston and Brookline Boundary Line. *Private way, from 176 Russett Road to southwesterly.	20	19	6	6	02132	367 Centre Street to 66 Day Street. 1 - 39, 2 - 20 24 - 60 41 - 61	10 10 10	9 8 6	6 8 6	2 2 2	02130 02130 02130
<b>Coventry Street,</b> Rox., Public way, from 752 Columbus Avenue to 1031 Tremont Street.	9	4	7	10	02120	<b>Crescent Avenue,</b> Dor., Public way, from 938 Dorchester Avenue to 202 Sydney Street.	13	7	3	3	02125
Covington Street, S.B., Public way, from 1326 Columbia Road to 53 Thomas Park. Odd	7	3	2	5	02127	<b>Crescent Court,</b> B.P., Private way, from 274 Friend Street to southwesterly.	3	6	1	1	02114
Even Cowan Avenue, W.R., Private way, from Amoret Road to High View Avenue.	7 20	4	2	5 6	02127 02132	*Crescent Street, Chsn., Private way, from near 56 Roland Street to the Boston and Somerville Boundary Line (at the rear of 135 Cambridge Street).	2	7	1	1	02129
<b>Cowing Street,</b> W.R., from 156 La Grange Street to 4797 Washington Street. Public way, from 4797 Washington Street to						<b>Crest Street,</b> W.R., Public way, from 20 Kirk Street to approximately 208 feet southwest of 26 Whittemore Street.	20	12	6	6	02132
<ol> <li>Franclaire Drive.</li> <li>*Private way, from 1 Franclaire Drive to 156 La Grange Street.</li> </ol>	20	10	6	6	02132	<b>Cresthill Road,</b> Bri., Public way, from 190 Parsons Street to opposite 205 Parsons Street.	22	11	9	4	02135
<b>Cowper Street,</b> E.B., Public way, from near 116 Moore Street to approximately 200 feet northeast of 178 Wordsworth Street. 93 - 135, 94 - 136	1	11	1	9	02128	<b>Creston Park</b> , Rox., Public way, from opposite 11 Creston Street to approximately 144 feet northeasterly.	14	1	4	3	02121
<ul><li>137 - 185, 138 - 186</li><li>*Crab Alley, B.P., Private way, from 22 Batterymarch Street at 4 Liberty Square to</li></ul>	1	12	1	9	02128	<b>Creston Street,</b> Dor., Rox., Public way, from 342 Blue Hill Avenue to 5 Normandy Street.	14	1	4	3	02121
<ul> <li>S3 Broad Street.</li> <li>*Craft Place, W.R., Private way, from 47</li> </ul>	3	6	1	1	02109	*Crestview Road, W.R., Private way, from 60 Augustus Avenue to approximately 245	18	9	5	6	02131
Wenham Street to southeasterly. *Craftsman Street, Bri., Private way, from	19	7	6	10	02130	feet southeasterly. <b>Crestway Road,</b> E.B., Public way, from 113 Faywood Avenue to 150 Waldemar	18	9	5	6	02131
<ul><li>229 Brighton Avenue to 460 Cambridge Street.</li><li>*Craftson Way, Rox., Private way, from</li></ul>	21	4	9	4	02134	Avenue. Crestwood Park, Rox., Public way, from	1	14	1	9	02128
70 Jamaicaway to 75 South Huntington Avenue.	10	8	8	10	02130	opposite 135 Townsend Street to opposite 171 Townsend Street. Cricket Lane, W.R., Public way, from 2	12	2	7	10	02121
<b>Cragmere Terrace,</b> Dor., Public way, from 89 Gladeside Avenue to 40 Ridgeview Avenue.	18	4	4	7	02126	Ledgewood Road to 3 Ledgewood Road. Crispus Attucks Place, Rox., Public way,	20	20	6	6	02132
<b>Crandall Street,</b> W.R., Public way, from opposite 15 Augustus Avenue to opposite 29 Hillview Avenue.	18	9	5	6	02131	from opposite 2613 Washington Street near Juniper Terrace to opposite 2665 Washington.	9	5	7	10	02119
Crane Street, H.P., Public way, from opposite 86 Bradlee Street to approximately 280 feet northeasterly.	18	8	5	8	02136	Crockers Lane, W.R., Public way, from 9 Shaw Street to opposite 191 St. Theresa Avenue.	20	10	6	6	02132
<b>Cranmore Road,</b> H.P., Public way, from 127 Needham Road to 1080 Truman Parkway.	18	17	5	8	02136	<b>Crockett Avenue,</b> Dor., Public way, from 565 Gallivan Boulevard to 51 Hill Top Street.	16	12	3	7	02124
<b>Cranston Street,</b> W.R., Public way, from 5 Sheridan Street to 53 Sheridan Street.	19	1	6	6	02130	<b>Croftland Avenue,</b> Dor., Public way, from 48 Alicia Road to 892 Washington Street.	17	4	3	7	02124

Street	Wd	Prec	Dist	PWI	D Zip	Street	Wd	Prec	Dist	PWD	Zip
<b>Cromwell Road,</b> H.P., from 463 Huntington Avenue to 17 Park Street.						<b>Crystal Place,</b> Chsn., Private way, from 20 Mead Street to northwesterly.	2	6	1	1	02129
Public way, from 463 Huntington Avenue to approximately 260 feet northwesterly. Private way, from the end of the public way						<b>Cufflin Street,</b> Bri., Public way, from 135 Nonantum Street to 134 Tremont Street.	22	4	9	4	02135
to 674 Metropolitan Avenue and after an interval, from 22 Laval Street to 17 Park Street. 1 - 35, 2 - 34	18	14	5	8	02136	<b>Culbert Street,</b> Dor., Public way, from near 11 Woodhaven Street to approximately 369 feet northwesterly.	18	3	5	7	02126
36 - 68, 37 - 69	18	15	5	8	02130	Cumberland Street, B.P., Public way, from					
*Crosby Square, W.R., Private way, from 64 Everett Street to the M.B.T.A. Railroad.	19	6	6	2	02130	192 Huntington Avenue to approximately 266 feet southeast of 136 St. Botolph Street at the M.B.T.A. Railroad.	4	5	7	1	02115
*Cross Road, W.R., Private way, from between 12 and 28 Bungalow Road to 65 Overland Road.	20	15	6	6	02132	<b>Cummings Road,</b> Bri., Public way, from 1670 Commonwealth Avenue to 64 Corey Road.	21	12	9	4	02146
<b>Cross Street,</b> B.P., Public way, from 117 Atlantic Avenue to 45 North Washington Street at Cooper Street.						*Cummings Street, Rox., Private way, from 160 Southampton Street to opposite					
1 - 119, 28 - 116	3	3	1	1	02113	70 South Bay Avenue.	8	2	2	10	02215
2 - 24	3	4	1	1	02113	Cummins Highway, Dor., W.R., Public					
120 - 156, 123 - 151 Cross Street, Chsn., Public way, from 20	3	1	1	1	02113	way, from opposite 530 River Street at Mattapan Square to 4228 Washington Street.					
Bartlett Street to 41 High Street.	2	3	1	1	02129	1 - 257, 88 - 244	19	10	5	2/6	02131
Cross Street, H.P., Public way, from 128						2 - 82	19	13	5	2/6	02131
Readville Street to approximately 150 feet southeasterly.	18	20	5	8	02136	254 - 544 281 - 499	18 18	7 8	5 5	2/6 7/8	02131 02131
•	10		U	Ũ	02100	505 - 531	18	6	5	7/8	02131
<b>Crossland Place,</b> Bri., Private way, from 36 Winship Street to southeasterly.	22	3	9	4	02135	533 - 659	18	6	5	7/8	02126
<b>Crossman Street,</b> Dor., Public way, from 72 Babson Street to 243 West Selden		-				548 - 870, 663 - 807 817 - 915, 876 - 934	18 18	21 4	5 4	7/8 7/8	02126 02126
Street.	18	2	4	7	02126	<b>Cumston Place,</b> B.P., Public way, from 7 Cumston Street to 460 Shawmut Avenue.	9	2	7	10	02118
Crosstown Avenue, Dedham, W.R., from opposite 2598 Centre Street to 216 Stimson Street.						<b>Cumston Street,</b> B.P., Public way, from near 22 Rutland Street to opposite 78 West Concord Street.	9	2	7	10	02118
Public way, from 216 Stimson Street to the Boston and Dedham Boundary Line then after an interval, from 141 Salman Street to Vogel Street.						<b>Cunard Street,</b> Rox., Public way, from 776 Columbus Avenue to 1053 Tremont Street.	9	-	, 7	10	02120
*Private way, from the Boston and Dedham Boundary Line to 141 Salman Street and then after an interval, from Vogel Street to						<b>Cunard Way,</b> E.B., Public way, from opposite 27 Havre Street to London Street					
opposite 2598 Centre Street.	20	15	6	6	02132	between Maverick Street and Sumner Street.	1	4	1	9	02128
Crowell Street, Dor., Public way, from 97 Evans Street to 278 Norfolk Street.	17	10	4	7	02124	<b>Cunningham Street,</b> Dor., Public way, from 55 Hartford Street to 180 Howard Avenue.					
*Crowley-Rogers Way, S.B., Private way, from B Street between Gold Street and Silver Street opposite West Fourth Street to						1 - 21, 2 - 40 23 - 39	13 13	4 1	7 7	3 3	02125 02125
opposite 221 D Street. 1 - 38 40 - 70	6	1 2	2 2	5 5	02127 02127	<b>Curlew Street,</b> W.R., Private way, from 116 Maplewood Street to southwesterly.	20	10	6	6	02132
<b>Crown Path</b> , Dor., Public way, from 75 Claybourne Street to 420 Washington	0	2	2	5	02127	*Curley Street, W.R., Private way, from 596 American Legion Highway to 89 Paine		_	_	_	
Street.	17	1	4	3	02124	Street.	18	7	5	2	02131
<b>Crown Street,</b> H.P., Public way, from 45 Birchcroft Road to Trelawney Street between and opposite Laurel Avenue and	10		_	0	00107	*Currier Street, Dor., Private way, from 65 Itasca Street to Kennebec Street at the New Cavalry Cemetery.	18	3	5	7	02126
Orchard Street. *Crown Point Drive, H.P., Private way,	18	6	5	8	02126	<b>Curtis Street,</b> E.B., Public way, from 516 Bennington Street to 9 Chaucer Street and after an interval, from the northwesterly					
from Margaretta Drive to Margaretta Drive.	18	23	5	8	02136	side of the William F. McClellan Highway to near 570 Chelsea Street.	1	11	1	1	02128
*Croydon Street, Dor., Private way, from 255 Itasca Street to near 110 Livermore Street.	18	21	5	7	02126						
						I					

Street	Wd	Prec	Dist	PW	D Zip	Street	Wd	Prec	Dist	PWD	Zip
<b>Cushing Avenue,</b> Dor., Public way, from opposite 572 Columbia Road to 45 Sawyer Avenue.	10	-	_			<b>Cutler Court,</b> S.B., Public way, from 657 East Fifth Street to approximately 125 feet southerly.	6	6	2	5	02127
1 - 65, 2 - 56 58 - 110, 69 - 77 95 - 139, 114 - 140	13 13 13	5 6 9	3 3	3 3 3	02125 02125 02125	<b>Cutter Road,</b> W.R., Public way, from 333 Baker Street to 10 Dow Road.	20	5	6	6	02132
Cushman Road, Bri., from 38 Glencoe Street to southeast of 81 Dustin Street.						<b>Cygnet Street,</b> Bri., Public way, from 50 Antwerp Street to 49 Litchfield Street.	22	5	9	4	02135
Public way, from 38 Glencoe Street to 82 Dustin Street. *Private way, from 81 Dustin Street to southeasterly.						*Cypher Street, S.B., Private way, from E Street between Fargo Street and West First Street to the South Boston Haul Road.	6	1	2	5	02127
1 - 51, 2 - 68 Southeast of Dustin Street.	22 21	6 6	9 9	4 4	02135 02135	*Cypress Road, Bri., Private way, from opposite 237 Market Street to approximately 205 feet southeasterly.	22	6	9	4	02135
<b>Custer Street,</b> W.R., Public way, from 186 Arborway to 61 South Street.						<b>Cypress Street,</b> W.R., Public way, from 130	22	0	9	4	02155
1 - 53	19 11	9 9	6 6	2	02130 02130	Baker Street to 200 Spring Street.	20	16	6	6	02132
2 - 58 Custom House Street, B.P., Public way, from 64 Broad Street to near 31 India Street.	3	6	0	2	02130	<b>Cypress Terrace,</b> W.R., Public way, from 18 Cypress Street to approximately 280 feet southerly.	20	16	6	6	02132
*Cuthbert Road, W.R., Private way, from opposite 201 Bellevue Street to approximately 206 feet northeasterly.	20	14	6	6	02132						



D storest, SR, Public way, from 436 Darketser, Variant b Arrhen Arcenae and Scipper Darketser, Variant b Arrhen Arcenae and Association and Scipper Darketser, Variant b Arrhen Arcenae and Association and Scipper Darketser, Variant Science 1, 19, 19, 19, 19, 19, 19, 19, 19, 19,	Street	Wd	Prec	Dist	PW	D Zip	Street	Wd	Prec	Dist	PWD	Zip	
199 - 10063250217256 - 250, 117 - 24961250210Dabery Street, Rox, Public way, from1217100211Dack Street, Rox, Public way, from 1541317302125Prover, Low, Public way, from 144131885302146Phates Street, Rox, Public way, from 144131885302126Phates Street, Rox, Public way, from 144131554302124Phates Street, Rox, Public way, from 321554302124Phates Street, Rox, Public way, from 32166122Obston Street, Dor, Public way, from 3216162202130Phates Street, Rox, Public way, from 321554302124Dates Street, Rox, Public way, from 3216184702166Phates Street, Rox, Public way, from 321814702166Dates Street, Rox, Public way, from 321814702126Date Street, Rox, Public way, from 1531825802131Date Street, Rox, Public way, from 1541317302126Date Street, Rox, Public way, from 1541317302126Date Street, Rox, Public way, from 1541317302126Date Street, Rox, Public way, from 15413	Dorchester Avenue to Northern Avenue and Seaport Boulevard. 1 - 113, 2 - 94	7					Folsom Street and Jackson Street at the M.B.T.A. Railroad to the Boston and Milton Boundary Line.						
$226 \cdot 303 \cdot 317 \cdot 499$ $6$ $1$ $2$ $5$ $0217$ Dahen Street, Rox, Public way, from $12$ $1$ $7$ $0$ $02110$ Dains Street, Rox, Public way, from $12$ $1$ $7$ $3$ $02126$ Dane Street, Rox, Public way, from $13$ $1$ $7$ $3$ $02126$ Dains Street, Dr. Public way, from $18$ $18$ $8$ $5$ $3$ $02126$ Dains Street, Dr. Public way, from $18$ $18$ $8$ $5$ $3$ $02126$ Dains Street, Dr. Public way, from $17$ $1$ $4$ $3$ $02124$ $20 \cdot 150$ $17$ $1$ $4$ $3$ $02124$ $30 \cdot 120$ $17$ $2$ $4$ $3$ $02124$ $30 \cdot 120$ $10$ $12$ $17$ $1$ $4$ $3$ $02124$ $30 \cdot 120$ $10$ $12$ $17$ $1$ $4$ $3$ $02124$ $30 \cdot 120$ $10$ $12$ $17$ $1$ $4$ $3$ $02124$ $30 \cdot 120$ $10$ $12$ $17$ $1$ $4$ $3$ $02124$ $30 \cdot 120$ $10$ $10$ $21$ $17$ <													
John Model Signation       0       1       2       3       0.210         from mear and opposite 50 Data Avenue (o Panel Street, Rox, Public way, from 25 Brookhofd Street to 36 Regard Street.       13       1       7       0       0.211         Drack Street, Rox, Public way, from 25 Brookhofd Street to 18 Key, Private way, from 141 Hyde Park Avenue to the MBTA. Raitmad.       18       18       5       3       0.215         Phace Street, Rox, Public way, from 421 Genera Avenue to 74       18       18       5       3       0.214         Phack Street, Rox, Public way, from 427 Genera Avenue to 74       9       4       7       0.2124         Data Street, Dor, Public way, from 427 Genera Avenue to 37 Washington Street 1 - 25 - 18       17       1       4       3       0.2124         Data Street, Dor, Public way, from 427 Genera Avenue to 37 Washington Street 1 - 12 - 2 - 18       18       2       5       8       0.2124         Data Street, Dor, Public way, from 30 Hydra S				2				10	17	5	0	02150	
Dohony Street, Rox, Public way, from 25         I <thi< th=""> <thi< th=""> <thi< th="">         I</thi<></thi<></thi<>	351 - 463, 352 - 464	6	1			02210							
Date Street, Rox, Public way, from 25         Collage Road to opposite 20 Linder Road.         20         15         6         0         0         0           **Proof Market Bulle Quark Street.         11         7         3         02125         Collage Road to opposite 20 Linder Road.         20         15         6         8         0         0           **Proof Market Bulle Way. From 213         Washington Street.         18         18         5         3         02124           Dakon Street, Rox, Protice way. from 213         17         1         4         3         02124           Dakon Street, Ior, Protike way, from 427         7         1         4         3         02124           Dakon Street, Nor, Private way, from 427         7         1         4         3         02124           Dakon Street, Nor, Public way, from 427         7         1         2         4         3         02124           Dake Street, Nor, Public way, from 427         7         1         2         4         3         02124           Dake Street, Nor, Public way, from 427         7         1         2         2         5         8         02134           Dake Street, Nor, Public way, from 427         7         1         2		12	1	7	10	02119	22 Easton Avenue.	18	18	5	8	02136	
**Dacy Street, H.P., Private way, from 1441       High Lark Accurace to the M.B.T.A.       18       18       5       3       0.2126         **Dack Street, Rox, Public way, from 2131       Washington Street, O.W. Public way, from 427       Genesy Street, Street, Rox, Public way, from 427       Image Street,		13	1	7	3	02125	Cottage Road to opposite 20 Linden Road.	20	15	6	8	02132	
Railroad.18185302136Particle Street, S.B., Privale Way, From Burder Street, R.C., Public way, from 427 General Average 0.57 Nucleum $20 - 15^{-0}$ 6125502119Didots Street, N.C., Public way, from 427 General Average 0.57 Nucleum $20 - 15^{-0}$ 71430212402115 $20 - 15^{-0}$ 1086125502119Didots Street, N.C., Public way, from $20 - 15^{-0}$ 714302124 $20 - 15^{-0}$ 1086202130Dide Street, J.P., Public way, from $27^{-0}$ Microbic Max fro	*Dacy Street, H.P., Private way, from 1441		-		-		George Street to 280 Wood Avenue.	18	6	5	8	02126	
$^{6}$ Dake Street, Rox., Public way, from 2131 Washington Street947802119Dickets Street, Dor., Public way, from 427 ( $21 \times 2^{-150}$ )1714302124 $^{10}$ Dakota Terrace, Dor., Private way, from 101 Dakota Street and Particle Way, from 427 ( $21 \times 1^{-1}$ )1714302124 $^{10}$ Dakota Terrace, Dor., Private way, from 101 Dakota Street and Particle Way, from 427 ( $21 \times 1^{-1}$ )1724302124 $^{10}$ Dakota Street, Cor., Public way, from 427 ( $21 \times 1^{-1}$ )1724302124 $^{10}$ Dakota Street, Dor., Public way, from 301 Warren Street, Dor., Public way, from 301 Warren Street, Dor., Public way, from 301 Warren Street, Dor., Public way, from 101 2 - 4 31822802131 ( $21 \times 1^{-1}$ )18144702126 ( $21 \times 1^{-1}$ )Dake Street, Rox., Public way, from 301 Warren Street, Dor., Public way, from 301 Warren Street, Dor., Public way, from 102 12 - 441317302125Daini Piece, Rox, Public way, from 153 Howard Avenue to approximately 0 190 feet northwester 10, 2 - 10 (2119 12 - 401317302125Daint Piece, Lor., Public way, from 153 Howard Avenue to approximately 0 190 feet northwester 10, 2 - 40182201825802130 02130Daint Meter, Lor., Public way, from 166 Dolyton Street, Dor., Public way, from 153 Howard Avenue to opposite 30 (Allan Need) to 30 11 - 5, 20 - 5171020119 2 - 10		18	18	5	3	02136		6	1	2	5	02210	
Dakota Street, Dor., Public way, from 427 Geneval Avenue to 378 Washington Street.       17       1       4       3       02124 from 76 Boylston Street to 99 Wyman Street.       19       4       6       2       02130 $^{12}$ 22, $^{21}$ 18       21       17       2       4       3       02124       15       5       4       3       02124 $^{20}$ 150       17       2       4       3       02124       Dake Street, Parket way, from 55       18       4       4       7       02126         Dake Street, HP, WR, Pablic way, from 47       17       7       2       3       02131       15       5       16       16       18       4       4       7       02126         Dake Street, NP, Public way, from 30       18       2       5       8       02131       18       1       4       7       02126         Dake Street, NP, Public way, from 30       18       2       5       8       02131       18       14       7       02126         Dake Street, NP, Public way, from 30       18       2       5       8       0214       8       1       2       02116         1.2       1.3       1       7       3       02125	2131 Washington Street to 40 Williams	0	4	7	0	02110	Dane Street, W.R., Public way, from 32		8				
0 clock Avenue to 3 yo Mashington Survet.       17       1       4       3       02124         1       2.5       15       5       4       3       02124         20       15       5       4       3       02124         20       15       5       4       3       02124         20       16       7       2       4       3       02124         **Date Street, H.P., W.R., Public way, from 427       7       2       4       3       02124         Date Street, H.P., W.R., Public way, from 301       18       9       5       8       02131         Poplar Street, Rox., Public way, from 301       18       9       5       8       02131         Varent Street to opposite 2603 Washington Street.       12       7       10       02119         1       1.5       7       10       02119       18       18       19       5         2.48       12       5       7       10       02119       18       17       3       02125         Date Street, Rox., Public way, from 192       12       7       10       02119       18       17       3       02125         11       13	Dakota Street, Dor., Public way, from 427	9	4	/	8	02119							
20-1501554302124 $39-149$ 1724302124*Dania Street, Dor, Private way, from 101 Dakota Street, Nor, Public way, from opposite Poplar Street, Nor, Public way, from Odd1724302124*In24302124InIn444702126Date Street, Nor, Public way, from Odd Even18225802131Omnie Street, Port, Public way, from opposite 2093 Washington Street.In1822802131Date Street, Nor, Public way, from Tr. 101, 50-7412171002119Onit Street, Nor, Public way, from opposite 34 Manner Street, Dor, Public way, from 		17	1	4	3	02124		19	4	6	2	02130	
39 - 149       17       2       4       3       02124       Cookson Farrace to 55 Faunce Road.       18       4       7       02126         *Daketa Terrace, Dor., Private vay, from 101 Dakon Street to southeasterly.       17       2       4       3       02124       15       -14       15       -14       15       -14       7       02126         Date Street, HP, WR, Public way, from 427 Metropolita Avenue to opposite 2603 Washington Street.       18       22       5       8       02131         Date Street, Rox., Public way, from Street.       18       9       5       8       02119       Danie Terrace, Dor., Public way, from opposite 15 Dizte Zoad to approximately 18       18       14       4       7       02126         Daile Street, Rox., Public way, from opposite 13 Diates, Rox, Public way, from 128       12       7       10       02119       Daniel Meester Square, B.P., at the junction of High Street and Street.       18       19       5       8       02126         Dalkeith Street, Nor., Public way, from 106 Boylston Street to approximately 90 feet mothwest of Bafour Street.       13       1       7       3       02125         Daltrymple Mark Street, Nor., Public way, from 16 Boylston Street to approximately 90 feet mothwest of Bafour Street to approximately 90 feet mothwest of Bafour Street to aproposite 41       13       1							Dania Street, Dor., Public way, from 55						
101 Dakota Street, southeasterly.       17       2       4       3       02124         Dale Street, H.P., W.R., Public way, from 427 Metropolitan Avenue to opposite 479 Poplar Street.       18       22       5       8       02131         Dale Street, Rox, Public way, from 301 Warren Street to opposite 2693 Washington Street.       18       22       5       8       02131         1       -4       2       1       7       10       02119         28       12       1       7       10       02119         248       12       5       7       10       02119         1.1-13       9       5       7       10       02119         1.1       13       1       7       3       02125         Dalin Place, Rox, Public way, from 153       13       1       7       3       02125         Dalin Street, D, Public way, from 154       13       1       7       3       02125         Dalin Street, NR, Public way, from 153       13       1       7       3       02125         Dalin Street, D, Public way, from 154       13       1       7       3       02125         Dalin Street, P., Public way, from 154       13       1       7       <		17	2	4	3	02124	Cookson Terrace to 55 Faunce Road. 2 - 14						
Date Street, H.P., W.K., Public way, from 427 Merron Methods Street, Rox., Public way, from 301 Warens Nicet to opposite 32693 Washington Street.Dania Street to approximately 110 feet northwesterly.Dania Street to approximately 110 feet northwesterly.Dania Street to approximately 110 feet northwesterly. $1 - 9$ $2 - 48$ $12 - 5 - 7 10 0 211912 - 14012 - 7 - 10 0 211912 - 7412 - 5 - 7 10 0 211912 - 140Daniel Court, H.P., Public way, from 36 (Marce Square, B.P., at thejunction of High Street and Summer Street.3 - 6/8 - 1 - 2 - 02110Dalie Picee, Rox., Public way, fromopposite 13 Julian Street to approximately 910 - 22 - 14011 - 2 - 7 - 10 - 0211911 - 13 - 9 - 5 - 7 - 10 - 0211910 - 22119Daniel Metoter Square, B.P., at thejunction of High Street and Summer Street.3 - 6/8 - 1 - 2 - 02110Dalie Picee, Rox., Public way, fromopposite 13 Julian Street to approximately 90 feetnorthwesterly.13 - 1 - 7 - 3 - 021250 - 02132Dalton Street, Dor, Public way, from 153Howard Avenue to approximately 90 feetnorthwesterly.13 - 1 - 7 - 3 - 021250 - 02132Dalton Street, Rox., Public way, fromopposite 34 Halyoiston Street to 15 Relevant Street to 38 Resselerin Road.1 - 1 - 31 - 4 - 5 - 7 - 1 - 021152 - 2 - 1 - 02119Dalto Street, Dor, Public way, from 430(Learway Street.4 - 5 - 7 - 1 - 021152 - 1 - 02115Dark Street, Sox, Public way, from 53(Learway Street.4 - 5 - 7 - 1 - 02115Dark Street, Rox, Public way, from 50 - 200 + 1 - 1 - 2 - 1 - 021154 - 5 - 7 - 1 - 02115Dark Street, Sox, Public way, from 50 - 200 + 1 - 1 - 3 - 3 - 021221 - 1 - $		17	2	4	3	02124	15 - 51, 16 - 36	18	1	4	7	02126	
	427 Metropolitan Avenue to opposite 479						Dania Street to approximately 110 feet	18	1	4	7	02126	
DateStreet, Rox., Public way, from 301 Waren Street.Daniel Webster Square, B.P., at the junction of High Street and Summer Street.3 $6/8$ 1201-9 2 - 4812571002119117 - 101, 50 - 74123710021191111399571002119128 - 14011271002119128 - 14011271002119128 - 14011271002119128 - 14011271002119128 - 14011271002119128 - 1401127100211913173021251415131731616571021151-31462021301-3145712-804681 - 512-80461 - 15, 2-1616731 - 15, 2-1616731 - 15, 2-1616731 - 15, 2-1616731 - 15, 2-1616731 - 15, 2-1616731 - 15, 2-1616731 - 15, 2-1616731 - 15, 2-161673 <trr>1 - 15, 2-16<t< td=""><td>Odd Even</td><td></td><td></td><td></td><td></td><td></td><td>opposite 15 Dietz Road to approximately</td><td>18</td><td>19</td><td>5</td><td>8</td><td>02136</td></t<></trr>	Odd Even						opposite 15 Dietz Road to approximately	18	19	5	8	02136	
2 - 4812571002119Damy Road, H.P., from 127 Readville Street to 50 Sanford Street.17 - 101, 50 - 741237100211911 - 1399571002119128 - 14011271002119Dalin Place, Rox, Public way, from opposite 13 Julian Street to approximately 190 feet northwesteriy.1317302125Dalkeith Street, Dor, Public way, from 	Warren Street to opposite 2693 Washington Street.			_			Daniel Webster Square, B.P., at the	3	6/8	1	2	02110	
17. 101, 50 - 74 111 - 13912371002119 02119Street to 50 Sanford Street. Public way, from 7 Reynold Road to opposite 36 Vallaro Road.Street to 30 Sanford Street. Public way, from 7 Reynold Road to opposite 36 Vallaro Road.Street to 30 Sanford Street. Public way, from 7 Reynold Road and after an interval, from 36 Vallaro Road to 50 Sanford Street.Is 205802136Dalkeith Street, Dor, Public way, from 153 Howard Avenue to approximately 90 feet northwest of Balfour Street.1317302125Dalton Street, Rox., Public way, from 166 Boylston Street to 17 Egleston Street.1146202130Dalton Street, Rox, Public way, from ooposite 941 Boylston Street to nora 60 Clearway Street.1317302125Darlymple Street, Nor, Public way, from 89 King Street 103 Roselerin Road.457102115 $2 - 80$ Darling Street, Rox, from opposite 41 Calumet Street to $2 - 9 - 32$ 81002120Daly Street, Dor, Public way, from 89 King Street 13 Roselerin Road.1653702122 $1 - 7 - 3 - 7 - 02122$ Darling Street, Dor, Public way, from 436 $1 - 1 - 2 - 16$ 18195802136Damom Place, H.P., Public way, from approximately 81 feet northeasterly.18195802132Darling Street, S.B., Public way, from 436 Dorchester Avenue to opposite 32 Cld18195802132Darling Street, S.B., Public way, from approximately 81 feet northeasterly.18<							Danny Road, H.P., from 127 Readville						
111 - 159 128 - 1409 113 27 101002119 02119 <b>Dalin Place</b> , Rox., Public way, from opposite 13 Julian Street to approximately 190 feet northwesterly.1317302125 <b>Dalkeith Street</b> , Dor., Public way, from 106 Boylston Street.1317302125 <b>Daltymple Street</b> , W.R., Public way, from opposite 36 Boylston Street to 17 Egleston Street.1317302125 <b>Dalton Street</b> , Nox., Public way, from opposite 36 Boylston Street to near 60 Clearway Street.1317302125 <b>Dalty Street</b> , Dor., Public way, from opposite 34 Boylston Street to a ear 60 Clearway Street.1146202130 <b>Daly Street</b> , Dor., Public way, from opposite 35 Readville Street to approximately 81 feet northeasterly.1653702122 <b>Danneel Street</b> , S.B., Public way, from opposite 35 Readville Street to approximately 81 feet northeasterly.18195802136 <b>Danneel Street</b> , Apublic way, from opposite 35 Readville Street to approximately 81 feet northeasterly.18195802120 <b>Danneel Street</b> , Approximately 20 of 20 di18195802136 <b>Darimeth Street</b> , Approximately 21 feet northeasterly.18195802136 <b>Darimeth Street</b> , Approximately 23 Cild18195802136 <b>Darimeth Street</b> , Approximately 23 Cild1754702112 <b>Darimeth Street</b> , A													
In the problemIn th							opposite 36 Vallaro Road.						
Dalkeith Street, Dor., Public way, from 166 Boylston Street.1317302125Darymple Street, W.R., Public way, from 166 Boylston Street to 17 Egleston Street.1146202130Dalton Street, Rox., Public way, from opposite 941 Boylston Street to near 60 Clearway Street.1146202130Dalton Street, P41 Boylston Street to near 60 Clearway Street.11457102115 021152 - 804681002115 02199Daly Street, Dor., Public way, from opposite 941 Boylston Street to aper Ximaely 81 (1 - 15, 2 - 16) 17 - 53, 20 - 52457102115 02122Damon Place, H.P., Public way, from opposite 35 Readville Street to approximately 81 feet northeasterly.18195802136Dammel Street, S.B., Public way, from opposite 322 Old18195802136Dartmoth Place, B.P., Public way, from opposite 323 Old18195802136	Dalin Place, Rox., Public way, from opposite 13 Julian Street to approximately						*Private way, from 127 Readville Street to opposite 7 Reynold Road and after an interval, from 36 Vallaro Road to 50	10	20	_	0	00106	
Howard Avenue to approximately 90 feet northwest of Balfour Street.1317302125Darymple Street, W.R., Public way, from 166 Boylston Street.1146202130Datton Street, Rox., Public way, from opposite 941 Boylston Street.1146202130Datton Street, Rox., Public way, from opposite 941 Boylston Street to near 60 Clearway Street.1317302125Datymple Street, Rox., Public way, from opposite 33 7-9457102115 	190 feet northwesterly.	13	1	7	3	02125		18	20	5	8	02136	
Darymple Street, W.R., Public way, from 166 Boylston Street, N.R., Public way, from opposite 941 Boylston Street to near 60 Clearway Street.1146202130Datton Street, Rox., Public way, from opposite 941 Boylston Street to 2 = 80 33 - 79102115 4202115 2 = 1020146602132Datymple Street, Number of the street to Clearway Street.114620211002115 2 = 1002115 2 = 100211602120 2 = 1002120 2 = 1010481002120 2 = 10 <th char<<="" td=""><td>Howard Avenue to approximately 90 feet</td><td>13</td><td>1</td><td>7</td><td>3</td><td>02125</td><td>opposite 38 Brookford Street to 38 Dewey</td><td>13</td><td>1</td><td>7</td><td>3</td><td>02125</td></th>	<td>Howard Avenue to approximately 90 feet</td> <td>13</td> <td>1</td> <td>7</td> <td>3</td> <td>02125</td> <td>opposite 38 Brookford Street to 38 Dewey</td> <td>13</td> <td>1</td> <td>7</td> <td>3</td> <td>02125</td>	Howard Avenue to approximately 90 feet	13	1	7	3	02125	opposite 38 Brookford Street to 38 Dewey	13	1	7	3	02125
166 Boylston Street to 17 Egleston Street.1146202130140 Bellevue Street to 53 Wren Street.20146602132Dalton Street, Rox., Public way, from opposite 941 Boylston Street to near 60 Clearway Street.1462021151-31 2 - 80 3 - 79457102115 402115 422102115 02199Daly Street, Dor., Public way, from 89 King Street to 38 Roselerin Road		15	1	,	5	02125		-			-		
Calumet Street, Roll, Faine Hay, From opposite 941 Boylston Street to near 60 Clearway Street.Calumet Street at Pequot Street to opposite 125 Parker Hill Avenue.1 - 314571021152 - 8046810211533 - 79422102199Daly Street, Dor., Public way, from 89 King Street to 38 Rosselerin Road.Image: Height and the street to as a street to as Rosselerin Road.Image: Height and the street to as Rosselerin Road.1 - 15, 2 - 16165370212217 - 53, 20 - 521673702122Damon Place, H.P., Public way, from opposite 35Readville Street to approximately 81 feet northeasterly.Image: Height and the street to approximately 81 feet northeasterly.Image: Height and the street to approximately 81 feet northeasterly.Image: Height and the street to approximately 473 feet northeasterly. <thimage: and="" height="" str<="" td="" the=""><td></td><td>11</td><td>4</td><td>6</td><td>2</td><td>02130</td><td>140 Bellevue Street to 53 Wren Street.</td><td>20</td><td>14</td><td>6</td><td>6</td><td>02132</td></thimage:>		11	4	6	2	02130	140 Bellevue Street to 53 Wren Street.	20	14	6	6	02132	
2 - 80 $4 - 6 - 8 - 1 - 02115$ $at Pequot Street to 141 Hillside Street.33 - 794 - 2 - 2 - 1 - 02199at Pequot Street to 141 Hillside Street.Daly Street, Dor., Public way, from 89 King4 - 2 - 2 - 1 - 02199at Pequot Street to 141 Hillside Street.Street to 38 Rosselerin Road.1 - 41, 2 - 4010 - 3 - 8 - 10 - 021201 - 15, 2 - 1616 - 5 - 3 - 7 - 0212216 - 7 - 3 - 7 - 0212217 - 53, 20 - 5216 - 7 - 3 - 7 - 0212251 - 7910 - 4 - 8 - 8 - 10 - 02120Damon Place, H.P., Public way, from opposite 35 Readville Street to approximately 81 feet northeasterly.18 - 19 - 5 - 8 - 0213602136Damrell Street, S.B., Public way, from 436 Dorchester Avenue to opposite 232 Old18 - 19 - 5 - 8 - 0213602136 - 3 - 7 - 02124Dartmouth Place, B.P., Public way, from 436 Dorchester Avenue to opposite 232 Old4 - 1 - 2 - 1 - 02116$	opposite 941 Boylston Street to near 60						Calumet Street at Pequot Street to opposite 125 Parker Hill Avenue.						
33 - 79 $4$ $2$ $2$ $1$ $02199$ <b>Daly Street</b> , Dor., Public way, from 89 King Street to 38 Rosselerin Road. $1 - 15, 2 - 16$ $17 - 53, 20 - 52$ $16$ $5$ $3$ $7$ $02122$ $16$ $7$ $3$ $7$ $02122$ $16$ $1 - 41, 2 - 40$ $46 - 80$ $10$ $3$ $8$ $10$ $02120$ $46 - 80$ <b>Damon Place,</b> H.P., Public way, from opposite 35 Readville Street to approximately 81 feet northeasterly. $18$ $19$ $5$ $8$ $02120$ <b>Damrell Street</b> , S.B., Public way, from 436 Dorchester Avenue to opposite 232 Old $18$ $19$ $5$ $8$ $02120$ <b>Dartmouth Place,</b> B.P., Public way, from $4$ $1$ $2$ $1$ $02120$ $4$ $1$ $2$ $1$ $02120$ $5$ $10$ $12$ $10$ $3$ $8$ $10$ $02120$ $16$ $7$ $3$ $7$ $02122$ $17$ $5$ $4$ $7$ $02120$ $17$ $5$ $4$ $7$ $02124$ $18$ $19$ $5$ $8$ $02136$ $10$ $17$ $5$ $4$ $7$ $02124$ $12$ $12$ $12$ $12$ $12$ $12$ $12$ $12$ $12$ $12$ $12$ $12$ $12$ $12$ $12$ $13$ $12$ $12$ $12$ $12$ $12$ $12$ $13$ $12$ $12$ $12$ $12$ $12$ $12$ $12$ $13$ $12$ $12$ $12$ $12$ <td></td>													
Street to $38$ Rosselerin Road. $1 - 15, 2 - 16$ $16$ $5$ $3$ $7$ $02122$ $17 - 53, 20 - 52$ $16$ $7$ $3$ $7$ $02122$ Damon Place, H.P., Public way, from opposite $35$ Readville Street to approximately $81$ feet northeasterly. $18$ $19$ $5$ $8$ $02136$ Darlington Street, Dor., Public way, from opposite 100 Norfolk Street to opposite 91 Southern Avenue. $17$ $5$ $4$ $7$ $02120$ Darlington Street, Dor., Public way, from opposite 100 Norfolk Street to opposite 91 Southern Avenue. $17$ $5$ $4$ $7$ $02120$ Darlington Street, Dor., Public way, from opposite 100 Norfolk Street to approximately $81$ $65$ $Darlington Street, Dor., Public way, fromopposite 100 Norfolk Street to approximately 473feet northeasterly.4121021120Darlington Street, Dor., Public way, fromopposite 100 Norfolk Street to approximately 473feet northeasterly.4121021120Darlington Street, Dor., Public way, fromopposite 100 Norfolk Street to approximately 473feet northeasterly.412102116$							*Private way, from 144 Hillside Street to						
$\begin{array}{c ccccccccccccccccccccccccccccccccccc$	Daly Street, Dor., Public way, from 89 King												
Damon Place, H.P., Public way, from opposite 35 Readville Street to approximately 81 feet northeasterly.18 19 5 8 02136Darlington Street, Dor., Public way, from opposite 100 Norfolk Street to opposite 91 Southern Avenue.17 5 4 7 02124Damrell Street, S.B., Public way, from 436 Dorchester Avenue to opposite 232 Old18 19 5 8 02136Darlington Street, Dor., Public way, from opposite 100 Norfolk Street to opposite 91 Southern Avenue.17 5 4 7 02124Dartmouth Place, B.P., Public way, from 65 Dartmouth Street to approximately 473 feet northeasterly.4 1 2 1 02116		16	5	3	7	02122							
Damon Place,H.P.,Public way, from oppositeoppositeopposite100 Norfolk Street to opposite91 Southern Avenue.approximately81 feet northeasterly.18195802136Damrell Street,S.B.,Public way, from 436 Dorchester Avenue to opposite232 OldOutput1754702124Dartmouth Place,B.P.,Public way, from 65 Dartmouth Street to approximately412102116	17 - 53, 20 - 52	16	7	3	7	02122	Darlington Street Dor Public way from						
Damrell Street, S.B., Public way, from 436 Dorchester Avenue to opposite 232 OldDartmouth Place, B.P., Public way, from 65 Dartmouth Street to approximately 473 feet northeasterly.412102116	opposite 35 Readville Street to	10	10	~	0	00126	opposite 100 Norfolk Street to opposite 91	17	5	4	7	02124	
	Damrell Street, S.B., Public way, from 436	18	19	5	8	02136	65 Dartmouth Street to approximately 473	A	1	2	1	02116	
		7	5	2	5	02127	leet northeasterry.	4	1	2	1	02116	

Street	Wd	Prec	Dist	PWD	) Zip	Street	Wd	Prec	Dist	PWD	Zip
<b>Dartmouth Street,</b> B.P., Public way, from James J. Storrow Memorial Drive at Back Street to 607 Tremont Street. <b>Note;</b> the portion of Dartmouth Street, from 234 Beacon Street to James J.						<ul> <li>Deacon Street, B.P., Public way, from 76</li> <li>West Concord Street to 15 Worcester Street.</li> <li>Deaconess Road, Rox., Public way, from</li> </ul>	9	2	7	1	02118
Storrow Memorial Drive at Back Street, is under the care, control and custody of the D.C.R.						opposite 454 Brookline Avenue to Pilgrim Road between Francis Street and Joslin Place.	4	10	8	10	02215
1 - 97, 2 - 90 96 - 240, 103 - 249 260 - 330, 261 - 321	4 4 5	1 2 7	2 2 8	1 1 1	02116 02116 02116	<b>Deady's Lane,</b> S.B., Private way, from 397 K Street to westerly.	7	1	2	5	02127
<b>Davenport Street,</b> Rox., Public way, from 702 Columbus Avenue to 971 Tremont Street.	9	4	7		02120	<b>Dean Street,</b> Dor., Public way, from 47 Howard Avenue to 28 Judson Street. 1 - 17	13 13	2	7 7	3	02125
<b>Davern Avenue,</b> Dor., Public way, from 530 Columbia Road to 28 Virginia Street.	13	4	7	3	02120	2 - 40, 21 - 41 <b>*Dean Way</b> , S.B., Private way, from 924 East Fourth Street to northerly.	6	9	2	3 5	02125 02127
<b>David Road,</b> W.R., Public way, from Mossbank Footway at the rear of 55 Louder's Lane to 186 Moss Hill Road.	19	2	6	2	02130	<b>Dearborn Square,</b> Rox., at the junction of Albany Street, Dearborn Street and Mall Street.	8	4	7	10	02119
David G. Mugar Way, B.P., from near 96 Beacon Street to 165 Mt. Vernon Street.	19	2	0	2	02150	<b>Dearborn Street,</b> Rox., Public way, from 256 Dudley Street to between 99 and 125	0	4	/	10	02119
<b>Note;</b> this is a park road, under the care, control and custody of the D.C.R. <b>Note;</b> David G. Mugar Way is a portion of						Eustis Street. Odd Even	8 8	4 3	7 7	10 10	02119 02119
Embankment Road. <b>Davidson Avenue</b> , Dor., Public way, from	5	3/5	8	1	02108	<b>Deblois Street,</b> B.P., Public way, from Deacon Street to 480 Shawmut Avenue.	9	2	7	1	02118
<ul><li>57 Richfield Street to approximately 160 feet southwesterly.</li><li>Davis Court, E.B., Private way, from 207</li></ul>	15	2	4	3	02125	<b>Decatur Street,</b> Chsn., Public way, from Medford Street between Chelsea Street and Corey Street to Vine Street between					
London Street, Dor.	1	6	1	9	02128	Chelsea Street and Hunter Street. Decatur Street, E.B., Public way, from	2	2	1	1	02129
Note; see Hallet-Davis Street. Davison Street, H.P., Public way, from 32						between 75 and 139 Border Street to opposite 79 Meridian Street near 90 Havre Street.	1	4	1	9	02128
Arlington Street to 54 Fairmount Avenue. 1 - 77, 2 - 78 84 - 110	18 18	13 15	5 5	8 8	02136 02136	<b>Deckard Street,</b> Rox., Public way, from 112 Humboldt Avenue to 471 Warren Street.	12	2	7	10	02121
<b>Davitt Street,</b> Dor., Public way, from 339 Savin Hill Avenue to approximately 247 feet northeasterly.	13	10	3	3	02125	<b>Dedham Parkway,</b> H.P., from the junction of Enneking Parkway and Turtle Pond Parkway to the Boston and Dedham Boundary Line.					
<b>Dawes Street,</b> Dor., Public way, from 211 East Cottage Street to 31 Willis Street.	7	9	2	3	02125	<b>Note;</b> this is a park road, under the care, control and custody of the D.C.R.	18	19	5	8	02136
*Dawes Terrace, Dor., Private way, from 7 Dawes Street to approximately 120 feet northwesterly.	7	9	2	3	02125	<b>Dedham Street,</b> H.P., Public way, from 250 Reservation Road to approximately 1,320 feet southwesterly.	18	19	5	8	02136
Dawson Street, Dor., Public way, from 48 Mallet Street to 92 Monsignor Patrick J.						Deer Island, Boston Harbor.	1				
Lydon Way. Day Boulevard, Dor., S.B.	16	6	3	7	02124	<b>Deer Street,</b> Dor., Public way, from opposite 14 Roach Street to 17 Savin Hill Avenue.	15	4	3	3	02125
Note; see William J. Day Boulevard. Day Square, E.B., at the junction of Bennington Street, Chelsea Street and						<b>Deerfield Street,</b> B.P., Public way, from 541 Commonwealth Avenue to James J. Storrow Memorial Drive at Back Street.	5	10	8	1	02215
Prescott Street. <b>Day Street,</b> Rox., Public way, from 397 Centre Street to 148 Minden Street.	1	10	1	9	02128	Deering Road, Dor., Public way, from 1195 Blue Hill Avenue to 552 Harvard Street. 1 - 119, 2 - 90 96 - 116	14 14	14 8	4	7 7	02126 02126
34 - 66 49 - 89, 68 - 96 97 - 137, 98 - 138	10 10 10	6 8 9	6 8 6		02130 02130 02130	<b>Deforest Street,</b> H.P., W.R., Public way, from 566 Poplar Street to 295 West Street.	14		5	8	02120
<b>Dayton Street,</b> Dor., Public way, from 23 Nixon Street to approximately 222 feet southwesterly at the M.B.T.A. Railroad at Clementine Park.	17	6	4	7	02124	<b>Degautier Way</b> , Rox., Public way, from Eustis Street between Bethune Way and 1010 Harrison Avenue to near and opposite 69 Zeigler Street.	8	4	7	10	02119
						'					

Street	Wd	Prec	Dist	PWI	) Zip	Street	Wd	Prec	Dist	PWD	Zip
<b>*Delano Court,</b> W.R., Private way, from 5 Delano Park to northwesterly.	18	9	5	6	02131	<b>Dent Street,</b> W.R., Public way, from 458 La Grange Street to 290 Vermont Street.					
<b>Delano Park</b> , W.R., Public way, from 285 Poplar Street to between 74 and 90 Whitford Street.	18	9	5	6	02131	1 - 109, 2 - 192 113 - 181 183 - 189	20 20 20	13 12 17	6 6 6	6 6 6	02132 02132 02132
<b>*Delano Street,</b> Dor., Private way, from 26 Levant Street to approximately 130 feet northwesterly.	15	2	4	3	02122	Denton Terrace, W.R., Public way, from 219 Kittredge Street to 4420 Washington Street.	18	10	5	6	02131
<b>*Delany Circle,</b> Bri., Private way, from 12 Mt. Vernon Street to approximately 170 feet southwesterly.	22	9	9	4	02135	*Denvir Street, Dor., Private way, from 20 Edwin Street to northeast of 32 Shepton Street.	18	6	3	7	02124
*Delaware Place, Bri., Private way, from between 8 and 22 Arlington Street to southwesterly.	22	12	9	4	02135	<b>Derne Street,</b> B.P., Public way, from near 45B Bowdoin Street to opposite 57 Hancock Street. 2 - 32	3	6	1	1	02114
<b>Deldorf Street,</b> W.R., Private way, from 1 Fensmere Road to 130 Westmoor Road.	20	3	6	6	02132	At the State House. <b>DeRoma Road,</b> W.R., Public way, from	3 5	3	8	1	02114
<b>Delford Street,</b> W.R., Public way, from between 37 and 51 Archdale Road to			_			near 185 St. Theresa Avenue to approximately 330 feet southwesterly.	20	5	6	6	02132
approximately 275 feet southwesterly. <b>Delhi Street,</b> Dor., Public way, from near	19	11	5	2	02131	Derry Road, H.P., Public way, from 91 Safford Street to 150 Westminster Street. Design Center Place, S.B., Private way,	18	8	5	8	02136
and opposite 9 Crossman Street to approximately 405 feet northeast of Wooddale Avenue.	18	2	4	7	02126	from Black Falcon Avenue to Dry Dock Avenue.	6	1	2	5	02210
<b>Dell Avenue,</b> H.P., Public way, from 82 Central Avenue to 1128 Hyde Park Avenue.	18	13	5	8	02136	<b>Desmond Road,</b> Dor., Public way, from 212 River Street to 18 Riverdale Road.	18	1	4	7	02126
<b>*Dell Terrace,</b> H.P., Private way, from 71 Central Avenue to southeasterly.	18	13	5	8	02136	<b>De Soto Road,</b> W.R., Public way, from 5120 Washington Street to opposite 11 Willers Street.	20	3	6	6	02132
<b>Delle Avenue,</b> Rox., Public way, from 739 Parker Street to approximately 72 feet northwest of 17 Carmel Street.	10	2	8	10	02120	<b>DeStefano Road,</b> W.R., Public way, from 474 Hyde Park Avenue to approximately 480 feet southeasterly.	18	7	5	2	02131
<b>Delimore Road,</b> W.R., Public way, from 327 Hyde Park Avenue to approximately 211 feet northwesterly at the M.B.T.A.	10	10				<b>Devens Street,</b> Chsn., Public way, from 100 Main Street to 67 Rutherford Avenue.	2	1	1	1	02129
Railroad. <b>Delmont Street,</b> Dor., Public way, from 698 Adams Street to 64 Charlemont Street.	19 16	12 9	6	2 7	02130 02122	<b>Dever Street,</b> Dor., Public way, from 180 Bowdoin Street to approximately 219 feet northwesterly.	15	2	4	3	02122
*Delnore Place, Dor., Private way, from 55 Fremont Street to approximately 208 feet						<b>Devine Way</b> , S.B. <b>Note;</b> see General William H. Devine Way.					
southwesterly. *Delore Circle, W.R., Private way, from opposite 21 Seymour Street to	18	1	4	7	02126	<b>Devon Street,</b> Dor., Rox., from 578 Warren Street to the M.B.T.A. Railroad. Public way, from 578 Warren Street to 67					
approximately 152 feet northeasterly. Delos Street, W.R., Private way, from near	19	10	5	6	02131	Vaughan Avenue. Private way, from 67 Vaughan Avenue to the M.B.T.A. Railroad.			_		
59 Grove Street to southwesterly.	20	15	6	6	02132	1 - 21, 2 - 22 25 - 177, 26 - 178	12 14	2 1	7 4	3 3	02121 02121
<b>Denby Road,</b> Bri., Public way, from 433 Cambridge Street to opposite 40 Rugg Road.	22	2	9	4	02134	<b>Devonshire Place,</b> B.P., Private way, from opposite 56 Devonshire Street to 228 Washington Street.	3	6	1	1	02109
<b>Dennis Street,</b> Rox., Public way, from 457 Dudley Street to 25 Woodville Street. 1 - 13, 2 - 56 15 - 67	8 8	5 7	7 7	3 3	02119 02119	Devonshire Street, B.P., Public way, from 31 State Street to 84 Summer Street. 1 - 135 136 - 297	33	6 6	1 1	1 1	02109 02110
<b>Dennison Street,</b> Rox., Public way, from 277 Walnut Avenue to approximately 353 feet northwest of Haley Street.	11	3	7	10	02119	<b>Dewar Street,</b> Dor., Public way, from 1188 Dorchester Avenue to approximately 380 feet southeast of 130 Auckland Street.	15	6	3	3	02125
<b>Denny Street,</b> Dor., Public way, from 173 Savin Hill Avenue to 44 Springdale Street	10	10	2	2	00125	<b>Dewey Square,</b> B.P. <b>Note;</b> see Admiral George Dewey Square.					
at the McConnell Park.	13	10	3	3	02125	<b>Dewey Street,</b> Dor., Rox., Public way, from 218 Blue Hill Avenue to 103 Howard Avenue.	13	1	7	3	02125

*Dewey Terrace, Rox., Private way, from 10 Dewey Street to northeasterly.											-
, , , , , , , , , , , , , , , , , , ,	13	1	7	3	02125	<b>Dock Square,</b> B.P., at the junction of Congress Street, Faneuil Hall Square and Union Street.	3	6	1	1	02109
<b>Dewitt Drive,</b> Rox., Public way, from opposite 712 Shawmut Avenue to opposite 808 Shawmut Avenue. 1 - 123, 2 - 126	9	4	7	10	02120	<b>Dodge Road,</b> H.P., Public way, from 33 Dietz Road to approximately 323 feet southwest of 51 Joan Road.	18		5	8	02136
<ul><li>125 -149, 128 - 150</li><li>De Wolf Street, Dor., Public way, from 22 Downer Avenue to 200 Hancock Street.</li></ul>	9	5 6	7	10 3	02120 02125	<b>Dolphin Way</b> , S.B., Private way, from Fid Kennedy Avenue to South Jetty. <b>Note;</b> this way, is not for public use.	6	1	2	5	02210
<b>Dexter Row</b> , Chsn., Public way, from 1 Church Court at Thompson Square to Green Street at 169 Main Street at Thompson Square.	2	3	1	1	02129	Don Street, Dor., Public way, from 170 Callender Street to 157 Woodrow Avenue. Odd Even	14 14	10 12	4 4	7 7	02124 02124
Dexter Street, Chsn., Public way, from 215 Alford Street to the Boston and Everett		_				<b>Donald Road,</b> Dor., Public way, from 985 Blue Hill Avenue to 368 Harvard Street.	14	11	4	7	02124
Boundary Line. <b>Dexter Street,</b> S.B., Public way, from 559 Dorchester Avenue to opposite 7 Ellery	2	7	1	1	02129	<b>Doncaster Street,</b> W.R., Public way, from opposite 25 Dale Street to 289 Metropolitan Avenue.	18	9	5	8	02131
Street. Dickens Street, Dor., Public way, from 248	7	6	2	5	02127	<b>Donegal Square,</b> B.P., at the junction of 175 Endicott Street and 85 North Margin	10	10	E	5	02112
Adams Street to near 77 Clayton Street. Dickinson Road, Bri., Public way, from	15	8	3	3	02122	Street. <b>Donna Terrace,</b> H.P., Private way, from 1406 River Street to southeasterly.	18 18	19 19	5 5	5 8	02113 02136
<ul><li>492 Washington Street to approximately</li><li>471 feet southwesterly.</li><li>Dietz Court, H.P., Public way, from 28</li></ul>	22	10	9	4	02135	<b>Donnybrook Road,</b> Bri., Public way, from 205 Faneuil Street to 53 Hobson Street.				-	
Dietz Road to approximately 170 feet southeasterly.	18	9	5	8	02136	Odd Even <b>*Donovan Road,</b> Bri.	22 22	11 10	9 9	4 4	02135 02135
<b>Dietz Road,</b> H.P., Public way, from 16 Alwin Street to 137 Leighton Road opposite Eastmont Road.	18	19	5	8	02136	<b>Note;</b> see Lieutenant Pamela Donovan Road.					
<b>Dighton Street,</b> Bri., Public way, from 29 Chestnut Hill Avenue and Eastburn Footway to 396 Washington Street.	22	0	0		02125	<b>Donwood Terrace,</b> Dor., Public way, from 111 Gladeside Avenue to 62 Ridgeview Avenue.	18	4	4	7	02126
1 - 49, 32 - 50 2 - 30 <b>Dimock Street,</b> Rox., Public way, from	22 22	9 3	9 9	4 4	02135 02135	<b>Doone Avenue,</b> Dor., from a point approximately 130 feet northwest of 49 Lorna Road to approximately 86 feet southeast of 14 Glenhill Road.					
opposite 89 Amory Street to 2937 Washington Street. 1 - 65	11	2	7	10	02119	Public way, from 48 Lorna Road to approximately 86 feet southeast of 14 Glenhill Road.					
2 - 86, 71 - 85	11	4	6	10	02119	*Private way, from 49 Lorna Road to approximately 130 feet northwesterly.	18	1	4	7	02126
<ul> <li>Dingley Place, B.P., from 19 Fayette Street to 33 Fayette Street.</li> <li>Public way, from 33 Fayette Street to approximately 90 feet northwesterly.</li> <li>*Private way, from the end of the public way to 19 Fayette Street.</li> </ul>	5	1	2	1	02116			-		·	
*Ditmus Court, B.P., Private way, from Kendall Street to Lenox Street.	9	3	2	1	02110						
Ditson Street, Dor., Public way, from 31	15	8	3	3	02122						
Dix Street, Dor., Public way, from 377 Adams Street to 1616 Dorchester Avenue. Odd Even	16 16	5 4	3 3	7 7	02122 02122						
<b>Dixfield Street,</b> S.B., Public way, from 36 Covington Street to opposite 89 Old Harbor Street.	7	4	2	5	02127						
<b>Dixwell Street,</b> W.R., Public way, from 1991 Columbus Avenue to 69 School Street.	7	5	6	2	02119						

**Dorset Street,** Dor., Public way, from 160 Boston Street to between 785 and 813 Dorchester Avenue.

Street and Washington Street at Pierce Square.Street Square.Public way, from Congress Street to Summer Street and after an interval, from the southerly side of the Fort Point Channel Bridge to the junction of Adams Street and Washington Street at Pierce Square. $Hard E$ $Hard E$ Private way, from Summer Street to the southerly side of the Fort Point Channel Bridge. $3$ $6$ $1$ $5$ $02205$ $1 - 11$ $3$ $6$ $1$ $5$ $02205$ $Notegreen1 - 5138250212755 - 263, 56 - 28461250212750 - 622, 525 - 581762502127601 - 825, 648 - 674782502127601 - 825, 648 - 674782502127601 - 825, 648 - 674782502127626 - 636772502127894 - 974, 911 - 96913733021250ow E971 - 1051, 978 - 103213833021250ow E1106 - 124615633021250own1246 - 144415633021251106 - 124614741583377021221443 - 1473, 1446 - 14741583377021221106 - 1246$	Colur nss C
Publicway, from Congress Street to Summer Street and after an interval, from the southerly side of the Fort Point Channel Bridge to the junction of Adams Street and 	
the southerly side of the Fort Point Channel Bridge to the junction of Adams Street and Washington Street at Pierce Square.*Doug Colur and I betwee Southerly side of the Fort Point Channel Bridge.1 - 1136150220519 - 5138250212755 - 263, 56 - 284612502127 $265 - 489, 304 - 508$ 752502127 $510 - 622, 525 - 581$ 762502127 $601 - 825, 648 - 674$ 782502127 $626 - 636$ 772502127 $894 - 974, 911 - 969$ 1373302125 $894 - 974, 911 - 969$ 1373302125 $103 - 1285$ 1543302125 $1106 - 1246$ 1563302125 $1106 - 1246$ 1563302125 $1246 - 1444$ 1593302125 $1246 - 1444$ 1563302122 $143 - 1473, 1446 - 1474$ 1583302122 $1007 - 1698$ 1613702124 $1007 - 1698$ 163702124388 E $1700 - 1899$ 163702124 $166 - 3$ 70212414ac $1764 - 1892$ 16637 $107 - 1959$ 17114	nuico
1 - 11 $3$ $6$ $1$ $5$ $02205$ Dough $19 - 51$ $3$ $8$ $2$ $5$ $02127$ Notes $55 - 263, 56 - 284$ $6$ $1$ $2$ $5$ $02127$ Notes $265 - 489, 304 - 508$ $7$ $5$ $2$ $5$ $02127$ $Blow$ $510 - 622, 525 - 581$ $7$ $6$ $2$ $5$ $02127$ $Dove$ $601 - 825, 648 - 674$ $7$ $8$ $2$ $5$ $02127$ $Blue$ $827 - 907$ $7$ $9$ $2$ $3$ $02125$ $Dov$ $894 - 974, 911 - 969$ $13$ $7$ $3$ $3$ $02125$ $Dow$ $971 - 1051, 978 - 1032$ $13$ $8$ $3$ $3$ $02125$ $Dow$ $1034 - 1100, 1053 - 1099$ $13$ $9$ $3$ $3$ $02125$ $Dow$ $1103 - 1285$ $15$ $4$ $3$ $3$ $02125$ $Dow$ $1103 - 1285$ $15$ $4$ $3$ $3$ $02125$ $Dow$ $1246 - 1444$ $15$ $6$ $3$ $3$ $02125$ $129$ $1246 - 1444$ $15$ $8$ $3$ $3/7$ $02122$ $129$ $1443 - 1473, 1446 - 1474$ $15$ $8$ $3$ $3/7$ $02122$ $388$ $1607 - 1698$ $16$ $3$ $7$ $02124$ $388$ $B$ $1607 - 1698$ $16$ $4$ $3$ $7$ $02124$ $Bown$ $162 - 1700$ $16$ $4$ $3$ $7$ $02124$ $B$	nbus A Daven en C
55 - 263, 56 - 284 $6$ $1$ $2$ $5$ $02127$ <b>*Dove</b> $265 - 489, 304 - 508$ $7$ $5$ $2$ $5$ $02127$ Dove $510 - 622, 525 - 581$ $7$ $6$ $2$ $5$ $02127$ Dove $601 - 825, 648 - 674$ $7$ $8$ $2$ $5$ $02127$ Blue $827 - 907$ $7$ $9$ $2$ $3$ $02125$ Dove $894 - 974, 911 - 969$ $13$ $7$ $3$ $3$ $02125$ Dove $971 - 1051, 978 - 1032$ $13$ $8$ $3$ $3$ $02125$ Road $1034 - 1100, 1053 - 1099$ $13$ $9$ $3$ $3$ $02125$ Dove $1103 - 1285$ $15$ $4$ $3$ $3$ $02125$ Road $1106 - 1246$ $15$ $6$ $3$ $3$ $02125$ Dove $1246 - 1444$ $15$ $6$ $3$ $3$ $02125$ Dove $1246 - 1444$ $15$ $6$ $3$ $3$ $02122$ $129$ P $1289 - 1441$ $15$ $8$ $3$ $3/7$ $02122$ $129$ P $1262 - 1700$ $16$ $1$ $3$ $7$ $02122$ $388$ E $1622 - 1700$ $16$ $4$ $3$ $7$ $02122$ $388$ E $1622 - 1700$ $16$ $4$ $3$ $7$ $02124$ $388$ E $1622 - 1700$ $16$ $4$ $3$ $7$ $02124$ $388$ E $1622 - 1700$ $16$ $6$ $3$ $7$ $02124$ $388$	
510 - 622, 525 - 5817625 $02127$ $601 - 825, 648 - 674$ 7825 $02127$ Blue $827 - 907$ 7923 $02125$ Blue $894 - 974, 911 - 969$ 13733 $02125$ Bow H $971 - 1051, 978 - 1032$ 13833 $02125$ Road $1034 - 1100, 1053 - 1099$ 13933 $02125$ Road $1103 - 1285$ 1543 $02125$ Blue $1106 - 1246$ 1563 $3$ $02125$ Downe $1246 - 1444$ 1563 $3$ $02125$ Downe $1246 - 1444$ 1563 $3$ $02122$ $129$ F $1289 - 1441$ 1583 $3/7$ $02122$ $129$ F $1289 - 1441$ 1583 $3/7$ $02122$ $129$ F $1262 - 1700$ 16137 $02122$ $388$ E $1622 - 1700$ 16437 $02122$ $388$ E $1622 - 1700$ 16437 $02124$ Hance $1702 - 1756$ 16637 $02124$ Bowne $1907 - 1959$ 171147 $02124$ Brood $1907 - 1959$ 171147 $02124$ Brood $1901 - 2123$ 17437 $02124$ $8outh$ $1904 - 2210$ 16113<	
827 - 9077923 $02125$ Dow H $894 - 974, 911 - 969$ 13733 $02125$ appro $971 - 1051, 978 - 1032$ 1383 $02125$ appro $1034 - 1100, 1053 - 1099$ 1393 $02125$ Road $1105 - 1285$ 1543 $02125$ Downe $1106 - 1246$ 1563 $02125$ Downe $1246 - 1444$ 1563 $02125$ 129 P $1289 - 1441$ 1593 $02125$ Downe $1443 - 1473, 1446 - 1474$ 158 $3/7$ $02122$ $129$ P $1476 - 1620, 1477 - 1605$ 16137 $02122$ $388$ E $1607 - 1698$ 16337 $02122$ $388$ E $1702 - 1756$ 16437 $02124$ Hance $1764 - 1892$ 16637 $02124$ Bowne $1907 - 1959$ 171147 $02124$ Brood $1907 - 1959$ 171147 $02124$ Brood $1901 - 2123$ 17437 $02124$ $8outh$ $2014 - 2210$ 161137 $02124$ $*$ Dr. 1	Street
894 - 9/4, 911 - 969 $13$ $7$ $3$ $3$ $02125$ approx $971 - 1051, 978 - 1032$ $13$ $8$ $3$ $3$ $02125$ Road $1034 - 1100, 1053 - 1099$ $13$ $9$ $3$ $3$ $02125$ Road $1103 - 1285$ $15$ $4$ $3$ $3$ $02125$ Downed $1106 - 1246$ $15$ $6$ $3$ $3$ $02125$ Downed $1246 - 1444$ $15$ $6$ $3$ $3$ $02125$ $129$ P $1289 - 1441$ $15$ $9$ $3$ $3$ $02122$ $129$ P $1443 - 1473, 1446 - 1474$ $15$ $8$ $3$ $3/7$ $02122$ $129$ P $167 - 1620, 1477 - 1605$ $16$ $1$ $3$ $7$ $02122$ $388$ E $1622 - 1700$ $16$ $4$ $3$ $7$ $02122$ $388$ E $1702 - 1756$ $16$ $4$ $3$ $7$ $02124$ Hance $1764 - 1892$ $16$ $6$ $3$ $7$ $02124$ Bowned $1894 - 2012$ $16$ $6$ $3$ $7$ $02124$ Brood $1907 - 1959$ $17$ $11$ $4$ $7$ $02124$ Brood $1901 - 2123$ $17$ $4$ $3$ $7$ $02124$ $*$ $2014 - 2210$ $16$ $11$ $3$ $7$ $02124$ $*$	
$\begin{array}{c ccccccccccccccccccccccccccccccccccc$	ximat to
$\begin{array}{c ccccccccccccccccccccccccccccccccccc$	
1476 - 1620, 1477 - 1605 $16$ $3$ $7$ $02122$ $*Dow$ $167 - 1698$ $16$ $3$ $3$ $7$ $02122$ $388$ $1602 - 1700$ $16$ $4$ $3$ $7$ $02122$ $388$ $1702 - 1756$ $16$ $4$ $3$ $7$ $02124$ $166$ $1702 - 1756$ $16$ $4$ $3$ $7$ $02124$ $166$ $1764 - 1892$ $16$ $6$ $3$ $7$ $02124$ $166$ $1894 - 2012$ $16$ $6$ $3$ $7$ $02124$ $166$ $1907 - 1959$ $17$ $11$ $4$ $7$ $02124$ $160$ $1961 - 2123$ $17$ $4$ $3$ $7$ $02124$ $16$ $2014 - 2210$ $16$ $11$ $3$ $7$ $02124$ $*$	leasar Odd
1622 - 1700       16       4       3       7       02122         1700 - 1899       16       3       3       7       02124       Downed         1702 - 1756       16       4       3       7       02124       Hance         1764 - 1892       16       6       3       7       02124       Brool         1894 - 2012       16       8       3       7       02124       Brool         1907 - 1959       17       11       4       7       02124       South         1961 - 2123       17       4       3       7       02124       South         2014 - 2210       16       11       3       7       02124       *Dr.	Even ner C
1702 - 1756       16       4       3       7       02124       Hance         1764 - 1892       16       6       3       7       02124       Downed         1894 - 2012       16       8       3       7       02124       Brook         1907 - 1959       17       11       4       7       02124       Brook         1961 - 2123       17       4       3       7       02124       *Orthogo         2014 - 2210       16       11       3       7       02124       *Dr.	lowdo
1894 - 2012       16       8       3       7       02124       Brool         1907 - 1959       17       11       4       7       02124       Brool         1961 - 2123       17       4       3       7       02124       *Output         2014 - 2210       16       11       3       7       02124       *Dr.	er Squ ock St
1961 - 2123       17       4       3       7       02124         2014 - 2210       16       11       3       7       02124 <b>*Dr.</b>	y Co Avei
	easterl
Street	te wa
Dorchester Square, Dor., at the junction of       north         Adams Street, Bowdoin Street, Church       Dr. Mi         Street and Winter Street.       Dr. Mi	wester
Street and White Street.	Gener
Dorchester Street, S.B., Public way, from	is F. O
near and opposite 426 East First Street to the junction of Boston Street, Dorchester Avenue, Preble Street and SouthamptonDracu Bruce *Drack	Stree
Street at Andrew Square. 1 117 30 124 6 4 3 5 02127 Chels	ea Str
2 - 20 6 5 3 5 02127 from	there 4 Dral
171 - 351, 174 - 310 7 5 2 5 02127 <b>*Drag</b>	
Doris Street, Dor., Public way, from 41 River	Rese an Par
Auckland Street to 15 Treadway Road.1393302125Dorr Street, Rox., Public way, from 6834 Ar	r Stre cadia
Highland Street to opposite 64 Lambert	l - 15, 20 - 36
Odd 11 2 7 10 02119	21 - 73 38 - 15
Dorrance Street, Chsn., Public way, from 78 Arlington Avenue to near 635 Main Street at 1 Mystic Avenue.Drape I vanh and south	oe St 111


7

8 2 3 02125

Douglas Street, S.B., Public way, from         1430 Columbia Road to 455 East Eighth         Street.         7         Douglass Court B.P. Private way from				
Douglass Court B.P. Drivate way from	3	2	5	02127
<b>Douglass Court,</b> B.P., Private way, from147 Endicott Street to northeasterly.3	4	1	1	02113
*Douglass Park, Rox., Private way, from Columbus Avenue between Camden Street and Davenport Street to Tremont Street between Camden Street and Davenport Street. 9	4	7	10	02118
<b>Douglass Square,</b> Rox. <b>Note;</b> see Frederick Douglass Square.				
*Dove Court, Rox., Private way, from 5 Dove Street to southwesterly. 13	1	7	3	02125
Dove Street, Rox., Public way, from 252Blue Hill Avenue to 32 Dacia Street.13	1	7	3	02125
<b>Dow Road,</b> W.R., Public way, from a point approximately 65 feet southeast of 9 Cutter Road to approximately 750 feet northwesterly. 20	5	6	6	02132
Downer Avenue, Dor., Public way, from129 Pleasant Street to 76 Sawyer Avenue.OddEven13		3	3	02125 02125
*Downer Court, Dor., Private way, from 388 Bowdoin Street to northwesterly. 15		3	3	02122
<b>Downer Square,</b> Dor., at the junction of Hancock Street and Pleasant Street. 13	4/6	3	3	02125
<b>Downey Court,</b> Dor., Public way, from 95 Brook Avenue to approximately 175 feet southeasterly. 13	2	7	3	02125
*Dr. Mary Moore Beatty Circle, Dor., Private way, from opposite 168 River Street to approximately 1,750 feet northwesterly. 18	1	4	7	02126
Dr. Michael Gavin Way, S.B., Public way, from General Lawrence J. Logan Way near 391 Old Colony Avenue to Monsignor Dennis F. O'Callaghan Way. 7	7	2	5	02127
Dracut Street, Dor., Public way, from 16 Bruce Street to 1872 Dorchester Avenue. 16	6	3	7	02124
*Drake Place, E.B., Private way, from 98 Chelsea Street to Paris Place. Note; there is a branch to Drake Place, from 4 Drake Place to northeasterly.	4	1	9	02128
*Draper Road, H.P., Private way, from 302 Neponset Valley Parkway to Neponset River Reservation at the rear of 1233 Truman Parkway. 18	20	5	8	02136
<b>Draper Street,</b> Dor., Public way, from near 34 Arcadia Street to 261 Bowdoin Street.				
1 - 15, 2 - 16       15         20 - 36       15         21 - 73       15         38 - 154, 77 - 155       15	5 9	3 4 3 3	3 3 3 3	02122 02122 02122 02122
<b>Draper's Lane,</b> B.P., Private way, from Ivanhoe Street between 46 Upton Street and 111 West Dedham Street to southeasterly. 9	1	2	1	02118
Drayton Avenue, Dor., Public way, from 14           Bodwell Street to 268 Quincy Street.         15		3	3	02125

Street	Wd	Prec	Dist	PWI	D Zip	Street	Wd	Prec	Dist ]	PWD	Zip
<b>Dresden Street,</b> W.R., Public way, from 55 Boylston Street to 78 Spring Park Avenue.	19	4	6	2	02130	<b>Duke Street,</b> Dor., Public way, from 36 Ormond Street to 61 Wellington Hill Street.				-	00106
<b>Dresser Street</b> , S.B., Public way, from 11 Dorchester Street to E Street between 307						Odd Even	14 14	14 8	4 4	7 7	02126 02126
West First Street and 314 West Second Street.	6	4	2	5	02127	<b>Duke Street Footway,</b> Dor., Public way, from 37 Duke Street to approximately 100 feet northeasterly.	14	14	4	7	02126
<b>Driftwood Road,</b> W.R., Public way, from 20 Mossdale Road to 70 Mossdale Road.	19	2	6	2	02130	<b>Dumas Street,</b> Dor., Public way, from 53 Mascot Street to 50 Willowwood Street.	14	13	4	7	02124
<b>Driscoll Drive,</b> Dor., Public way, from Nevada Street at and opposite 130 Gallivan Boulevard to 919 Washington Street.	17	4	3	7	02124	<b>Dunbar Avenue,</b> Dor., Public way, from 711 Washington Street to opposite 38 Wentworth Terrace.	17	8	4	7	02124
<b>Drohan Square,</b> Dor., at the junction of the two branches of Edison Green near Pond Street.	7	9	2	3	02125	*Dunbarton Road, W.R., Private way, from 12 Cheriton Road to approximately		3		6	02132
<b>Dromey Street,</b> Dor., from 36 Brookford Street to opposite 43 Judson Street. Public way, from 36 Brookford Street to						539 feet southeasterly. <b>Dunboy Street,</b> Bri., Public way, from 183 Bigelow Street to 351 Faneuil Street.	20 22	3 7	6 9	6	02132
opposite 43 Judson Street. *Private way, from opposite 19 Dromey Street (at the bend in Dromey Street) to						*Duncan Place, Dor., Private way, from 15 Duncan Street to southwesterly.	15	6	3	3	02122
southeasterly. Druid Street, Dor., Public way, from 67	13	1	7	3	02125	<b>Duncan Street,</b> Dor., Public way, from 9 Greenwich Street to 38 Leonard Street.	15	6	3	3	02122
Gallivan Boulevard to 1110 Morton Street. Drumlin Road, E.B., Public way, from	17	12	3	7	02126	<b>*Duncan Terrace,</b> Dor., Private way, from 31 Duncan Street to southwesterly.	15	6	3	3	02122
opposite 101 Beachview Road at 63 Montmorenci Avenue to 165 Orient Avenue.	1	14	1	9	02128	<b>Duncklee Street,</b> Bri., Public way, from 69 Harriet Street to opposite 39 Madeline Street.					
<b>Drummond Street,</b> Dor., Public way, from 51 Glenway Street to 32 McLellan Street.	14	6	4	3	02121	Odd Even	22 22	12 11	9 9	4 4	02135 02135
<b>Drury Road,</b> H.P., Public way, from 45 Sunnyside Street to approximately 197 feet northwesterly.	18	19	5	8	02136	<b>Dunford Street,</b> Rox., Public way, from 19 Cobden Street to Fenner Street.	11	3	7	10	02119
<b>Dry Dock Avenue,</b> S.B., Private way, from Summer Street between and opposite Fargo						<b>Dungarven Road,</b> W.R., Public way, from 39 Kenton Road to 74 Williams Street.	11	7	6	2	02130
Street and Pappas Way to approximately 3,580 feet easterly.	6	1	2	5	02210	<b>Dunkeld Street,</b> Dor., Public way, from 76 Fayston Street to 191 Quincy Street.	13	1	2	3	02121
<b>Dubois Street,</b> Rox., Public way, from opposite 134 Hampden Street to Orchard Park Street.	8	3	7	10	02119	<b>Dunlap Street,</b> Dor., Public way, from 527 Washington Street to 85 Whitfield Street.	17	3	4	7	02124
*Dudley Place, Rox., Private way, from 46 Dudley Street to northeasterly.	9	5	, 7		02119	<b>Dunmore Street,</b> Rox., Public way, from opposite 395 Dudley Street to 10 Magazine Street.	8	7	7	10	02119
<b>Dudley Square,</b> Rox. <b>Note;</b> see Governor Dudley Square.						<b>*Dunn Street,</b> Dor., Private way, from 116 Pleasant Street to southeasterly.	15	4	3	3	02125
<b>Dudley Street,</b> Dor., Rox., Public way, from 2 Centre Street at John Eliot Square to						<b>*Dunn's Terrace,</b> Dor., Private way, from 36 Minot Street to southeasterly.	16	10	3	7	02122
Guild Row and after an interval, from 2385 Washington Street to 594 Columbia Road. 1 - 109, 2 - 148	9	5	7	10	02119	<b>*Dunning Way</b> , W.R., Private way, from 465 Arborway to southeasterly.	11	8	6	2	02130
111 - 217 150 - 256, 219 - 253 255 - 305, 258 - 306	12 8 8	1 4 3	7 7 7	10 10 10	02119 02119 02119	<b>Dunreath Street,</b> Rox., Public way, from 3 Aspen Street to 230 Warren Street.	12	1	7	10	02119
312 - 416, 317 - 409 413 - 551, 420 - 498 500 - 516	8 8 8	7 5 6	7 7 7	10 3 3	02119 02119 02119	<b>Dunstable Street,</b> Chsn., Public way, from 280 Main Street to 300 Main Street. 1 - 47, 2 - 34 36 - 58, 49 - 59	2	6	1	1 1	02129 02129
522 - 552 554 - 688 555 - 687	8 8 13	5 5 2	7 7 7	3 3 3	02119 02125 02125	Dunster Road, W.R., Public way, from 811	_	1	-		
690 - 788 691 - 781	7 13	10 5	, 7 7	3 3	02125 02125 02125	Centre Street to 122 Pond Street. <b>Dunwell Street</b> , W.R., Public way, from	19	8	6	2	02130
<b>Dudley Terrace,</b> Dor., Public way, from 728 Dudley Street to approximately 134 feet northeasterly.	7	10	7	3	02125	240 Baker Street to 11 Heldun Street. <b>Durant Street,</b> W.R., Public way, from 428 Baker Street to Barnes Street.	20 20	5 17	6 6	6 6	02132 02132

Street	Wd	Prec	Dist	PW	D Zip	Street	Wd	Prec	Dist	PWD	Zip
<b>Durham Street,</b> B.P., Public way, from 116 St. Botolph Street to approximately 266 feet southeasterly at the M.B.T.A. Railroad.	4	5	7	1	02115	<b>Duval Street,</b> Bri., Public way, from 62 Antwerp Street to opposite 56 Waverly Street and opposite 64 South Waverly Street.	22	5	9	4	02135
<b>Durland Street,</b> Bri., Public way, from 30 Hardwick Street to approximately 200 feet northeasterly.	22	7	9	4	02135	<b>Duxbury Road,</b> Dor., Public way, from 224 River Street to Riverdale Road.	18	1	4	7	02126
Durnell Avenue, W.R., Public way, from 50						<b>Dwight Street,</b> B.P., Public way, from 225 Shawmut Avenue to 520 Tremont Street.	3	7	2	1	02118
Walworth Street to 4379 Washington Street. 51 - 206, 61 - 145	20	2	5	6	02131	<b>Dwinell Street,</b> W.R., Public way, from 15 Addington Road to 266 Corey Street.	20	17	6	6	02132
153 - 213 Dustin Street, Bri., Public way, from 677	20	9	5	6	02131	<b>Dyer Avenue,</b> S.B., Private way from 324 Athens Street to 291 West Third Street.	6	3	2	5	02127
Cambridge Street to 116 North Beacon Street. Odd	21	6	9	4	02135	<b>*Dyer Court,</b> Dor., Private way, from 17 Capen Street to southwesterly.	17	10	4	7	02124
Even	22	6	9	4	02135	<b>Dyer Street,</b> Dor., Public way, from 28 Capen Street to 47 Evans Street. <b>Note;</b> there is a branch to Dyer Street, from 10 Dyer Street to Ufford Street (this is part of the Public way).	17	7	4	7	02124



Street	Wd	Prec	Dist	PWI	D Zip	Street	Wd	Prec	Dist	PWD	Zip
<b>E Street,</b> S.B., Public way, from Fargo Street to 190 Old Colony Avenue. 147 - 191, 152 - 192 193 - 221, 196 - 272 223 - 361, 280 - 372 363 - 449 380 - 448	7 6 6 6	5 2 3 4	2 2 2 2 2 2	5 5 5 5 5	02127 02127 02127 02127 02127	*East Brookline Gardenz, B.P., Private way, from East Brookline Street between Harrison Avenue and Washington Street to northeasterly. Note; these gardenz, are under the care, control and custody of the B.H.A.	8	1	2	1	02118
450 - 582 451 - 575	6 6	1 1 4	2 2 2	5 5 5	02127 02210 02210	East Brookline Street, B.P., Public way, from 609 Albany Street to opposite 1525 Washington Street.	0	2	2	1	00110
<b>Eagle Square,</b> E.B., at the junction of Chelsea Street and East Eagle Street.	1	9	1	9	02128	Odd Even	8 8	2 1	2 2	1 1	02118 02118
Eagle Street, W.R., from 82 Maplewood Street to southwest of Willet Street. Public way, from 82 Maplewood Street to Willet Street. Private way, from Willet Street to						<ul> <li>Eastburn Footway, Bri., Public way, from 45 Dighton Street to 14 Eastburn Street.</li> <li>Eastburn Place, Bri., Private way, from 32 Eastburn Street to 41 Mt. Vernon Street.</li> </ul>	22	9	9	4	02135
southwesterly. Earhardt Road, W.R., Private way, from 60	20	10	6	6	02132	<b>Note;</b> there is a branch to Eastburn Place, from 6 Eastburn Place to northeasterly.	22	9	9	4	02135
Clarendon Park to southeasterly.	18	9	5	6	02131	<b>Eastburn Street,</b> Bri., Public way, from 59 Mt. Vernon Street to 424 Washington			0		
*Earl Street, S.B., Private way, from opposite 163 Old Colony Avenue to 141 West Ninth Street.	7	5	2	5	02127	Street. <b>Eastburn Terrace,</b> Bri., Private way, from 24 Eastburn Street to southeasterly.	22 22	9 9	9 9	4	02135 02135
<b>Earnshaw Street,</b> W.R., Public way, from 32 Miami Avenue to approximately 187 feet southeasterly.	20	16	6	6	02132	East Canton Street, B.P., Public way, from 595 Albany Street to 660 Harrison Avenue.	8	1	2	1	02118
<b>East Street,</b> B.P., Public way, from between 695 and 711 Atlantic Avenue to between 60 and 86 South Street.	3	8	2	1	02111	<b>East Concord Street,</b> B.P., from Biosquare Drive to 1638 Washington Street. Public way, from 1638 Washington Street to 715 Albary Street.					
<b>East Street,</b> Dor., Public way, from 34 Adams Street to 1259 Dorchester Avenue.	15	4	3	3	02122	715 Albany Street. *Private way, from opposite 715 Albany Street to Biosquare Drive.	8	2	2	1	02118
*East Street Place, B.P., Private way, from 9 East Street to southwesterly.	3	8	2	1	02111	East Cottage Street, Dor., Public way, from 949 Dorchester Avenue to 554A Dudley					
East Berkeley Street, B.P., Public way, from between 275 and 363 Albany Street to between 494 and 512 Tremont Street. 1 - 273 2 - 68 72 - 284	3 5 3	7 1 8	2 2 2	1 1 1	02118 02118 02118	Street. 1 - 59, 2 - 40 42 - 56 62 - 98, 63 - 187 104 - 238, 193 - 221 223 - 239	8 8 7 7 13	5 6 10 9 6	7 7 7 2 3	3 3 3 3 3	02125 02125 02125 02125 02125 02125
East Boston Expressway, E.B., from Porter Street near Havre Street to the William F.						247 - 279, 252 - 280 East Dedham Street, B.P., Public way,	13	7	3	3	02125
McClellan Highway at Chaucer Street. <b>Note;</b> there is a branch to the East Boston Expressway, from the East Boston						from between 540 and 587 Albany Street to between 642 and 660 Harrison Avenue.	8	1	2	1	02118
Expressway to the Logan International Airport.						<b>East Eagle Street,</b> E.B., Public way, from 460 Chelsea Street to 48 Putnam Street.	1	9	1	9	02128
Note; this expressway, is under the care, control and custody of the M.D.O.T. East Boundary Road, H.P., W.R., from	1	5	1	9	02128	<b>East Eighth Street,</b> S.B., Public way, from 1780 Columbia Road to 232 Dorchester Street.					
near and opposite 4635 Washington Street through the Stony Brook Reservation to Enneking Parkway.						224 - 288, 225 - 289 293 - 307 294 - 374, 313 - 367	7 7 7	5 6 4	2 2 2	5 5 5	02127 02127 02127
<b>Note;</b> this is a park road, under the care, control and custody of the D.C.R.	18	11/12	5	6	02131	376 - 500, 381 - 499 501 - 643, 502 - 658	7 7	3 2	2 2	5 5	02127 02127
Eastbourne Street, W.R., Public way, from 744 West Roxbury Parkway to approximately 477 feet northeast of 236 Beech Street.	20	9	5	2	02131	660 - 788, 661 - 769 <b>Eastern Avenue,</b> B.P., Public way, from opposite 266 Commercial Street to approximately 407 feet southeasterly.	7 3	1	2	5 1	02127 02109
East Broadway, S.B., Public way, from 100 Dorchester Street to 65 Farragut Road. 481 - 609, 490 - 600 604 - 752, 613 - 751 753 - 787, 754 - 922 789 - 869 871 - 969, 928 - 970	6 6 6 6	4 5 7 8 9	2 2 2 2 2 2	5 5 5 5 5	02127 02127 02127 02127 02127 02127	<b>East Fifth Street,</b> S.B., Public way, from 121 Farragut Road to 64 G Street. 390 - 446, 391 - 477 480 - 676, 501 - 673 675 - 779, 680 - 778 780 - 880, 781 - 879	7 6 6 6	3 6 8 9	2 2 2 2	5 5 5 5	02127 02127 02127 02127 02127

East First Street, S.B., Public way, from						East Seventh S
Farragut Road to 370 West First Street. 464 - 598, 465 - 599	6	5	2	5	02127	1812 Columbi 399 - 455
603 - 895, 620 - 936	6	7	2	5	02127	480 ½ - 6
From Farragut Road to P Street, Odd.	6	9	2	5	02127	632 - 678
From Dorchester Street to West First						633 - 809
Street.	6	4	2	5	02127	680 - 776 778 - 830
East Fourth Street, S.B., Public way, from						
124 Dorchester Street to approximately						East Sixth Str
115 feet east of I Street and after an						Farragut Road G Street.
interval, from a point approximately 269 feet west of K Street to 85 Farragut Road.						409 - 479
463 - 491	7	4	2	5	02127	481 - 621
464 - 616	6	4	2	5	02127	490 - 670
493 - 595	7	3	2	5	02127	682 - 778
601 - 727	6	6	2	5	02127	780 - 900
622 - 728	6	5	2	5	02127	East Springfie
729 - 763, 730 - 764	6	7	2	5	02127	from near 817
765 - 853, 766 - 854 855 - 941, 858 - 940	6 6	8 9	2 2	5 5	02127 02127	Washington St
855 - 941, 858 - 940	0	,	2	5	02127	*East Stough
East India Row, B.P., Public way, from						between 700
Atlantic Avenue between and opposite						Biosquare Driv
Broad Street and India Street to Milk Street opposite Old Atlantic Avenue.	3	6	1	1	02110	East Third Str
	5	0	1	1	02110	58 Dorchester
Eastland Road, W.R., Public way, from 16		_				after an interv
Bourne Street to 114 Bourne Street.	19	7	6	2	02130	Farragut Road. 401 - 441
East Lenox Street, B.P., Rox., Public way,						401 - 441 428 - 612
from 21 Fellows Street to between 1854						613 - 807
and 1888 Washington Street.	8	3	7	10	02118	816 - 860
*East Main Street, W.R., Private way,						Eastwood Circ
from Austin Street to Kingbird Road.	14	9	4	7	02124	19 Laurie Ave
Eastman Street Dor Dublic way from 664						Avenue.
Eastman Street, Dor., Public way, from 664 Columbia Road to 34 Elder Street.	7	10	7	3	02125	Eastwood Cou
				-		23 Eastwood C
Eastmont Road, H.P., Public way, from 53	18	19	5	8	02136	*Eastwood Pla
Dietz Road to opposite 53 Leighton Road.	10	19	5	0	02150	47 Eastwood (
East Newton Street, B.P., from Biosquare						feet southwest
Drive to 1562 Washington Street.						Estan Sausa
Public way, from 1562 Washington Street to 635 Albany Street.						Eaton Square Adams Street,
*Private way, from opposite 635 Albany						Street.
Street to Biosquare Drive.	8	2	2	1	02118	
						Eatonia Stree
East Ninth Street, S.B., Public way, from						Harvard Street 1 Street.
254 Dorchester Street to Mercer Street between East Eighth Street and Reverend						Public way, fr
Richard A. Burke Street.						Sorrento Stree
238 - 302, 239 - 253	7	5	2	5	02127	southwesterly.
265 - 301	7	6	2	5	02127	Private way, fro
Easton Avenue, H.P., Public way, from 61						to northeasterly
Dana Avenue to approximately 650 feet						Eden Street,
southwesterly.	18	18	5	8	02136	opposite 338
5						Street.
Easton Street, Bri., Public way, from 91 Franklin Street to 263 North Harvard						Edgar Street,
Street.	22	1	9	4	02134	opposite 20
				•		Parker Street.
East Second Street, S.B., Public way, from						Edgebrook Ro
opposite 11 Dorchester Street to 23 M Street and after an interval, from 40 N						10 Bonad Road
Street to 27 Farragut Road.						Edge Hill Stree
501 - 687, 502 - 688	6	5	2	5	02127	Gay Head Stree
701 - 899, 706 - 900	6	7	2	5	02127	2
908 - 950, 909 - 949	6	9	2	5	02127	Edgemere Roa
East Service Road, S.B., Public way, from						5140 Washing 90 feet southea
290 Congress Street to 145 Seaport						1 - 95, 2 -
Boulevard.	6	6	1	5	02210	110 - 154
						1

Wd Prec Dist PWD Zip

Street

Street	Wd	Prec	Dist	PWD	Zip
East Seventh Street, S.B., Public way, from 1812 Columbia Road to 108 G Street. 399 - 455, 400 - 480 480 ½ - 620, 481 - 617 632 - 678 633 - 809 680 - 776 778 - 830	7 7 6 7 6 6	3 2 6 1 8 9	2 2 2 2 2 2 2 2	5 5 5 5 5 5 5	02127 02127 02127 02127 02127 02127 02127
East Sixth Street, S.B., Public way, from Farragut Road near Columbia Road to 84 G Street. 409 - 479, 418 - 470 481 - 621 490 - 670, 627 - 675 682 - 778, 685 - 770 780 - 900, 781 - 885	7 7 6 6 6	3 2 6 8 9	2 2 2 2 2 2	5 5 5 5 5 5	02127 02127 02127 02127 02127 02127
<b>East Springfield Street,</b> B.P., Public way, from near 817 Harrison Avenue to 1718 Washington Street.	8	2	2	1	02118
*East Stoughton Street, B.P., from between 700 and 710 Albany Street to Biosquare Drive.	8	2	2	1	02118
East Third Street, S.B., Public way, from 58 Dorchester Street to 45 M Street and after an interval, from 56 N Street to 47 Farragut Road. 401 - 441, 402 - 422 428 - 612, 463 - 611 613 - 807, 614 - 810 816 - 860, 819 - 859	6 6 6	4 5 7 9	2 2 2 2	1 1 1 1	02127 02127 02127 02127 02127
Eastwood Circuit, W.R., Public way, from 19 Laurie Avenue to opposite 68 Laurie Avenue.	20	16	6	6	02127
<b>Eastwood Court,</b> W.R., Private way, from 23 Eastwood Circuit to southwesterly.	20	16	6	6	02132
<b>*Eastwood Place,</b> W.R., Private way, from 47 Eastwood Circuit to approximately 212 feet southwesterly.	20	16	6	6	02132
Eaton Square, Dor., at the junction of Adams Street, Bowdoin Street and Church Street.	15	3/4	3	3	02122
<ul> <li>Eatonia Street, Bri., from 316 North Harvard Street to opposite 27 West Sorrento Street.</li> <li>Public way, from of opposite 27 West Sorrento Street to approximately 180 feet southwesterly.</li> <li>Private way, from 316 North Harvard Street to northeasterly.</li> </ul>	22	1	9	4	02134
Eden Street, Chsn., Public way, from opposite 338 Main Street to 74 Russell Street.	2	6	1	1	02129
Edgar Street, Rox., Public way, from opposite 20 Annunciation Road to 520 Parker Street.	4	9	7	10	02120
Edgebrook Road, W.R., Public way, from 10 Bonad Road to 165 Russett Road.	20	19	6	6	02132
Edge Hill Street, Rox., Public way, from 18 Gay Head Street to 62 Round Hill Street.	10	6	6	2	02130
Edgemere Road, W.R., Public way, from 5140 Washington Street to approximately 90 feet southeast of 5 Willers Street. 1 - 95, 2 - 102 110 - 154	20 18	3 23	6	6	02132 02132
110 - 134	10	23	5	0	02132

Street	Wd	Prec	Dist	PWI	D Zip	Street	Wd	Prec	Dist	PWD	Zip
Edgemont Street, W.R., Public way, from 36 Ainsworth Street to 1021 South Street.	20	7	6	6	02131	Edwin Street, Dor., Public way, from 1818 Dorchester Avenue to opposite 66 Florida Street.	16	6	3	7	02124
*Edgerly Place, B.P., Private way, from opposite 39 Winchester Street to southeasterly.	5	1	2	1	02116	Egan Way, Bri., Public way, from 19 Malbert Road to opposite 31 Oakland Street.	22	10	9	4	02135
<b>Edgerly Road,</b> Rox., Public way, from 16 Haviland Street to opposite 14 Westland Avenue. <b>Note;</b> there is a portion of the original						<b>Egleston Square,</b> Rox., at the junction of Atherton Street, Columbus Avenue and Washington Street.	11	4/5	6/7	2	02119
Edgerly Road location remaining, from 49 Burbank Street to approximately 79 feet northeasterly, this portion is still a public						Egleston Street, W.R., Public way, from 200 Boylston Street to 100 School Street.	11	4	6	2	02130
way. 1 - 65, 2 - 44 48 - 64	4 4	6 5	8 7	10 10	02115 02115	Egremont Road, Bri., Public way, from opposite 44 Cummings Road to 30 Washington Street.	21	12	9	4	02146
Edgewater Drive, Dor., H.P., from 540 River Street to 51 Mattakeeset Street. Public way, from 540 River Street to 51 Mattakeeset Street.						<b>Eighth Street,</b> Chsn., Public way, from near 100 First Avenue to approximately 240 feet southeast of Flagship Avenue.	2	2	1	1	02129
Private way, from 51 Mattakeeset Street to southwesterly.	18	1	4	8	02126	<b>Eileen Circle,</b> Rox., Private way, from 285 Heath Street to northeasterly.	10	8	8	10	02130
<b>Edgeway Terrace,</b> H.P., W.R., Public way, from 71 Dale Street to approximately						*Elba Terrace, Dor., Private way, from 294 Bowdoin Street to northwesterly.	15	3	3	3	02122
1,200 feet southwesterly. Note; this terrace, is a public footway. *Edgewood Park, Rox., Private way, from	18	12	5	8	02131	<b>Elbert Street,</b> Rox., Public way, from opposite 50 Hazelwood Street to between and opposite 75 and 81 Humboldt Avenue.	12	6	7	10	02119
opposite 3 Edgewood Street to northeasterly.	12	4	7	10	02119	*Elbow Street, E.B., Private way, from 18 Chelsea Street to 23 Meridian Street.	1	4	1	9	02128
<b>Edgewood Street,</b> Rox., Public way, from 213 Blue Hill Avenue to 344 Warren Street.	12	4	7	10	02119	Elder Street, Dor., Public way, from 682 Columbia Road to 8 Humphreys Street.	7	10	7	3	02125
<b>Edinboro Street,</b> B.P., Public way, from 72 Beach Street to between 83 and 105 Essex Street.	3	8	2	1	02111	<b>Eldon Street,</b> Dor., Public way, from opposite 4 Rosseter Street to 198 Washington Street.	14	4	4	3	02121
Edison Green, Dor., Public way, from between 905 and 921 Dorchester Avenue to 10 Pond Street. Odd	7	9	2	3	02125	<b>Eldon Street,</b> W.R., Private way, from 15 Robken Road to Selwyn Street between Hazelmere Road and Robken Road.	20	1	5	6	02131
Even	13	7	3	3	02125	Eldora Street, Rox., Public way, from 162 Hillside Street to 8 Sunset Street.	10	4	8	10	02120
Edith Street, H.P., Public way, from 122 Beacon Street to 854 Metropolitan Avenue.	18	16	5	8	02136	Eldridge Road, W.R., Public way, from 264 Hyde Park Avenue to opposite 70 Patten					
<b>Edna Road,</b> Dor., Public way, from 63 Granite Avenue to approximately 350 feet northwesterly.	16	11	3	7	02124	Street. 1 - 9, 2 - 68 11 - 65	19 19	7 12	6 6	2 2	02130 02130
Edson Street, Dor., Public way, from opposite 53 Milton Avenue to 142 Norfolk Street.						Eleanor Street, Bri., Public way, from 614 Cambridge Street to opposite 58 Bidgement Street					
Odd Even	17 17	7 8	4 4	7 7	02124 02124	Ridgemont Street. Odd Even	21 21	9 6	9 9	4 4	02134 02134
Edson Street, H.P., Public way, from 28 Norton Street to approximately 179 feet southwest of 88 Chesterfield Street. 1 - 11, 6 - 18	18	19	5	8	02136	<b>Electric Avenue,</b> Bri., Public way, from Goodenough Street between Faneuil Street and North Beacon Street to 225 Parsons Street.	22	11	9	4	02135
<ul> <li>27 - 31</li> <li>*Edson Terrace, H.P., Private way, from 11 Edson Street to approximately 93 feet northwesterly.</li> </ul>	18 18	20 19	5 5	8	02136 02136	<b>Elene Street,</b> Dor., from 19 Alabama Street to the New Cavalry Cemetery. Public way, from 19 Alabama Street to					
Edward Everett Square, Dor., at the junction of Boston Street, Columbia Road, East Cottage Street and Massachusetts						opposite 3 Wabash Street. *Private way, from opposite 3 Wabash Street to the New Calvary Cemetery.	18	3	5	7	02126
Avenue. Edwardson Street, H.P., Public way, from		9/10	2/7	3	02125	<b>Elgin Street, W.R.</b> , Public way, from 2069 Centre Street to approximately 140 feet northwest of Hillcrest Street at the					
near 92 Ayles Road to 283 Wood Avenue.	18	15	5	8	02136	M.B.T.A. Railroad.	20	5	6	6	02132

Street	Wd	Prec	Dist	PW	D Zip	Street	Wd	Prec	Dist	PWD	Zip
Elinor Road, W.R., Private way, from 62 Grove Street to northeasterly. Odd	20	3	6	6	02132	Ellis Street, Rox., Public way, from opposite 41 Hawthorne Street to opposite 126 Thornton Street.	11	2	7	10	02119
Even	20	5	5	6	02132	Ellison Avenue, Dor., Public way, from 101 Gallivan Boulevard to 1162 Morton Street.	17	12	3	7	02126
<b>Eliot Place,</b> B.P., Private way, from 71 Stuart Street to northeasterly.	3	8	2	1	02116	Ellswood Street, W.R., Public way, from	17	12	3	/	02120
*Eliot Place, W.R., Private way, from 39 Eliot Street to northeasterly.	19	8	6	2	02130	440 Baker Street to approximately 320 feet southwesterly.	20	17	6	6	02132
Eliot Square, Rox. Note; see John Eliot Square.						<b>Ellsworth Street,</b> Dor., Public way, from between 1326 and 1342 Dorchester Avenue to 79 Freeport Street.	15	6	3	3	02122
<b>Eliot Street,</b> B.P., Public way, from 4 Columbus Avenue to Park Plaice.	5	1	2	1	02116	<b>Ellwood Street,</b> Chsn., from 20 Adams Street to 7 Putnam Street.					
Eliot Street, W.R., Public way, from 783 Centre Street to Pond Street between Burroughs Street and Dunster Road.	19	8	6	2	02130	Public way, from 7 Putnam Street to approximately 214 feet northeasterly. *Private way, from the end of the public way to 20 Adams Street.	2	1	1	1	02129
*Eliot Terrace, Rox., Private way, from 4 Centre Street to southeasterly.	9	5	7	10	02119	Elm Street, Chsn., Public way, from 69 High Street to near 256 Medford Street.					
<b>Elizabeth Street,</b> Dor., from 472 Norfolk Street to the M.B.T.A. Railroad. Public way, from 472 Norfolk Street to 50						1 - 39, 2 - 74 43 - 125, 76 - 130	2 2	5 4	1 1	1 1	02129 02129
Astoria Street. *Private way, from 50 Astoria Street to the M.B.T.A. Railroad. Odd	18	2	4	7	02126	<b>Elm Street,</b> Dor., Public way, from 13 Everett Street to approximately 276 feet southwest of 9 Ashland Street at the M.B.T.A. Railroad.	16	2	3	7	02122
Even	14	5	4	, 7	02120	Elm Street, H.P., Public way, from 70					
*Elkins Street, S.B., Private way, from 72 K Street to Summer Street between East First Street and Power House Street.	6	5	2	5	02127	Arlington Street to 67 West Street. Odd Even	18 18	15 14	5 5	8 8	02136 02136
Elko Street, Bri., Public way, from 747 Cambridge Street to 10 Sparhawk Street.	22	3	9	4	02135	<b>Elm Street,</b> W.R., Public way, from 105 Green Street to opposite 93 Sedgwick Street.					
Ellard Road, H.P., Public way, from between 64 and 76 Ayles Road to 253	10	1.5	~	0	00126	1 - 73, 2 - 96 83 - 95	19 19	6 9	6 6	2 2	02130 02130
Wood Avenue. *Ellerton Road, W.R., Private way, from	18	15	5	8	02136	<b>Elmdale Street,</b> Dor., Public way, from 416 Adams Street to 72 King Street.	16	5	3	7	02122
20 Cheriton Road to approximately 306 feet southwesterly at the Cemetery.	20	3	6	6	02132	Elmer Road, Dor., Public way, from 653 Adams Street to 10 Carruth Street.	16	8	3	7	02124
*Ellery Court, S.B., Private way from 40 Ellery Street to northeasterly.	7	6	2	5	02127	Elm Hill Avenue, Rox., Public way, from 218 Seaver Street to 545 Warren Street. 1 - 81	12	9	7	10	02121
<b>Ellery Street,</b> S.B., from 25 Boston Street to approximately 153 feet north of 29 Dexter Street.						2 - 76 78 - 124, 85 - 129	12 12 12	2 7	7 7 7	10 10 10	02121 02121 02121
Public way, from 25 Boston Street to 29 Dexter Street. *Private way, from 29 Dexter Street to	_			_		<b>Elm Hill Entrance</b> , W.R., from opposite 218 Seaver Street at Elm Hill Avenue to Old Trail Road (within Franklin Park).					
approximately 153 feet northerly. Ellet Street, Dor., Public way, from 144 Adams Street to approximately 95 feet	7	6	2	5	02127	<b>Note;</b> this entrance, into Franklin Park, is under the care, control and custody of the Boston Parks and Recreation Department.	12	7	7	3	02121
northeasterly and after an interval, from a point approximately 91 feet southwest of 1345 Dorchester Avenue to 1345 Dorchester Avenue.	15	9	3	3	02122	<b>Elm Hill Park</b> , Rox., Public way, from 552 Warren Street to approximately 505 feet southeasterly.	12	2	7	10	02121
Ellington Street, Dor., Public way, from 624 Blue Hill Avenue to near 15 Greenwood Street.	15	,	5	5	02122	<b>Elmhurst Street,</b> Dor., Public way, from 103 Norfolk Street to 108 Southern Avenue.	17	5	4	7	02124
1 - 61, 2 - 60 64 - 152, 65 - 143	14 14	3 6	4 4	3 3	02121 02121	Elmira Street, Bri., Public way, from 274 Market Street to 68 Murdock Street. Odd	22	3	9	4	02135
<b>Ellingwood Street,</b> Rox., Private way, from 4 Estey Street to northwesterly.	10	8	8	10	02120	Even Elm Lawn, Dor., Public way, from opposite	22	6	9	4	02135
Ellis Street, H.P., Public way, from 24 Hillis Road to 1539 River Street.	18	19	5	8	02136	291 Centre Street to approximately 237 feet northeasterly.	16	4	3	7	02122

Street	Wd	Prec	Dist	PW	D Zip	Street	Wd	Prec	Dist	PWD	Zip
Elmont Street, Dor., Public way, from 30 Vassar Street to 7 Waterlow Street.	14	2	4	3	02121	<b>Emmons Street,</b> E.B., Public way, from 28 Chelsea Street to 75 Paris Street.	1	4	1	9	02128
Elmore Street, Rox., Public way, from 215 Walnut Avenue to 2806 Washington Street. 1 - 59 2 - 22 24 - 60	11 11 12	3 2 3	7 7 7	10 10 10	02119 02119 02119	<b>Emmonsdale Road,</b> W.R., Public way, from 34 Linnet Street to 81 Martin Street. 1 - 39, 2 - 66 43 - 87, 66 - 86	20 20	14 10	6 6	6 6	02132 02132
Elmwood Street, Rox., Public way, from 1 Malcolm X Boulevard to 291 Roxbury Street. Odd Even	9	5 4	, 7 7	10 10 10	02119 02120 02120	<ul> <li>Empire Street, Bri., from 5 Hooker Street to approximately 271 feet northeast of North Harvard Street.</li> <li>Public way, from near 510 Lincoln Street to approximately 271 feet northeast of North Harvard Street.</li> </ul>					
<b>Elton Street,</b> Dor., Public way, from 1078 Dorchester Avenue to 22 Sagamore Street.	13	9	3	3	02125	*Private way, from 5 Hooker Street to near 510 Lincoln Street.	22	1	9	4	02134
Elven Road, W.R., Public way, from near 105 Brookway Road to 3952 Washington Street.	19	11	5	2	02131	<b>Emrose Terrace,</b> Dor., Public way, from 119 Magnolia Street to approximately 190 feet northwesterly.	13	4	7	3	02125
Elwell Road, W.R., Public way, from near 119 Allandale Street to approximately 308	10		ć			*Endicott Court, B.P., Private way, from 178 Endicott Street to southwesterly.	3	4	1	1	02113
feet northwesterly. <b>Elwyn Road,</b> Dor., Public way, from 525 Park Street to approximately 103 feet northwest of 41 Kenberma Road.	19 17	2	6	2	02130 02124	Endicott Street, B.P., Public way, from 283 Causeway Street to near 28 Cross Street. 1 - 67, 2 - 50 52 - 220, 73 - 225	3 3	3 4	1 1	1 1	02113 02113
Ely Road, Dor., Public way, from opposite 19 Frederika Street to Kenmare Road.	16	ı 11	4	3 7	02124	*Endicott Terrace, Dor., Private way, from 1653 Dorchester Avenue to northwesterly.	16	3	3	7	02122
<ul> <li>Embankment Road, B.P., from 100 Beacon Street to 160 Charles Street.</li> <li>Note; this is a park road, under the care, control and custody of the D.C.R.</li> <li>Note; the portion of Embankment Road, from near 96 Beacon Street to 165 Mt.</li> <li>Vernon Street, was name changed to David</li> </ul>						<ul> <li>Enfield Street, W.R., Public way, from 90 Robinwood Avenue to 47 Spring Park Avenue.</li> <li>Englewood Avenue, Bri., Public way, from 332 Chestnut Hill Avenue to the Boston and Brookline Boundary Line.</li> <li>Note; addresses: 1 - 37, 2 - 36; are within</li> </ul>	19	4	6	2	02130
G. Mugar Way. Embassy Road, Bri., Public way, from 183 Chestnut Hill Avenue to opposite 5	5	5	8	1	02114	the Town of Brookline. 38 - 106, 39 - 93 101 - 117, 116 - 140 125 - 145	21 21 21	14 15 16	9 9 9	4 4 4	02135 02135 02135
Chiswick Terrace. <b>Emelia Terrace,</b> W.R., Public way, from opposite 103 Willow Street to approximately 250 feet southwesterly.	22 20	9 18	9 6	4	02135 02132	<b>Enneking Parkway,</b> H.P., W.R., from 82 Gordon Avenue through the Stony Brook Reservation to Washington Street opposite 2 La Grange Street and also to opposite		10	,	·	02100
<b>Emerald Court,</b> B.P., Public way, from Shawmut Avenue between East Berkeley Street and Millicent Way to approximately 350 feet northwesterly and northeasterly.	5	1	2	1	02118	4635 Washington Street at the West Roxbury Parkway. <b>Note;</b> this is a park road, under the care, control and custody of the D.C.R.	18	19	5	8	02136
<b>Emerson Place,</b> B.P., Private way, from Blossom Street to northerly. <b>Note;</b> this place, is not for public use.	3	5	8	1	02114	Ennis Road, W.R., Public way, from 26 School Street to approximately 370 feet southwesterly.	11	5	7	2	02119
Emerson Street, S.B., Public way, from 22 Dorchester Street to 99 M Street. 1 - 117	6	4	2	5	02127	<b>Enterprise Street,</b> Dor., Public way, from 195 Boston Street to 79 Clapp Street.	7	8	2	3	02125
2 - 212, 133 - 199 225 - 275, 234 - 324 281 - 323	6 6 6	5 7 6	2 2 2	5 5 5	02127 02127 02127 02127	<b>Epping Street,</b> Dor., Public way, from 26 Norfolk Street to opposite 622 Washington Street.	17	8	4	7	02124
*Emery Road, Bri., Private way, from 449 Cambridge Street to near 32 Rugg Road.	22	2	9	4	02134	Eric Road, Bri., Public way, from 65 Adamson Street to 274 Lincoln Street.	22	2	9	4	02134
<b>Emmet Place,</b> E.B., Private way, from 17 Everett Street to 37 Everett Street.	1	3	1	9	02128	<b>Ericsson Street,</b> Dor., Public way, from opposite 74 Lawley Street to 192 Walnut Street.	16	10	3	7	02122
*Emmet Street, H.P., Private way, from 30 Hale Street to northwesterly.	18	12	5	8	02136	*Erie Place, W.R., Private way, from 70 School Street to southwesterly.	11	5	7	2	02119
Emmet Street, S.B., Public way, from 613 East Second Street to 524 East Third Street.	6	5	2	5	02127						

Street	Wd	Prec	Dist	PW	D Zip	Street	Wd	Prec	Dist	PWD	Zip
Erie Street, Dor., Public way, from near 40 Glenway Street to 181 Washington Street.	14	4	4	2	02121	<b>Eugene Circle</b> , Rox., Private way, from between 251 and 283 Heath Street to	10	0	0	10	02120
1 - 23 2 - 14	14 14	4 2	4 4	3 3	02121 02121	northeasterly.	10	8	8	10	02130
2 - 14 16 - 158, 29 - 89	14	7	4	3	02121	Eugenia Road, W.R., Public way, from 350					
93 - 143	14	3	4	3	02121	Beech Street to 181 Walworth Street.	20	9	5	6	02131
Erie Street, H.P., Private way, from between and opposite 490 and 570 Truman Parkway to between and opposite 490 and 570 Truman Parkway.	18	16	5	8	02136	<b>Eulita Terrace,</b> Bri., Public way, from 115 Union Street near 56 Chestnut Hill Avenue to opposite 56 Winship Street.	22	3	9	4	02135
<b>Ernest Avenue,</b> H.P., Public way, from 1900 River Street to 2 West Milton Street.						<b>Eunice Street,</b> Dor., Public way, from 170 Bowdoin Street to approximately 235 feet northwesterly.	15	2	4	3	02122
1 - 29, 2 - 30 33 - 49, 34 - 50	18 18	20 19	5 5	8 8	02136 02136	Eustis Square, Rox. Note: see Governor Eustis Square.					
Ernst Street, Rox., Public way, from between 60 and 70 Bragdon Street to 61 West Walnut Park.	11	4	6	10	02119	<b>Eustis Street,</b> Rox., Public way, from 24 Magazine Street to 2128 Washington					
						Street.					
<b>Errol Street,</b> Dor., Private way, from 606 Harvard Street to 39 Westmore Road.	14	8	4	7	02126	1 - 111, 2 - 100 116 - 306, 117 - 173	8 8	4 3	7 7	10 10	02119 02119
Eskridge Street, Dor., Private way, from 37						185 - 305	8	7	7	10	02119
Maryknoll Street to northwest of 28 Freeland Street.	18	1	4	7	02126	<b>Euston Path</b> , Bri., Private way, from 38 Euston Road to 93 Nottinghill Road.	21	11	9	4	02135
Esmond Street, Dor., Public way, from 750 Blue Hill Avenue to 183 Harvard Street.	14	7	4	3	02121	<b>Euston Road,</b> Bri., Public way, from 1695 Commonwealth Avenue to 108 Washington Street.					
<b>Essex Street,</b> B.P., Public way, from near 695 Atlantic Avenue to 622 Washington Street.	3	8	2	1	02111	1 - 85, 2 - 100 91 - 99	21 21	11 10	9 9	4 4	02135 02135
Essex Street, Chsn., Public way, from 358 Main Street to Rutherford Avenue between Baldwin Street and West School Street.	2	6	1	1	02129	<b>Eutaw Street,</b> E.B., Public way, from between 315 and 327 Border Street to 85 White Street.		_			
<b>Estabrook Road,</b> Rox., Public way, from Dewitt Drive between Ruggles Street and 759 Shawmut Avenue to 759 Shawmut						1 - 99, 2 - 98 100 - 124, 101 - 145 <b>Evandale Terrace,</b> Dor., Public way, from	1	7 8	1	9 9	02128 02128
Avenue.	9	5	7	10	02120	257 Savin Hill Avenue to approximately 285 feet northeasterly.	13	10	3	3	02125
<b>Estella Street,</b> Dor., Public way, from between 520 and 536 Harvard Street to 607 Morton Street.	14	11	4	7	02126	<b>Evans Road,</b> Bri., Public way, from 63 Corey Road to the Boston and Brookline	_		9	4	
*Estes Avenue, Dor., Private way, from 50 Wilrose Street to northeasterly.	15	1	3	3	02121	Boundary Line. Evans Street, Dor., Public way, from 83	21	12	9	4	02146
Estey Street, Rox., Public way, from 170 Fisher Avenue to 103 Lawn Street.	10	8	8	10	02120	Milton Avenue to 884 Morton Street. 1 - 67 2 - 130, 71 - 137	17 17	7 10	4 4	7 7	02124 02124
<b>Esther Road,</b> W.R., Public way, from 3 Greaton Road to approximately 165 feet northeast of 25 Russett Road.	20	7	6	6	02132	<b>Evans Way</b> , Rox., from near 230 Fenway to near 555 Huntington Avenue. <b>Note;</b> this is a park road, under the care,	1,	10	·	,	
<b>Estrella Street,</b> Rox., Public way, from 298 Centre Street to opposite 47 Priesing Street.	10	7	7	10	02130	control and custody of the Boston Parks and Recreation Department.	4	10	8	10	02115
<b>Ethel Street,</b> W.R., Public way, from opposite 121 Augustus Avenue to approximately 70 feet southeast of 20						Evelyn Street, Dor., Public way, from 1282 Blue Hill Avenue to 529 Norfolk Street. Odd Even	18 14	2	4 4	7 7	02126
Granada Avenue.	18	10	5	6	02131		14	14	4	/	02126
<b>Etna Street,</b> Bri., Public way, from 156 North Beacon Street to approximately 208 feet southwest of Elmira Street.						<ul><li>Everdean Street, Dor., Public way, from 333 Freeport Street to 110 Victory Road.</li><li>Everett Avenue, Dor., Public way, from 26</li></ul>	16	2	3	7	02122
1 - 87, 2 - 88 93 - 107, 94 - 108	22 22	6 3	9 9	4 4	02135 02135	Jerome Street to 75 Stoughton Street. Odd Even	13 13	5 6	7 3	7 7	02125 02125
<b>Euclid Street,</b> Dor., Public way, from 659 Washington Street to opposite 31 Withington Street.	17	8	4	7	02124	*Event Court, E.B., Private way, from 248 Everett Street to northeasterly.	13	0	3	9	02123
<b>Euclid Street,</b> H.P., Private way, from 15 Poydras to Neponset River Reservation.	18	5	5	8	02126	*Everett Place, E.B., Private way, from 240 Everett Street to northeasterly.	1	1	1	9	02128
						1					

Street	Wd I	Prec	Dist	PWI	) Zip	Street	Wd	Prec	Dist	PWD	Zip
*Everett Square, Bri., Private way, from 38 Westford Street to northeasterly.	22	2	9	4	02134	<b>Everett Street,</b> E.B., Public way, from 17 Jeffries Street to 81 Orleans Street.				0	00100
Everett Square, Dor. Note; see Edward Everett Square.						1 - 59 2 - 150 61 - 265, 152 - 264	1 1 1	3 2 1	1 1 1	9 9 9	02128 02128 02128
<b>Everett Square,</b> H.P., at the junction Fairmount Avenue, Central Avenue and River Street.	18 1	3/18	5	8	02136	<b>Everett Street,</b> H.P., Public way, from 26 Central Avenue to 1220 Hyde Park Avenue.	18	13	5	8	02136
<b>Everett Street,</b> Bri., Public way, from 31 North Beacon Street to 1200 Soldiers Field Road						<b>Everett Street, W.R.</b> , Public way, from 142 Carolina Avenue and Williams Street to Elm opposite 102 Seaverns Avenue.	19	6	6	2	02130
<b>Note:</b> there is a portion of Everett Street, from near 33 Everett Street, that runs parallel, with the other portion of Everett Street (the portion of Everett Street that goes over the Massachusetts Turnpike) and						Evergreen Street, Rox., Public way, from 99 Day Street to 246 South Huntington Avenue. Odd Even	10 10	8 9	8 6	2 2	02130 02130
ends at the southerly side of the Massachusetts Turnpike. It is also the same situation on the northerly side of the						<b>Everton Street,</b> Dor., Public way, from 280 Geneva Avenue to 92 Olney Street.	15	2	4	3	02121
Massachusetts Turnpike. This portion of Everett Street, also runs parallel, with the other portion of Everett Street (the portion						*Ewer Street, S.B., Private way, from 24 Damrell Street to 135 West Ninth Street.	7	5	2	5	02127
of Everett Street that goes over the Massachusetts Turnpike) and goes from near 171 Everett Street to 214 Lincoln						<b>Exchange Place,</b> B.P., Public way, from 50 Congress Street to Kilby Street between State Street and Water Street.	3	6	1	1	02109
Street. <b>Note;</b> the portion of Everett Street, from 1200 Soldiers Field Road to 293 Western						<b>Exeter Plaza,</b> B.P., at the junction of Boylston Street and Exeter Street.	5	7	8	1	02116
Avenue, is under the care, control and custody of the D.C.R. 1 - 287, 140 - 286 2 - 128 From Soldiers Field Road to Western	22 22	2 5	9 9	4 4	02134 02135	<b>Exeter Street,</b> B.P., from Back Street between Dartmouth Street and Fairfield Street to 51 Huntington Avenue. Public way, from 282 Beacon Street to 51					
Avenue, Odd.	22	1	9	4	02135	Huntington Avenue. *Private way, from Back Street between					
From Soldiers Field Road to Western Avenue, Even.	22	5	9	4	02135	Dartmouth Street and Fairfield Street to 282 Beacon Street.	_				
<b>Everett Street,</b> Dor., Public way, from opposite 10 Mill Street to opposite 17 Park						1 - 29 2 - 44	5 5	8 7	8 8	1 1	02116 02116
Street.	16	2	3	7	02122	45 - 101, 46 - 102	4	2	2	1	02116
						1					



Street	Wd	Prec	Dist	PW	D Zip	Street	Wd	Prec	Dist	PWD	Zip
<b>F Street,</b> S.B., Public way, from 200 West Eighth Street to 361 West First Street.	_	_		_		Fairview Street, W.R., Public way, from the Arnold Arboretum opposite 2 Mendum	20	4	-	ſ	02121
1-75 2-38	7 6	5 2	2 2	5 5	02127 02127	Street to 817 South Street.	20	4	5	6	02131
46-184	6	3	2	5	02127	Fairway Street, Dor., Public way, from					
77-111	7	4	2	5	02127	1617 Blue Hill Avenue to opposite 885	10	4		7	02126
115-221, 186-222	6	4	2	5	02127	Cummins Highway.	18	4	4	7	02126
Fabyan Street, Dor., Public way, from 1029 Blue Hill Avenue to 400 Harvard Street.	14	11	4	7	02124	*Falcon Lane, W.R., Private way, from east of West Main Street to west of West Main Street.	14	9	4	7	02124
*Factory Street, H.P., Private way, from 1351 Hyde Park Avenue to the M.B.T.A. Railroad.	18	18	5	8	02136	Falcon Street, E.B., Public way, from 425 Border Street to between 6 and 24 Glendon Street.		,	·	,	02121
<b>Fairbanks Street,</b> Bri., Public way, from 304 Faneuil Street to 533 Washington Street.	22	7	9	4	02135	1 - 135, 2 - 136 137 - 207, 138 - 208	1 1	8 9	1 1	9 9	02128 02128
<b>Fairbury Street,</b> Rox., Public way, from 170 Blue Hill Avenue to opposite 38 Rand	22	,	,	7	02155	Falkland Street, Bri., Public way, from 42 Brooksdale Road to 187 Faneuil Street.	22	11	9	4	02135
Street. Fairfax Street, Dor., Public way, from 23	13	1	7	3	02125	<b>*Fall Road,</b> W.R., Private way, from between and opposite 201 and 221 Cottage Road to 19 Overlook Road.	20	15	6	6	02132
Beaumont Street to 34 Carruth Street. Fairfield Place, B.P., Private way, from 10	16	8	3	7	02124	Faneuil Street, Bri., Public way, from 235 Market Street to 639 Washington Street at					
Harris Street to northeasterly.	3	1	1	1	02109	Oak Square.			~		0010-
Fairfield Street, B.P., from Back Street						1 - 93, 2 - 148	22 22	12 11	9 9	4 4	02135 02135
between Exeter Street and Gloucester						95 - 205, 164 - 188 192 - 288, 211 - 413	22	10	9	4	02135 02135
Street to 795 Boylston Street.						294 - 406	22	7	9	4	02135
Public way, from 332 Beacon Street to 795 Boylston Street.						415 - 431	22	13	9	4	02135
*Private way, from Back Street between Exeter Street and Gloucester Street to 332 Beacon Street.	5	8	8	1	02116	Faneuil Hall Marketplace, B.P., bounded by Chatham Street, Clinton Street,		-			
	5	0	0	1	02110	Commercial Street, Faneuil Hall Square and North Street.	3	6	1	1	02109
<b>Fairland Street</b> , Rox., Public way, from 66 Moreland Street to opposite 94 Mt. Pleasant Avenue.			_			<b>Faneuil Hall Square,</b> B.P., bounded by Chatham Street, Clinton Street, Congress	J	0	1	1	02109
1 - 15	8	4	7	3	02119	Street, Dock Square, Faneuil Hall	_				
2 - 30 19 - 37	8 12	7 1	7 7	3 3	02119 02119	Marketplace and North Street.	3	6	1	1	02109
19 - 57	12	1	/	3	02119	*Fan Pier Boulevard, S.B., Private way,					
Fairlane Road, W.R., Public way, from 2473 Centre Street to 54 New Haven Street.	20	15	6	6	02132	from Seaport Boulevard to approximately 148 feet northeast of Liberty Drive.	6	1	2	5	02210
*Fairlawn Avenue, Dor., Private way, from opposite 15 Bismarck Street to 61			-			<b>Faraday Street,</b> H.P., Public way, from 880 Truman Parkway to the Boston and Milton Boundary Line.	18	17	5	8	02136
Greenfield Road. <b>Fairmount Avenue,</b> H.P., Public way, from	18	21	5	8	02126	Fargo Street, S.B., Public way, from 437 D Street to Summer Street between D Street					
1178 River Street at Everett Square to the Boston and Milton Boundary Line.						and Pappas Way.		1	•	~	00010
1 - 169	18	18	5	8	02136	1 - 69, 2 - 70 73 - 149, 74 - 150	6 6	1 4	2 2	5 5	02210 02210
2 - 116	18	13	5	8	02136	/3 - 149, /4 - 150	0	4	2	5	02210
124 - 310, 173 - 311 <b>*Fairmount Court,</b> H.P., Private way, from	18	16	5	8	02136	<b>Farmington Road,</b> W.R., Public way, from 560 Veterans of Foreign Wars Parkway to opposite 100 Westover Street.	20	20	6	6	02132
between and below 99 and 165 Fairmount Avenue to southeasterly and southwesterly.			_			<b>Farnham Street,</b> Rox., from 68 Hampden	20	20	0	0	02132
From southeast of Fairmount Avenue. From southwest of Fairmount Avenue.	18 18	16 18	5 5	8 8	02136 02136	Street to 100 Magazine Street. Public way, from 68 Hampden Street to near 73 Reading Street.					
Fairmount Street, Dor., Public way, from 988 Morton Street to 871 Washington Street.						*Private way, from near and opposite 73 Reading Street to 100 Magazine Street. 1 - 63, 2 - 62	8	3	7	10	02119
1 - 93, 2 - 98	17	4	3	7	02124	66 - 100, 67 - 111	8	6	7	10	02119
97 - 209, 102 - 210	17	12	3	7	02124	Farnsworth Street, S.B., Private way, from					
<b>Fairview Avenue,</b> H.P., Public way, from River Street near Alvarado Avenue opposite 75 Turtle Pond Parkway to the						<b>Farquhar Street, S.B.</b> , Firvate way, from 344 Congress Street to northeasterly. <b>Farquhar Street,</b> W.R., Public way, from	6	1	2	5	02210
Fairview Cemetery.	18	19	5	8	02136	1480 Centre Street to 893 South Street.	20	1	5	6	02131

Street	Wd	Prec	Dist	PWI	D Zip	Street	Wd	Prec	Dist	PWD	Zip
Farragut Road, S.B., Public way, from Columbia Road at East Sixth Street to opposite 940 East First Street.	6	9	2	5	02127	*Federal Court, B.P., Private way, from 115 Federal Street to Milton Avenue.	3	6	1	1	02110
<ul> <li>*Farragut Street, W.R., Private way, from 460 Baker Street to approximately 440 feet southwesterly.</li> </ul>		17	6	6	02127	Federal Street, B.P., Public way, from 75 Milk Street to Summer Street near 265 Purchase Street.	3	6	1	1	02110
<b>Farrar Avenue,</b> H.P., Public way, from 83 Tacoma Street to 129 Wood Avenue.	18	8	5	8	02132	Fellows Street, B.P., Rox., Public way, from 10 Northampton to approximately 64 feet southwest of East Lenox.	8	3	7	1	02119
Farrin Street, H.P., Public way, from 102 Chesterfield Street to approximately 254				_		*Fellsway Street, Dor., Private way, from 951 Adams Street to 1 Milton Street.	16	11	3	7	02124
feet southwesterly. <b>Farrington Avenue,</b> Bri., Public way, from 58 Harvard Avenue to 29 Linden Street.	18 21	20 4	5 9	8	02136 02134	*Fencourt Street, Rox., Private way, from between 218 and 238 Hemenway Street to between 393 and 407 Huntington Avenue.	4	9	7	10	02115
<b>Farwell Avenue</b> , H.P., Public way, from 143 Milton Avenue to 54 Summit Street.		- 16	5	8	02134	Fendale Avenue, Dor., Public way, from opposite 8 Nevada Street to 913	·	-			02110
Father Anthony Songin Way, S.B., Public way, from 38 Boston Street to 635						Washington Street. <b>Fenelon Street,</b> Dor., Public way, from opposite 14 Merrill Street to 163	17	4	3	7	02124
Dorchester Avenue. <b>Father Francis J. Gilday Street,</b> B.P., Public way, from 30 East Concord Street to	7	8	2	5	02127	Washington Street. Feneno Terrace, Bri., Public way, from 42	14	4	4	3	02121
11 East Newton Street. 1 - 87, 2 - 86 89 - 123, 108 - 134	8 8	3 4	7 7	1 1	02118 02118	Brainerd Road to the Boston and Brookline Boundary Line. Odd	21	8	9 9	4	02134
<b>*Faulkner Circle,</b> Dor., Private way, from 21 Faulkner Street to the M.B.T.A.	0	-	,	1	02110	Even <b>*Fenner Street,</b> Rox., Private way, from 6	21	5	9	4	02134
Railroad. Faulkner Street, Dor., Public way, from	16	1	3	7	02122	Cardington Street to northwest of 6 Dunford Street. Fenno Street, Rox., Public way, from	11	3	7	10	02119
1491 Dorchester Avenue to near 24 Freeman Street.	16	1	3	7	02122	opposite 69 Walnut Avenue to approximately 210 feet southeasterly.	12	1	7	3	02119
Faunce Road, Dor., Public way, from 48 Fremont Street to 2 Merola Park and 244 West Selden Street. 1 - 47	18	4	4	7	02126	<b>Fensmere Road,</b> W.R., Public way, from Deldorf Street at the rear of 166 Woodley Avenue to opposite 35 Willers Street.	20	3	6	6	02132
20 - 60 53 - 55	18 18	2 1	4 4	, 7 7	02126 02126 02126	Fenton Street, Dor., Public way, from opposite 18 Clayton Street to 14 Duncan Street.	15	6	3	3	02122
<b>Favre Street,</b> Dor., Public way, from 760 Cummins Highway to approximately 277 feet northeast of 19 Messinger Street.	10		_	_		Fenway, Rox., from 1154 Boylston Street to near 274 Brookline Avenue.	15	U	5	5	02122
1 - 69, 2 - 70 73 - 89, 74 - 90 <b>Fawndale Road,</b> W.R., Public way, from 49	18 18	21 3	5 5	7 7	02126 02126	Note; this is a park road, under the care, control and custory of the D.C.R. 2 - 114	4	7	8	10	02215
Stellman Road to 4062 Washington Street. Odd Even	19 19	13 11	5 5	2 2	02131 02131	120 - 238 274 - 450 <b>Fenwick Place,</b> Rox., Public way, from 58	4 4	9 10	7 8	10 10	02215 02215
<b>*Faxon Street,</b> Rox., Private way, from 1457 Tremont Street to approximately 120	1)	11	5	2	02151	Circuit Street to approximately 120 feet westerly.	9	5	7	10	02119
feet northeasterly. <b>Fay Street,</b> B.P., Public way, from 105 East	10	2	8	10	02120	<b>Fenwood Road,</b> Rox., Public way, from Brookline Avenue between Francis Street and Riverway to 747 Huntington Avenue.		_			
Berkeley Street to 409 Harrison Avenue. <b>Fayette Street,</b> B.P., Public way, from 121 Charles Street South to Marginal Road	3	7	2	1	02118	1 - 57, 2 - 24 30 - 114, 63 - 113 <b>Fermoy Heights Avenue,</b> W.R., Public way,	10 10	3 4	8 8	10 10	02115 02115
between Arlington Street and Tremont Street.	5	1	2	1	02116	from Franklin Hill Avenue to Franklin Hill Avenue.	14	9	4	7	02124
<b>Fayston Street,</b> Dor., Rox., Public way, from 310 Blue Hill Avenue to between 7 and 21 Mascoma Street.						<b>Fern Street,</b> Bri., Public way, from 116 Franklin Street to opposite 8 Holton Street.	22	2	9	4	02134
Odd Even	14 13	1 1	4 7	3 3	02121 02121	<b>Fernald Terrace,</b> Dor., Public way, from 394 Quincy Street to approximately 415 feet northeasterly.	15	4	7	3	02125
<b>Faywood Avenue,</b> E.B., Public way, from 29 Orient Avenue to near 255 Orient Avenue.	1	14	1	9	02128	<b>Fernboro Street,</b> Dor., Public way, from opposite 89 Intervale Street to 55 Lawrence Avenue.	14	1	4	3	02121

Street	Wd	Prec	Dist	PW	D Zip	Street	Wd	Prec	Dist	PWD	Zip
Ferncroft Road, W.R., Public way, from 182 Corey Street to opposite 20 Kirk Street.	20	12	6	6	02132	<b>Fisher Road,</b> W.R., Private way, from opposite 111 Grove Street to northeasterly.	20	3	6	6	02132
Ferndale Street, Dor., Public way, from 119 Norfolk Street to 124 Southern Avenue.	17	5	4	7	02122	<b>Fiske Terrace,</b> Bri., Public way, from 18 Brainerd Road to the Boston and Brookline Boundary Line.	21	5	9	4	02134
<b>Fernwood Road,</b> W.R., Public way, from 295 La Grange Street to 32 Landseer Street.	20	14	6	10	02132	<b>Fiske's Wharf</b> , B.P., Private way, from 455 Commercial Street to northeasterly.	3	2	1	1	02109
Ferrin Street, Chsn., Public way, from 108 Bunker Hill Street to approximately 445	20	14	U	10	02152	Fitzgerald Expressway, B.P. Note; see John F. Fitzgerald Expressway.					
feet southeasterly and after an interval, from a point approximately 140 feet northwest of Lowney Way to Lowney Way.	2	2/4	1	1	02129	Flagship Avenue, Chsn., Public way, from 197 Eight Street to approximately 555 feet southwesterly and southeasterly.	2	2	1	1	02129
Ferrin Way, Chsn., Public way, from 75						*Flaherty Way, S.B., Private way, from 59 B Street to 200 D Street. 14 - 74	6	1	2	5	02127
Ferrin Street to Hickory Avenue at the rear of 86 Bunker Hill Street.	2	4	1	1	02129	14 - 74 111 - 175	6 6	1 2	2 2	5 5	02127
Fessenden Street, Dor., Public way, from 1294 Blue Hill Avenue to 557 Norfolk Street.	18	2	4	7	02126	Flavia Street, Dor., Public way, from 71 Chickatawbut Street to 73 Oakton Avenue.	16	9	3	7	02122
*Fidelis Way, Bri., Private way, from 1542 Commonwealth Avenue to 135 Washington						Fleet Street, B.P., Public way, from 252 Commercial Street to 361 Hanover Street. 1 - 7	3	3	1	1	02113
Street. Odd Even	21 21	9 10	9 9	4 4	02135 02135	2 - 32, 9 - 29 31 - 61, 34 - 66	3 3	1 1	1 1	1 1	02113 02109
<b>Fid Kennedy Avenue,</b> S.B., Private way, from Dolphin Way to approximately 2,450	21	10	,	4	02155	*Fleet Street, H.P., Private way, from 55 Milton Street to 166 Readville Street.	18	20	5	8	02136
feet westerly.	6	1	2	5	02210	Fletcher Street, W.R., Public way, from 81 Montclair Avenue to 909 South Street.					
Field's Corner, Dor., at the junction of Adams Street and Dorchester Avenue.	15	6/9	3	3/7	02122	1 - 129, 2 - 106 110 - 130	20 20	1 6	5 6	2 2	02131 02131
<b>*Field's Court,</b> Dor., Private way, from 65 Willow Court to northeasterly.	7	8	2	3	02125	*Flint Place, S.B., Private way, from 124 Marine Road to northerly.	7	1	2	5	02127
Fieldmont Street, H.P., Public way, from opposite 130 Bradlee Street to approximately 150 feet southeasterly.	18	8	5	8	02136	Flint Street, Dor., Public way, from 434 Norfolk Street to approximately 416 feet southeasterly at the M.B.T.A. Railroad.	14	5	4	7	02126
<b>Fifield Street,</b> Dor., Public way, from 12 Church Street to 7 Winter Street.	15	4	3	3	02122	Flood Square, S.B., at the junction of East Broadway, Emerson Street and I Street.	6	4/5	2	5	02127
<b>Fifth Avenue,</b> Chsn., Public way, from opposite 114 Sixteenth Street to 6 Thirteenth Street.	2	2	1	1	02129	*Floral Place, H.P., Private way, from 43 Williams Avenue to southwesterly.	18	18	5	8	02136
<b>Fifth Street,</b> Chsn., Public way, from 93 Chelsea Street to First Avenue.	2	2	1	1	02129	<b>Florence Street,</b> W.R., from 415 Hyde Park Avenue to the M.B.T.A. Railroad and after an interval, from 179 Brown Avenue at 2					
<b>*Filomena Road,</b> W.R., Private way, from 19 Hayes Road to approximately 215 feet northeasterly.	20	2	5	6	02131	Blakemore Street to opposite 79 Poplar Street. Public way, from 179 Brown Avenue at 2					
<b>First Avenue,</b> Chsn., from Fifth Street to Sixteenth Street.						Blakemore Street to opposite 79 Poplar Street. *Private way, from 415 Hyde Park Avenue					
Public way, from Fifth Street to Thirteenth Street. Private way, from Thirteenth Street to						to the M.B.T.A. Railroad. 1 - 49, 2 - 52, 201 - 231	19	10	5	2	02131
Sixteenth Street.	2	2	1	1	02129	60 - 220, 63 - 195 From Hyde Park Avenue to the	19	13	5	2	02131 02131
<b>Firth Road,</b> W.R., Public way, from opposite 137 Florence Street to 4140 Washington Street.	19	13	5	2	02131	M.B.T.A. Railroad. <b>Florian Street,</b> W.R., Public way, from 398 Hyde Park Avenue to 25 Southbourne	19	12	6	2	02131
Fish Lane, S.B., Private way, from 535 East Third Street to southerly.	6	5	2	5	02127	Road. 7 - 75	19	12	6	2	02131
<b>Fisher Avenue,</b> Rox., Public way, from 841 Parker Street to 83 Parker Hill Avenue.						79 - 99 Florian Way, W.R., Public way, from 37	19	12	6	2	02131
1 - 229, 2 - 90 94 - 166 174 - 230	10 10 10	5 6 8	8 6 8	10 10 10	02120 02120 02120	Florian Street to approximately 300 feet southwesterly.	19	12	6	2	02131
						'					

Street	Wd	Prec	Dist	PW	D Zip	Street	Wd	Prec	Dist	PWD	Zip
Florida Street, Dor., Public way, from 336 Ashmont Street to opposite 24 King Street. 1 - 39, 2 - 38 40 - 134, 43 - 129	16 16	4	3 3	7 7	02124 02124	<b>Forest Hills Entrance Drive</b> , W.R., from the junction of Forest Hills Street and Morton Street to the Jewish War Veterans Drive.					
Floyd Street, Dor., Public way, from 986 Blue Hill Avenue to opposite 140 Callender Street.						<b>Note;</b> this is a park road, under the care, control and custody of the Boston Parks and Recreation Department.	13	12	7	2	02130
1 - 51, 2 - 58 55 - 109, 62 - 110	14 14	12 10	4 4	7 7	02124 02124	*Forestvale Road, H.P., Private way, from opposite 9 Lawton Street to 247 Neponset Valley Parkway.	18	20	5	8	02136
Follen Street, B.P., Public way, from 86 St. Botolph Street to approximately 266 feet southeasterly at the M.B.T.A. Railroad. Odd	4	5	7	1	02116	<b>Forsyth Park</b> , Rox., from 114 Fenway to 175 Hemenway Street. <b>Note;</b> this is a park road, under the care,					
Even	4	5 2	2	1	02116	control and custody of the Boston Parks and Recreation Department.	4	7/9	7/8	10	02115
<b>*Folsom Avenue,</b> Rox., Private way, from 777 Parker Street to northwesterly.	10	5	8	10	02120	<b>Forsyth Street,</b> Rox., Public way, from 204 Hemenway Street to approximately 1,000	·		,,,,,	10	02110
Folsom Street, Dor., Public way, from opposite 630 Dudley Street to 17 Robin Hood Street.	13	2	7	3	02125	feet south of 416 Huntington Avenue. Odd Even	4 4	9 8	7 7	10 10	02115 02115
Folsom Street, H.P., Private way, from Jackson Street at Dana Avenue to Pingree Street.	18	18	5	8	02136	Forsyth Way, Rox., from Fenway at the rear of 465 Huntington Avenue to near 409 Huntington Avenue.					
<b>Folsom Street,</b> W.R., Private way, from 7 Florian Street to 8 Neponset Avenue.	19	12	6	2	02131	<b>Note;</b> this is a park road, under the care, control and custody of the Boston Parks and Recreation Department.	4	9	7	10	02115
<b>Foodmart Road,</b> Rox., Public way, from Widett Circle to Widett Circle.	7/8	2/5	2	5	02118	Fort Avenue, Rox., Public way, from opposite 111 Centre Street to 143 Highland Street.	11	1	7	10	02119
Forbes Street, Rox., W.R., Public way, from 362 Centre Street to 107 Chestnut Avenue.						*Fort Avenue Terrace, Rox., Private way, from opposite 17 Fort Avenue to	11	1	/	10	02119
Odd Even	19 10	1 9	6 6	2 2	02130 02130	southwesterly.	11	1	7	10	02119
<b>Ford Street,</b> E.B., Public way, from opposite 15 Breed Street to 972 Saratoga Street.	1	13	1	9	02128	Fossdale Road, Dor., Public way, from 30 Beaumont Street to opposite 40 Elmer Road.	16	8	3	7	02124
*Fordham Court, W.R., Private way, from						<b>Foster Court,</b> B.P., Private way, from opposite 16 Foster Street to southeasterly.	3	2	1	1	02109
218 South Street to northeasterly. Fordham Road, Bri., Public way, from 48	11	10	6	2	02130	<b>Foster Street,</b> B.P., Public way, from 47 Charter Street to 474 Commercial Street.	3	2	1	1	02109
Brighton Avenue to 1161 Commonwealth Avenue.	21	3	9	4	02134	Foster Street, Bri., Public way, from 2025 Commonwealth Avenue to opposite 83					
*Forest Place, Chsn., Private way, from 26 Eden Street to northeasterly.	2	6	1	1	02129	Surrey Street. 1 - 125	22	10	9	4	02135
*Forest Place, Rox., Private way, from 62	0	7	7	10	02110	2 - 44 50 - 134, 133 - 143	22 22	3 9	9 9	4 4	02135 02135
Forest Street, Rox., Public way, from 12 Mt. Pleasant Avenue to opposite 143 Mt.	8	7	7	10	02119	147 - 319 <b>Foster Terrace,</b> Bri., Private way, from 114 Foster Street to southeasterly.	22 22	8 9	9	4	02135 02135
Pleasant Avenue. 1 - 41, 2 - 26 30 - 86, 45 - 85	8 8	3 7	7 7	10 10	02119 02119	Fottler Road, Dor., Public way, from 24 Hazleton Street to 80 Hiawatha Road.			)	-	
Forest Hills Avenue, W.R., Private way, from near 131 Morton Street to the Forest Hills Compton	11/10	7/0	6	2	02130	2 - 14, 3 - 11 25 - 57, 44 - 50 Foundry Street, S.B., Public way, from	14 18	8 3	4 5	7 7	02126 02126
<ul><li>Hills Cemetery.</li><li>Forest Hills Square, W.R., at the junction of Morton Street and Washington Street.</li></ul>	11/19 11	7/8 7/8	6 6	2	02130	Dorchester Avenue opposite Gillette Park to below West Fourth Street between Dorchester Avenue and the Fort Point					
Forest Hills Street, W.R., Public way, from near and opposite 113 Morton Street to						Channel. <b>Fountain Place,</b> B.P., Private way, from 424	6	1	2	5	02127
3320 Washington Street. 1 - 31, 2 - 32	11	5	7	2	02130	Hanover Street to northwesterly.	3	1	1	1	02113
34 - 180, 81 - 245 35 -79 250 - 300, 255 - 399	11 11 11	7 6 8	6 7 9	2 2 2	02130 02130 02130	Fountain Street, Rox., Public way, from 19 Circuit Street to 38 Regent Street.	12	1	7	10	02119
At Franklin Park, east side.	11	8 7	9 7	2	02130	<b>Fourth Avenue,</b> Chsn., Public way, from Ninth Street to 149 Thirteenth Street.	2	2	1	1	02129

Street	Wd	Prec	Dist	PW	D Zip	Street	Wd	Prec	Dist	PWD	Zip
*Fourth Street Place, S.B., Private way, from 531 East Fourth Street to southerly.	7	3	2	5	02127	Franklin Avenue, B.P., Public way, from Cornhill to 17 Court Street.	3	6	1	1	02108
<b>Fowle Street,</b> W.R., Public way, from opposite 85 Rowe Street to approximately 202 feet southeasterly at the M.B.T.A.	10	10	_			<b>Franklin Court,</b> Dor., Private way, from 322 Norfolk Avenue to northeasterly.	7	9	2	7	02125
Railroad. Fowler Street, Dor., Public way, from 21	19	10	5	2	02131	<b>Franklin Garden</b> , Rox., Private way, from 194 Humboldt Avenue to southeasterly.	12	9	7	10	02120
Greenwood Street to 52 McLellan Street. 1 - 25, 2 - 102 31 - 101	14 14	6 2	4 4	3 3	02121 02121	<b>Franklin Hill Avenue,</b> W.R., Public way, from between 86 and 156 American Legion Highway to Harvard Street between Blue Hill Avenue and Wilbert Road.	14	9	4	7	02124
Fox Street, Dor., Public way, from 53 Adams Street to 34 Mt. Ida Road. Odd Even	15 15	3	3 3	3	02122 02122	<ul> <li>*Franklin Place, W.R., Private way, from 3892 Washington Street at 6 Brookway Road to southeasterly.</li> </ul>	19	7	6	2	02124
<b>*Fox Point Road,</b> Dor., Private way, from 233 Savin Hill Avenue to 401 William T. Morrissey Boulevard.	13	10	3	7	02125	<b>Franklin Square,</b> Bri., at the junction of Fern Street and Franklin Street.	22	2	9	4	02131
<b>Francesca Street,</b> W.R., Public way, from 101 Keith Street to 351 Vermont Street.	20	17	6	6	02132	<b>Franklin Street,</b> B.P., Public way, from India Street at the John F. Fitzgerald Expressway Surface Road to opposite 369					
Francis Street, Rox., Public way, from 733 Huntington Avenue to near 334 Riverway. 1 - 135, 106 - 120 2 - 52 54 - 94	4 10 10	10 3 4	8 8 8	10 10 10	02115 02115 02115	Washington Street. <b>Franklin Street</b> , Bri., Public way, from 375 Cambridge Street to 4 Braintree Street and after and interval, from 320 Lincoln Street to 223 North Harvard Street.	3	6	I	1	02110
Francis B. Johnson Square, B.P., at the						1 - 81, 2	22	2	9	4	02134
junction of Stuart Street and Tremont Street.	3	8	2	1	02116	85 - 201, 204 Franklin Street, Chsn., Public way, from	22	1	9	4	02134
<b>Francis G. Hanlon Square,</b> Rox., at the junction of Francis Street, Huntington Avenue and Tremont Street.	4/10	3/10	8	10	02115	132 High Street to 301 Main Street. *Franklin Street, Dor., Private way, from	2	6	1	1	02129
<b>Francis J. Mitchell Bridge,</b> Dor., from near 159 Granite Avenue and crossing over the Neponset River to the Town of Milton. <b>Note;</b> this bridge, is under the care, control and custody of the D.C.R.	16	12	3	7	02124	near 83 Walnut Street to 36 Water Street. <b>Franklin Street,</b> H.P., from 20 Dedham Street to opposite 18 Sunnyside Street. Public way, from opposite 18 Sunnyside Street to 24 Thompson Street.	16	10	3	7	02122
*Francis J. Murray Way, S.B., Private way, from Henry Sterling Square to Dr. Michael Galvin Way and General Lawrence J. Logan Way.	7	7	2	5	02127	<ul> <li>*Private way, from 23 Thompson Street to 20 Dedham Street.</li> <li>Franklin Terrace, H.P., Public way, from 46 Warren Avenue to approximately 332</li> </ul>	18	19	5	8	02136
Francis Parkman Drive, W.R., from the Jamaicaway opposite 200 Pond Street to						feet northeasterly. <b>Frawley Street,</b> Rox., Public way, from 181	18	16	5	8	02136
opposite 329 Perkins Street. <b>Note;</b> this is a park road, under the care, control and custody of the D.C.R.	19	2/3	6	2	02130	<ul> <li>Hillside Street, Rox., Fushe way, Holl 101</li> <li>Hillside Street to 804 Huntington Avenue.</li> <li>*Frazer Street, Dor., Private way, from 5</li> </ul>	10	4	8	10	02115
*Franclaire Drive, W.R., Private way, from 79 Cowing Street to 111 Cowing		_, •				Marsh Street to 200 Milton Street.	16	12	3	7	02124
Street.	20	10	6	6	02132	<b>Frazer Street,</b> H.P., Public way, from 13 Reddy Avenue to 311 Wood Avenue.	18	15	5	8	02136
<ul><li>Franconia Street, Dor., Public way, from 710 Adams Street to 60 Charlemont Street.</li><li>Frankfort Street, E.B., Public way, from</li></ul>	16	9	3	7	02122	Frederick Street, S.B., Public way, from 23 Lark Street to opposite 182 West Ninth Street.	7	5	2	5	02127
451 Bennington Street to approximately 335 feet southwesterly and after an interval, from a point approximately 255 feet northeast of Neptune Road to Neptune Road and after an interval, from near and						<b>Frederick Douglass Square,</b> Rox., at the junction of Cabot Street, Hammond Street and Tremont Street.	9	3	7	10	02120
opposite 156 Porter Street to 200 Maverick Street. <b>Note;</b> the portion of Frankfort Street, from						<b>Frederika Street,</b> Dor., Public way, from 440 Gallivan Boulevard to 280 Minot Street.	16	11	3	7	02124
a point approximately 300 feet southwest of Neptune Road to Prescott Street, is						<b>*Fredonia Street,</b> Dor., Private way, from 79 Westville Street to southeasterly.	15	5	4	3	02124
under the care, control and custody of the M.D.O.T. 1 - 91, 2 - 92 372 - 444, 373 - 455	1 1	2 10	1 1	9 9	02128 02128	<b>Freeland Street,</b> Dor., Public way, from 63 Standard Street to approximately 151 feet northwest of Eskridge Street.	18	1	4	7	02126
under the care, control and custody of the M.D.O.T. 1 - 91, 2 - 92	1 1					<b>Freeland Street,</b> Dor., Public way, from 63 Standard Street to approximately 151 feet		5		-	

Street	Wd	Prec	Dist	PW	D Zip	Street	Wd	Prec	Dist	PWD	Zip
<b>Freeman Avenue,</b> W.R., Public way, from opposite 171 Grove Street to 5135 Washington Street.	20	3	6	6	02132	Frontenac Street, Dor., Public way, from 1158 Blue Hill Avenue to 137 Lucerne Street.	14	13	4	7	02124
<b>Freeman Place,</b> B.P., Private way, from 15 Beacon Street to northwesterly.	3	6	1	1	02108	<b>Frost Avenue,</b> Dor., Public way, from 20 Boutwell Street to opposite 87 Westglow Street.	16	7	3	7	02122
Freeman Street, Dor., Public way, from 28 Charles Street to near 33 Faulkner Street. 1 - 7, 2	15	8	3	3	02122	*Fruean Place, Dor., Private way, from 52 Church Street to 233 Hancock Street.	14	4	3	6	02122
18 - 24 Freeport Street, Dor., Public way, from	16	1	3	3	02122	<b>Fruit Street,</b> B.P., Public way, from 215 Charles Street to 36 North Grove Street.	3	5	8	1	02114
1246 Dorchester Avenue to 730 William T. Morrissey Boulevard and after an interval, from opposite 944 William T. Morrissey						<b>Fulda Street,</b> Rox., Public way, from 6 Ellis Street to opposite 219 Highland Street.	11	2	7	10	02119
Boulevard to 248 Neponset Avenue. Note; the portion of Freeport Street, from 650 William T. Morrissey Boulevard to 730 William T. Morrissey Boulevard, is						<b>Fuller Street,</b> Bri., Public way, from 1114 Commonwealth Avenue to the Boston and Brookline Boundary Line.	21	3	9	4	02146
under the care, control and custody of the M.D.O.T. 1 - 159, 2 - 160 162 - 508, 163 - 519 516 - 626 525 - 603	15 16 16 16	6 2 10 7	3 3 3 3	3 3/7 7 7	02122 02122 02122 02122 02122	<b>Fuller Street,</b> Dor., Public way, from 1953 Dorchester Avenue to 972 Morton Street. 1 - 113 2 - 210 117 - 341 214 - 340	17 17 17 17	11 4 10 12	4 3 4 3	7 7 7 7	02124 02124 02124 02124
<b>Freeport Way</b> , Dor., Public way, from 50 Freeport Street to approximately 440 feet northeasterly.	15	6	3	3	02122	<b>Fullerton Street,</b> B.P., from opposite 148 Brookline Avenue to the M.B.T.A. Railroad. Public way, from opposite 148 Brookline					
Fremont Street, Dor., Public way, from opposite 1525 Blue Hill Avenue to 401 River Street. 1 - 69, 50 - 72 2 - 18	18 18	4 21	4	7 7	02126 02126	Avenue to approximately 450 feet northwesterly. Private way, from the end of the public way to the M.B.T.A. Railroad.	21	1	8	1	02215
24 - 48	18	2	4	, 7	02120	Fulton Place, B.P., Public way, from 149 North Street to approximately 78 feet					
French Street, Dor., Public way, from 216 Delhi Street to 15 Violet Street.	18	2	4	7	02126	southeasterly. <b>Fulton Street,</b> B.P., Public way, from Cross	3	1	1	1	02109
<b>*French Terrace,</b> Rox., Private way, from 10 Gore Street to approximately 129 feet southwesterly.	10	5	8	10	02120	Street between Commercial Street and North Street to near 3 Lewis Street.	3	1	1	1	02109
<b>Fresno Street,</b> W.R., Public way, from Alder Street at the rear of 106 Walworth Street to 111 Durnell Avenue.	20	2	5	6	02131	*Fulton Street, H.P., Private way, from near 10 A Street to northeast of 20 Margin Street.	18	18	5	8	02136
Friend Street, B.P., Public way, from 111 Causeway Street to Market Street, Merrimac Street and New Chardon Street.	3	6	1	1	02114	<b>Furbush Road,</b> W.R., from 370 Corey Street to 819 La Grange Street. Public way, from 370 Corey Street to approximately 75 feet southwest of Banks					
<b>Friendship Road,</b> H.P., Public way, from 50 Belnel Road to 25 Osceola Street.	18	5	5	8	02126	Street and after an interval, from a point approximately 402 feet northeast 819 La					
<b>Frontage Road,</b> B.P., Rox., from 400 Southampton Street to West Fourth Street between Albany Street and Dorchester Avenue.						Grange Street to 819 La Grange Street. *Private way, from a point approximately 75 feet southwest of Banks Street to a point approximately 402 feet northeast of 819 La Grange Street.	20	17	6	6	02132
<b>Note;</b> this road, is under the care, control and custody of the M.D.O.T.	8	1/2	2	5	02118	<b>Furnival Road,</b> W.R., Public way, from opposite 24 Parkside Drive to 321 Pond Street.	19	2	6	2	02130



Street	Wd	Prec	Dist	PWI	) Zip	Street	Wd	Prec	Dist	PWI	) Zip
<b>G Street,</b> S.B., Public way, from 1406 Columbia Road to opposite 402 East Third Street at Dorchester Street. 1 - 41, 2 - 44 43 - 165, 46 - 166	6 7	4	2 2	5 5	02127 02127	Gardner Street, Rox., Public way, from 45 Centre Street to 288 Roxbury Street. Odd Even	9 11	5 1	7 7	10 10	02119 02119
<b>Gage Street,</b> B.P., Public way, from opposite 70 Northampton Street to Trask Street at the rear of 699 Massachusetts Avenue.	8	2	2	1	02118	<ul> <li>Gardner Street, W.R., from 115 Spring Street to Millennium Park.</li> <li>Public way, from 115 Spring Street to the M.B.T.A. Railroad.</li> <li>*Private way, from the M.B.T.A. Railroad to</li> </ul>					
Gainsborough Street, B.P., Rox., Public way, from 120 Hemenway Street to approximately 215 feet southeast of St. Botolph Street at the M.B.T.A. Railroad.	4	8	7	10	02115	Millennium Park. 1 - 289, 2 - 302 305 - 353, 318 - 350	20 20	5 17	6 6	6 6	02132 02132
Gallivan Boulevard, Dor., Public way, from opposite 981 Morton Street to 415 Neponset Avenue near Neponset Circle. Note; this boulevard, is under the care,						<ul> <li>*Gardner Terrace, Bri., Private way, from 89 Gardner Street to approximately 201 feet southwesterly.</li> <li>Garfield Avenue, H.P., Public way, from</li> </ul>	21	3	9	4	02134
control and custody of the D.C.R. 1 - 121, 2 - 80 84 - 306, 123 - 281 299 - 497, 310 - 500 503 - 815	17 17 16 16	12 4 11 12	3 3 3 3	7 7 7 7	02124 02124 02124 02124	Cranmore Road at 127 Needham Road to 830 Truman Parkway. 2 - 38, 15 - 41 51 - 227, 52 - 270	18 18	18 17	5 5	8 8	02136 02136
512 - 710 712 - 720 726 - 816 <b>Gallups Island</b> , Boston Harbor.	16 16 16 1	9 9 10	3 3 3	7 7 7	02124 02122 02122	Garner Road, Dor., from 472 Ashmont Street to 35 Auriga Street. Public way, from 472 Ashmont Street to approximately 432 feet northwest of 24 Westglow Street.					
Galty Avenue, Dor., Public way, from 60 Mercier Avenue to approximately 63 feet				_		*Private way, from the end of the public way to 35 Auriga Street.	16	7	3	7	02122
southeast of 26 Barna Road. <b>Gannett Street,</b> Rox., Public way, from 22 Gaston Street to opposite 18 Holborn Street.	17 12	4	3	7 10	02124 02121	Garnet Road, W.R., Public way, from 28 Farmington Road to 545 Weld Street. Garrison Street, B.P., Public way, from 118	20	20	6	6	02132
<b>Garden Court Street,</b> B.P., Public way, from 7 Fleet Street to 3 North Square.		Ū	,			Huntington Avenue to approximately 102 feet southeast of 56 St. Botolph Street.	4	2	2	1	02116
Odd Even	3 3	3 1	1 1	1 1	02113 02113	Garth Road, W.R., Public way, from 135 Corey Street to opposite 113 Willow Street.	20	18	6	6	02132
Garden Street, B.P., Public way, from 240 Cambridge Street to 63 Myrtle Street.	5	4	8	1	02114	Gartland Street, W.R., Public way, from Dungarven Road to 3464 Washington Street.	11	7	6	2	02130
*Garden Street Arch, B.P., Private way, from 19 Garden Street to westerly.	5	4	8	1	02114	*Gary Street, Rox., Private way, from 746 Shawmut Avenue to 2167 Washington Street.	9	4	7	8	02119
Gardena Street, Bri., from 248 Market Street to southeast of 61 Dustin Street. Public way, from 248 Market Street to 60						<b>Gaston Square,</b> Rox., at the junction of Boylston Street and Charlesgate West.	5	2	8	1/10	02215
Dustin Street. *Private way, from 61 Dustin Street to southeasterly.						Gaston Street, Rox., Public way, from 327 Blue Hill Avenue to 524 Warren Street.	12 12	2	7	3	02121
1 - 99, 2 - 100 Southeast of Dustin Street.	22 21	6 6	9 9	4 4	02135 02135	2 - 48, 31 - 47 Gates Street, S.B., Public way, from 156		6	7	3	02121
Gardenside Street, W.R., Public way, from 152 Brown Avenue to opposite 80 Sherwood Street.	19	10	5	6	02131	Dorchester Street to 314 East Eighth Street. Galvin Way, S.B. Note: see Dr. Michael Galvin Way.	7	4	2	5	02127
Gardner Place, S.B., Private way, from 170 West Broadway to northeasterly.	6	1	2	5	02127	<b>Gay Street,</b> Rox., Public way, from opposite 55 Malcolm X Boulevard to between 149 and	0	~	7	10	02110
*Gardner Place, W.R., Private way, from 131 Gardner Street to northeasterly.	20	5	6	6	02132	205 Roxbury Street. <b>Gay Head Street,</b> Rox., Public way, from 333 Centre Street to opposite 83 Minden Street.	9 10	5	7 6	10 2	02119 02130
<b>Gardner Street</b> , B.P., Bri., Public way, from 278 Babcock Street to 84 Harvard Avenue. 1 - 53, 2 - 98 64 - 174, 104 - 180	21 21	4 3	9 9	4 4	02134 02134	<b>Gayland Street,</b> Rox., Public way, from opposite 14 Judson Street to 90 West Cottage					
Gardner Street, Chsn., Public way, from Maffa Way to Main Street opposite Beacham		-	-			Street. Gaylord Street, Dor., Public way, from opposite 21 Chamberlain Street to 369	13	1	7	3	02125
Street.	2	7	1	1	02129	Washington Street. *Gem Avenue, Bri., Private way, from 109	17	1	4	3	02124
						Academy Hill Road to northwesterly.	22	9	9	4	02135

Street	Wd	Prec	Dist	PW	D Zip	Street	Wd	Prec	Dist	PW	D Zip
Gene Street, Dor., Public way, from 48 Belden Street to opposite 29 Humphreys Street.	7	10	7	3	02125	Georgetowne Drive, H.P., W.R., from opposite 50 Dedham Parkway to 23 Willers					
General Casimir Pulaski Skyway, Dor., Rox., S.B., from its connection with the John F. Fitzgerald Expressway in the vicinity of Massachusetts Avenue and Southampton Street to its connection with the Sargent						Street. Public way, from 23 Willers Street to approximately 95 feet southeasterly. *Private way, from the end of the public way to opposite 50 Dedham Parkway.	18	23	5	6	02136
<ul><li>William G. Walsh Memorial Expressway at Neponset Circle.</li><li>Note; this skyway, is under the care, control and custody of the M.D.O.T.</li></ul>						Georgetowne Place, H.P., W.R., Private way, from near 681 Georgetowne Drive to southwesterly.	18	23	5	6	02136
<b>General Casimir Pulaski Square,</b> S.B., at the junction of Al Zwiercan Way and Boston Street.	7	8	2	5	02127	Georgia Street, Rox., Public way, from 455 Blue Hill Avenue to 62 Elm Hill Avenue. 1 - 95, 70 - 96 2 - 68	12 12	2 7	7 7	10 3	02121 02121
<b>General Heath Square,</b> Rox., at the junction of Heath Street, New Heath Street, Parker Street and Wensley Street.	10	7	6	10	02130	Geraghty Terrace, H.P., Public way, from 208 Wood Avenue to approximately 199 feet northeasterly.	18	6	5	8	02136
<b>General Jozef Pilsudski Way</b> , S.B., Public way, from James O'Neill Street to Reverend Richard A. Burke Street.	7	6	2	5	02127	Gerald Road, Bri., Public way, from 2039 Commonwealth Avenue to opposite 56 Greycliff Road.	22	8	9	4	02135
General Lawrence J. Logan Way, S.B., Public way, from opposite 32 General William H. Devine Way to near 391 Old Colony Avenue.	7	7	2	5	02127	Gerard Street, Rox., Public way, from 34 Howard Street to 875 Massachusetts Avenue. 1 - 157	8	3	7	10	02119
General William H. Devine Way, S.B.,	/	,	2	5	02127	2 - 130 140 - 158	8 8	6 5	7 7	10 10	02119 02119
Public way, from 622 Dorchester Avenue to 345 Old Colony Avenue. Odd	7	6	2	5	02127	<b>Germania Street,</b> W.R., Public way, from 207 Boylston Street to 22 Brookside Avenue.	11	6	6	2	02130
Even Geneva Avenue, Dor., Rox., Public way, from 476 Blue Hill Avenue to 213 Park Street.	7	7	2	5	02127	<b>Gerrish Street,</b> Bri., Public way, from opposite 62 Brooks Street to approximately 820 feet northwesterly.	22	11	9	4	02135
1 - 111 2 - 232 135 - 295	14 14 14	3 1 4	4 4 4	3 3 3	02121 02121 02121	Gertrude Road, W.R., Public way, from 275 Park Street to opposite 117 Wren Street.	20	14	6	6	02132
236 - 294 300 - 394, 305 - 429 414 - 490 433 - 489 491 - 531, 492 - 536	14 15 15 15 17 16	2 5 8 2 1	4 4 3 4 3	3 3 3 3 7/3	02121 02121 02122 02122 02122 02122	Gibson Street, Dor., from 1568 Dorchester Avenue to Sturtevant Street between Christopher Street and Parkman Street. Public way, from 1568 Dorchester Avenue to 329 Adams Street. *Private way, from 326 Adams Street to					
*Geneva Street, E.B., Private way, from 254 Maverick Street to northeast of 168 Gove Street.	1	2	1	9	02128	Sturtevant Street between Christopher Street and Parkman Street. 1 - 79, 2 - 78	16	1	3	7	02122
George Street, H.P., Public way, from 21 Joyce Road to 829 River Street.	18	6	5	8	02126	83 - 101, 84 - 100 *Gifford Place, S.B., Private way, from 16	16	2	3	7	02122
<b>George Street,</b> Rox., Public way, from 152 Hampden Street to 50 Shirley Street.		0	U	Ū		Ward Street to northeasterly. Gilday Street, B.P.	7	6	2	5	02127
1 - 75, 2 - 80 77 - 141, 82 - 122 124 - 146	8 8 8	3 5 6	7 7 7	10 10 10	02119 02119 02119	<ul> <li>Note; see Father Francis J. Gilday Street.</li> <li>*Gillespie's Lane, Dor., Private way, from 500 River Street to the M.B.T.A. Railroad.</li> </ul>	18	1	4	8	02126
George R. Visconti Road, E.B., Public way, from near 184 Bremen Street to near 177 London Street.						Gillette Park, S.B., Private way, from Dorchester Avenue between the Fort Point	10	I	4	0	02120
<b>Note;</b> this road, runs parallel with the northerly side of the State Highway. <b>Note;</b> the portion of George R. Visconti						Channel and West Second Street opposite Foundry Street to southeasterly. <b>Gilman Street,</b> W.R., Public way, from 914	6	1	2	5	02127
Road, from London Street to Paris Street, is under the care, control and custody of the	1			0	02120	Canterbury Street to 73 Mt. Calvary Road.	18	7	5	2	02131
M.D.O.T. George A. Wilson Square, Bri., at the	1	4	I	9	02128	<b>Gilmer Street,</b> Dor., Public way, from 96 Wellington Hill Street to 62 Westmore Road.	14	8	4	7	02126
junction of Academy Hill Road and Chestnut Hill Avenue. <b>Note;</b> also know as Brighton Square.	22	3/9	9	4	02135	Gilmore Bridge, Chsn., Cambridge. Note; see John F. Gilmore Bridge.					
Georges Island, Boston Harbor.	1	212	,			<b>Gilmore Terrace,</b> W.R., Public way, from 221 Park Street to approximately 200 feet southwesterly.	20	11	6	6	02132


Street	Wd	Prec	Dist	PW	D Zip	Street	Wd	Prec	Dist	PWI	D Zip
<b>Ginita Street,</b> Dor., Public way, from 373 Centre Street to approximately 171 feet southeasterly.	16	5	3	7	02122	Glenellen Road, W.R., Public way, from 8 Glenhaven Road to 185 Stimson Street. 1 - 55, 4 - 78 80 - 220, 85 - 215	20 20	16 15	6 6	6 6	02132 02132
<b>Glade Avenue,</b> W.R., Public way, from 79 Glen Road to approximately 358 feet southwesterly.	11	7	6	2	02130	<b>Glenham Street,</b> W.R., Public way, from opposite 741 La Grange Street to 914 Veterans of Foreign Wars Parkway at 543					
<b>Gladeside Avenue,</b> Dor., Public way, from 349 River Street to approximately 85 feet northeast of Donwood Terrace.						Baker Street. Glenhaven Road, W.R., Public way, from		17	6	6	02132
1 - 111, 2 - 18 24 - 112	18 18	4 1	4 4	7 7	02126 02126	2335 Centre Street to 18 Joyce Kilmer Road. Glenhill Road, Dor., Public way, from 35	20	16	6	6	02132
<b>Gladeside Terrace,</b> Dor., Public way, from near 68 Gladeside Avenue to approximately 152 feet westerly.	18	1	4	7	02126	Tiverton Road to approximately 375 feet southwest of 25 Doone Avenue. <b>Glenley Terrace,</b> Bri., Public way, from 60	18	1	4	7	02126
<b>Gladstone Street,</b> E.B., from 10 Walley Street to near and opposite 440 William F.						Brayton Road to approximately 525 feet westerly.	22	4	9	4	02135
McClellan Highway. Public way, from 10 Walley Street to approximately 508 feet northwest of Breed Street.						Glenmont Road, Bri., Public way, from 143 Foster Street to 181 Lake Street. 1 - 23 2 - 70, 27 - 69	22 22	9 8	9 9	4 4	02135 02135
*Private way, from the end of the public way to near and opposite 440 William F. McClellan Highway.	1	13	1	9	02128	*Glenmore Street, Dor., Private way, from 18 Groveland Street to 5 Standard Street.	18	o 1	9	4 7	02133
<b>Gleason Street,</b> Dor., Public way, from opposite 15 Bradshaw Street to opposite 152		_				Glenrose Road, Dor., Public way, from 519 Adams Street to 55 St. Marks Road.	16	4	3	7	02124
Harvard Street. Glen Lane, W.R., from near and opposite 640 Blue Hill Avenue to 91 Glen Road.	14	2	4	3	02121	<b>Glenside Avenue,</b> W.R., Public way, from 65 Glen Road to approximately 355 feet southwesterly.	11	7	6	2	02130
<b>Note;</b> this lane, is within Franklin Park, it is under the care, control and custody of the Boston Parks and Recreation Department.	12	7	7	2	02130	<b>Glenvale Terrace,</b> W.R., Public way, from opposite 9 Chestnut Square to 239 Lamartine Street.	19	4	6	2	02130
<b>Glen Road,</b> W.R., Public way, from Glen Lane within Franklin Park to 3346 Washington Street.	11	7	6	2	02130	<b>Glenville Avenue</b> , Bri., Public way, from 114 Allston Street to 179 Harvard Avenue. 1 - 33, 2 - 36 37 - 137, 38 - 132	21 21	5 7	9 9	4	02134 02134
<b>Glen Street,</b> Dor., Public way, from 34 Glendale Street to 19 Trull Street.	15	1	3	3	02125	*Glenville Terrace, Bri., Private way, from 176 Harvard Avenue to approximately 219	21	/	,	т	02154
<b>Glenarm Street,</b> Dor., Public way, from 408 Seaver Street to 139 Washington Street. 1 - 35, 26 - 34	14	6	4	3	02121	feet northeasterly. Glenway Street, Dor., Public way, from	21	5	9	4	02134
2 - 22 Glenburne Street, Rox., Public way, from 10	14	4	4	3	02121	between 640 and 682 Blue Hill Avenue to opposite 140 Harvard Street. 1 - 127, 48 - 70	14	6	4	3	02121
Holborn Street to approximately 230 feet northeasterly.	12	6	7	10	02121	2 - 44 74 - 194, 131 - 195	14 14	3 2	4 4	3 3	02121 02121
<b>Glenburnie Road,</b> W.R., Public way, from opposite 7 Burnside Avenue to 35 Cerdan Avenue.	20	6	6	6	02131	Glenwood Avenue, H.P., Public way, from 111 Washington Street to 858 Truman Parkway and after an interval, from Glenwood Avenue					
<b>Glencliff Road,</b> W.R., Public way, from 37 Dale Street to 496 Poplar Street.	18	22	5	8	02131	Footway at the Neponset River Reservation to approximately 150 feet northwest of Winter Street at the M.B.T.A. Railroad.	10	10	5	0	02126
<b>Glencoe Street,</b> Bri., Public way, from 182 North Beacon Street to approximately 175 feet southwest of 31 Elmira Street.						1 - 115, 2 - 120 127 - 155, 132 - 148 <b>Glenwood Avenue Footway,</b> H.P., Public way,	18 18	18 17	5 5	8 8	02136 02136
1 - 75, 2 - 76 79 - 91, 80 - 92	22 22	6 3	9 9	4 4	02135 02135	from 54 Glenwood Avenue at the Neponset River Reservation to opposite 858 Truman Parkway.	18	18	5	8	02136
<b>Glendale Street</b> , Dor., Public way, from 78 Bird Street to 61 Hancock Street.	15	1	3	3	02125	Glide Street, Dor., Public way, from 99 Minot Street to 51 Oakton Avenue.	16	9	3	7	02130
<b>Glendon Street,</b> E.B., Public way, from near 255 Condor Street to 280 East Eagle Street.	1	9	1	9	02128	*Glines Avenue, W.R., Private way, from 64 School Street to southwesterly.	10	5	5 7	2	02122
<b>Glendower Road,</b> W.R., Public way, from 314 Kittredge Street to 485 Poplar Street.	18	10	5	6	02131	Gloria Road, W.R., Public way, from 1652 Centre Street to approximately 372 feet					
						southeasterly.	20	7	6	2	02132

Street	Wd	Prec	Dist	PWI	D Zip	Street	Wd	Prec	Dist	PW	D Zip
Gloucester Street, B.P., from Back Street to 885 Boylston Street.						<b>Goodwin Place,</b> B.P., Private way, from 73 Revere Street to northerly.	5	4	8	1	02114
Public way, from 401 Beacon Street to 885 Boylston Street. *Private way, from Back Street to 401 Beacon Street.	ŗ	0	0		00115	<b>Gordon Avenue,</b> H.P., from near 1319 River Street to northwesterly. Public way, from near 1319 River Street to approximately 140 feet northwest of Horton					
1 - 51 2 - 52	5 5	8 9	8 8	1 1	02115 02115	Street. *Private way, from the end of the public way to northwesterly.	18	12	5	8	02136
<b>Glover Court,</b> S.B., Public way, from 35 Woodward Street to approximately 189 feet southwesterly.	7	6	2	5	02127	*Gordon Place, Dor., Private way, from near 32 Leonard Street to northwesterly.	15	6	3	3	02130
*Glover Place, Dor., Private way, from 64 Church Street to northeasterly.	15	4	3	3	02122	Gordon Street, Bri., Public way, from 1427 Commonwealth Avenue to 58 North Beacon					
*Goddard Street, Bri., Private way, from 24 Seattle Street to approximately 127 feet southwesterly.	22	1	9	4	02134	Street. 1 - 47, 2 - 44 48 - 98 51 - 107	21 21 21	6 7 9	9 9 9	4 4 4	02134 02134 02135
<b>Goethe Street,</b> W.R., Public way, from 10 Schiller Road to Boston and Dedham Boundary Line.	20	15	6	6	02132	<b>Gordon Street,</b> W.R., Public way, from near and opposite 500 Amory Street to Elm Street at 2 Everett Street.	19	6	6	2	02130
<b>Goff Street,</b> H.P., from 5 Asheville Road to 141 Sherrin Street. Public way, from 141 Sherrin Street to 50						Gore Street, Rox., Public way, from 716 Parker Street to 30 Terrace Street.	10	5	8	10	02120
Lodgehill Road. *Private way, from 50 Lodgehill Road to 5 Asheville Road.	18	22	5	8	02136	<b>Gorham Street,</b> Bri., Public way, from opposite 42 Brainerd Road to 1284 Commonwealth Avenue.	21	5	9	4	02134
<b>Gold Street,</b> S.B., Public way, from opposite 10 A Street to 137 Dorchester Street.						<b>Gould Street,</b> Bri., Private way, from 90 Antwerp Street to 99 Litchfield Street.	22	5	9	4	02135
<ul> <li>Note; the portion of Gold Street, between A Street and B Street, over the South Boston Haul Road, has been discontinued as a public way.</li> <li>Note; the portion of Gold Street, from B Street to D Street, has been discontinued as a</li> </ul>						<b>Gould Street,</b> W.R., from 59 Belle Avenue to 276 Spring Street. Public way, from 276 Spring Street to approximately 152 feet southeast of Laurie Avenue.					
public way. 1 - 53, 2 - 50	6	1	2	5	02127	*Private way, from the end of the public way to 59 Belle Avenue.	20	16	6	6	02132
151 - 239, 152 - 238 241 - 287, 244 - 286	6 7	3 4	2 2	5 5	02127 02127	<b>Gouldville Terrace,</b> Dor., Public way, from opposite 92 Brook Avenue to approximately 235 feet southwesterly.	13	1	1	3	02125
<ul><li>*Goldsmith Place, W.R., Private way, from 526 Centre Street to southeasterly.</li><li>Goldsmith Street, W.R., Public way, from 828</li></ul>	19	4	6	2	02130	<b>Gove Street,</b> E.B., Public way, from 89 Meridian Street to Reverend Anthony Ciao Footway and from Reverend Anthony Ciao	10			2	02120
Centre Street to between 47 and 60 St. Joseph Street. 1 - 13, 2 - 46	19	9	6	2	02130	Footway to approximately 80 feet southeast of Geneva Street. 1 - 47, 2 - 66	1	4	1	9	02128
45 - 51, 48 - 50 Goodale Road, Dor., Public way, from	11	9	6	2	02130	51 - 63 67 - 199, 68 - 200	1 1	3 2	1 1 1	9 9	02128 02128 02128
between 1215 and 1243 Blue Hill Avenue to 131 Wellington Hill Street. Goodenough Street, Bri., Public way, from	14	14	4	7	02126	<b>Governor Dudley Square,</b> Rox., at the junction of Dudley Street, Guild Row and Washington Street.	9/12	1/5	7	10	02119
290 North Beacon Street to approximately 297 feet southeast of 5 Barker Street. 1 - 43	22	11	9	4	02135	Governor Eustis Square, Rox., at the junction of Eustis Street and Harrison Avenue.	8	4	7	10	02119
2 - 108, 53 - 105	22	12	9	4	02135	Governor Shirley Square, Rox., at the junction of Dudley Street, Dunmore Street	_				
<b>Goodrich Road,</b> W.R., from 579 Centre Street to approximately 492 feet northwesterly.	19	5	6	2	02130	and Hampden Street. *Grace Court, S.B., Private way, from 788	8	7	7	10	02119
<b>Goodridge Alley,</b> B.P., Private way, from 39 Charter Street to northeasterly.	3	2	1	1	02113	East Third Street to northerly. Grace Street, Dor., Public way, from 18	6	7	2	5	02127
<b>Goodridge Court,</b> B.P., Private way, from Goodridge Alley to northwesterly.	3	2	1	1	02113	Roslin Street to 15 Walton Street. Grafton Street, Dor., Public way, from 22	17	9	4	7	02124
<b>Goodway Road,</b> W.R., Public way, from 87 Bourne Street to 99 Florian Street.	19	12	6	2	02130	Buttonwood Street to 908 Dorchester Avenue. *Graham Court, Dor., Private way, from	13	7	3	3	02125
*Goodwin Court, S.B., Private way, from 36 Ward Street at Preble Street to northeasterly.	7	6	2	5	02127	Enterprise Street at the rear of 68 Willow Court to northwesterly.	7	8	2	3	02125

Street	Wd	Prec	Dist	PWI	D Zip	Street	Wd	Prec	Dist	PW	D Zip
<b>Graham Terrace,</b> W.R., Public way, from 20 Maple Street to approximately 198 feet southwesterly.	20	18	6	6	02132	<b>Grayson Street,</b> Dor., Public way, from between 607 and 625 Gallivan Boulevard to 176 Milton Street.	16	12	3	7	02124
<b>Grampian Way</b> , Dor., Public way, from 144 Savin Hill Avenue to 184 Savin Hill Avenue.	13	10	3	3	02125	<b>Greaton Road,</b> W.R., Public way, from 1721 Centre Street to 528 Weld Street. 1 - 61, 2 - 60	20	7	6	6	02132
<b>Granada Avenue,</b> W.R., Public way, from opposite 39 Ethel Street to 181 Metropolitan Avenue.	18	10	5	6	02131	62 - 152, 63 - 149 Green Street, Chsn., Public way, from 190	20	19	6	6	02132
<b>Granada Park</b> , W.R., Public way, from 46 School Street to approximately 438 feet southwesterly.	11	5	7	2	02119	Bunker Hill Street to 169 Main Street. 1 - 17 2 - 56 21 - 57	2 2 2	1 3 5	1 1 1	1 1 1	02129 02129 02129
Granby Street, B.P., Public way, from Back Street to 675 Commonwealth Avenue. Odd Even	5 21	10 2	8 8	1	02215 02215	61 - 91, 64 - 98 <b>Green Street</b> , W.R., Public way, from 640 Centre Street to 3345 Washington Street. 1 - 141, 2 - 140	2 19	4	1	1	02129 02130
<b>Grandview Street,</b> W.R., Public way, from 465 Beech Street to approximately 450 feet	21	2	0	1	02215	1 - 141, 2 - 140 147 - 217 154 - 210	19 11 11	6 7 6	6 6 6	2 2 2	02130 02130 02130
southwesterly. Granfield Avenue, W.R., Public way, from opposite 4085 Washington Street to	18	11	5	6	02131	<b>Greenbaum Street,</b> S.B., Public way, from Dorchester Avenue opposite 1 West Broadway to opposite 71 Foundry Street.	6	1	2	5	02127
approximately 894 feet southeasterly. Granger Street, Dor., Public way, from 35	19	13	5	2	02131	<b>Greenbrier Street,</b> Dor., Public way, from near 23 Bowdoin Street to opposite 388 Park Street.					
Clayton Street to opposite 31 Duncan Street. Odd Even	15 15	8 6	3 3	3 3	02122 02122	1 - 29, 2 - 28 33 - 67 34 - 90	15 17 17	5 1 2	4 4 4	3 3 3	02124 02124 02124
<ul><li>Granite Avenue, Dor., Public way, from 497</li><li>Gallivan Boulevard to the Boston and Milton</li><li>Boundary Line.</li><li>Note; the portion of Granite Avenue, from a</li></ul>						75 - 117, 92 - 114 Greenbrook Road, H.P., Public way, from 22 Austin Street to 8 Chestnut Street.	17 18	3 12	4 5	3 2	02124 02136
point approximately 73 feet northwest of the Neponset River to the Boston and Milton Boundary Line, is under the care, control and custody of the M.D.O.T.	1.6	10	2	-	00104	<b>Greendale Road,</b> Dor., Public way, from 22 Courtland Road to opposite 159 Wellington Hill Street and at the rear of 663 Morton Street.	14	14	4	7	02126
1 - 165, 2 - 172 At the Neponset River.	16 17	12 13	3 3	7 7	02124 02124	<b>Greenfield Road,</b> Dor., Public way, from 627 Cummins Highway at Weybosset Street to					
<b>*Grant Place,</b> Dor., Private way, from 1069 Washington Street to northwesterly.	17	4	3	7	02124	Greenfield Road Footway at and under the M.B.T.A. Railroad. 57 - 145	18	21	5	8	02126
<b>*Grant Place,</b> H.P., Private way, from 1231 Hyde Park Avenue to Providence Street.	18	13	5	8	02136	62 - 86 92 - 210, 149 - 207	18 18 18	5 6	5 5 5	8 8	02120 02126 02126
*Grant Road, Dor., Private way, from 49 Rosseter Street to southwesterly.	14	4	4	3	02121	Greenfield Road Footway, Dor., Public way, from opposite 57 Greenfield Road to 129					
Grant Street, Dor., Public way, from 31 Crescent Avenue to 20 Harbor View Street.	13	7	3	3	02125	Hollingsworth Street. <b>Note;</b> this street, runs parallel, with the private portion of Rector Road, as it exits,					
*Grant's Court, Chsn., Private way, from 19 North Mead Street to southeasterly.	2	5	1	1	02129	from under the tracks of the M.B.T.A. Railroad to Hollingsworth Street.	18	4	4	8	02126
<b>Grantley Street</b> , H.P., Public way, from 1434 Hyde Park Avenue to the Neponset River Reservation.	18	18	5	2	02136	<b>Greenhalge Street,</b> Dor., Public way, from 764 Columbia Road to 47 Roseclair Street.	7	9	2	3	02125
<b>Granville Street,</b> Dor., Public way, from opposite 472 Gallivan Boulevard to 80 Milton Street.		11	3	7	02124	Greenheys Street, Dor., Public way, from 233 Magnolia Street to opposite 21 Mascoma Street.	14	1	4	3	02121
Grassmere Road, H.P., Public way, from 73 Deforest Street to 60 Hallron Street.	18	22	5	8	02124	<b>Green Hill Street,</b> Dor., from 40 Mill Street to easterly. Public way, from 40 Mill Street to 14 Blanche					
<b>Gravel Lane,</b> Chsn., Private way, from 25 Harvard Square to 18 Main Street.	2	1	1	1	02129	Street. *Private way, from 14 Blanche Street to easterly.	16	2	3	7	02122
<b>Gray Street,</b> B.P., Public way, from 40 Berkeley Street to 35 Clarendon Street.	5	1	2	1	02116	<b>Greenley Place,</b> W.R., Public way, from 190 Green Street to approximately 346 feet				_	0.000
<b>Grayfield Avenue,</b> W.R., Public way, from 206 Corey Street to opposite 182 Mt. Vernon Street.	20	12	6	6	02132	northeasterly. *Greenmount Place, Dor., Private way, from 16 Greenmount Street to southwesterly.	11 15	6 4	6 3	2 3	02130 02125

Street	Wd	Prec	Dist	PWI	D Zip	Street	Wd	Prec	Dist	PW	D Zip
<b>Greenmount Street,</b> Dor., Public way, from 1187 Dorchester Avenue to 152 Pleasant			_	_		Grew Hill Road, W.R., Public way, from 45 Alpheus Road to opposite 4 Jeffers Street.	18	22	5	8	02131
Street. Greenock Street, Dor., Public way, from 1009	15	4	3	3	02125	Greycliff Road, Bri., Public way, from 2051 Commonwealth Avenue to 289 Foster Street.	22	8	9	1	02135
Blue Hill Avenue to 390 Harvard Street. Greenough Avenue, W.R., Public way, from	14	11	4	7	02124	<b>Greylock Road,</b> Bri., Public way, from 80 Allston Street to 43 Glenville Avenue.	21	7	9	1	02134
opposite 763 Centre Street to 73 Elm Street. Odd Even	19 19	9 6	6 6	2 2	02130 02130	Greymere Road, Bri., Public way, from 506 Washington Street to approximately 328 feet southwesterly.	21	10	9	1	02134
<b>Greenough Lane,</b> B.P., Public way, from 23 Charter Street to 438 Commercial Street.						Gridley Street, B.P., Public way, from 117			7	1	
Odd Even	3 3	1 2	1 1	1 1	02113 02113	High Street to 169 Purchase Street. Grieco Terrace, E.B.	3	6	1	1	02110
*Greenough Park, W.R., Private way, from 18 Greenough Avenue to northeasterly.	19	6	6	2	02130	Note; see Anthony J. Grieco Terrace.					
Greenview Avenue, W.R., Public way, from 638 Centre Street to 10 Warren Square				_		*Griffin Court, Dor., Private way, from 38 Clayton Street to approximately 80 feet southeasterly.	15	6	3	3	02122
abutting 32 Greenview Avenue. <b>Greenville Park</b> , Rox., Private way, from 7	19	6	6	2	02130	*Griggs Place, Bri., Private way, from 47 Allston Street to the Stanley A. Ringer Playground.					
Greenville Street, Rox., Public way, from opposite 210 Dudley Street to 40 Winthrop	12	1	7	10	02119	Odd Even	21 21	6 7	9 9	4 4	02134 02134
Street. Odd Even	12 8	1 4	7 7	10 10	02119 02119	<b>Griggs Street,</b> Bri., Public way, from 59 Brainerd Road to 1302 Commonwealth Avenue.	21	5	9	4	02134
<b>Greenwich Court,</b> Rox., Public way, from 21 Greenwich Street to approximately 100 feet southwesterly.	9	3	7	10	02120	Grimes Street, S.B., Public way, from 184 West Eighth Street to 179 West Seventh Street.	6	2	2	5	02127
<b>Greenwich Park</b> , B.P., Public way, from 511 Columbus Avenue to approximately 449 feet northwesterly at the M.B.T.A. Railroad	4	4	7	1	02118	<b>Groom Street,</b> Dor., Public way, from opposite 19 Hillsboro Street to 21 Humphreys Street.	7	10	7	3	02125
Greenwich Street, Dor., Public way, from 1396 Dorchester Avenue to 139 Freeport						Grotto Glen Road, Rox., from 49 Day Street to northwesterly.					
Street.	15	6	3	3	02122	Public way, from 49 Day Street to approximately 261 feet northwesterly.					
<b>Greenwich Street,</b> Rox., Public way, from 32 Warwick Street to opposite 12 Westminster Street.	9	3	7	10	02120	*Private way, from the end of the public way to northwesterly.	10	8	8	10	02130
<b>Greenwood Avenue,</b> H.P., from opposite 630 Metropolitan Avenue at Greenwood Square to						*Grouse Street, W.R., Private way, from 51 Heron Street to 4895 Washington Street.	20	10	6	6	02132
109 Providence Street. Public way, from opposite 630 Metropolitan Avenue at Greenwood Square to 994 Hyde						Grove Place, B.P., Private way, from 17 Grove Street to westerly.	5	4	8	1	02114
Park Avenue and 2 Thatcher Street. *Private way, from 989 Hyde Park Avenue to 109 Providence Street.	18	14	5	8	02136	Grove Road, W.R., Private way, from 203 Grove Street to 30 Overlook Road.	20	5	6	6	02132
<b>Greenwood Circle,</b> H.P., Public way, from 34 Greenwood Avenue to approximately 270 feet						<b>Grove Square,</b> B.P., Public way, from 108 Myrtle Street to approximately 58 feet southerly.	5	4	8	1	02114
southwesterly and northwesterly. *Greenwood Park, Dor., Private way, from	18	14	5	8	02136	Grove Street, B.P., Public way, from 310 Cambridge Street to 109 Myrtle Street.	5	4	8	1	02114
opposite 120 Park Street to northwesterly. Greenwood Square, H.P., at the junction of	16	1	3	7	02122	Grove Street, W.R., Public way, from between and opposite 2383 and 2403 Centre Street to					
Central Avenue, Greenwood Avenue, Metropolitan Avenue and Westminster Street.	18	14	5	8	02136	the Boston and Dedham Boundary Line. 1 - 381 2 - 56	20 20	15 5	6 6	6 6	02132 02132
<b>Greenwood Street,</b> Dor., Public way, from opposite 15 Erie Street to 139 Harvard Street. 1 - 23	14	6	4	3	02121	62 - 382 *Grove Terrace, W.R., Private way, from 63	20	3	6	6	02132
2 - 150, 25 - 149	14 14	6 2	4 4	3	02121	Grove Street to southwesterly.	20	15	6	6	02132
Gretter Road, W.R., Public way, from 34 Morey Road to 237 Weld Street.	20	6	6	6	02131	<b>Groveland Street,</b> Dor., Public way, from opposite 233 Manchester Street to 139 River Street.					
*Grew Avenue, H.P., W.R., Private way, from 1084 Canterbury Street to southwest of 51 Mansur Street.	18	9	5	8	02131	Odd Even	17 18	14 1	3 4	7 7	02126 02126

Street	Wd	Prec	Dist	PW	D Zip	Street	Wd	Prec	Dist	PW	D Zip
<b>Grovenor Road,</b> W.R., Public way, from 615 Centre Street to 14 Pond Street.	19	5	6	2	02130	Gurney Street, Rox., Public way, from 660 Parker Street to Station Street opposite 133					
<b>Grover Avenue,</b> W.R., Private way, from 71 Wyvern Street to southwesterly.	19	12	6	2	02131	Halleck Street and also to near 1427 Tremont Street. <b>Note;</b> this street, goes in two different					
Guernsey Street, W.R., Public way, from opposite 1569 Centre Street to 24 Colbert						directions, one to Station Street and one to Tremont Street.	9	4	7	10	02120
Street.	20	7	6	6	02131	Gustin Street, S.B., Public way, from 220 Old					
<b>Guest Street,</b> Bri., Public way, from Arthur Street to opposite 135 Market Street.	22	5	9	4	02135	Colony Avenue to approximately 174 feet southeasterly. <b>Note;</b> there is a branch to Gustin Street, from					
<b>Guild Row</b> , Rox., Public way, from 6 Malcolm X Boulevard to opposite 2430 Washington Street.	9	5	7	10	02119	a point approximately 32 feet southeast of Old Colony Avenue to approximately 45 feet southeasterly.	7	5	2	5	02127
<b>Guild Street,</b> Rox., Public way, from 46 Lambert Avenue to opposite 2574 Washington Street.	9	5	7	10	02119	<b>Gwinnett Street,</b> H.P., Public way, from near 2 Marston Street to near 193 West Street.	18	22	5	8	02136
<b>Guilford Street,</b> Bri., Public way, from 4 Pomeroy Street to 21 Saunders Street.	21	6	9	4	02134						



Street	Wd	Prec	Dist	PWI	D Zip	Street	Wd	Prec	Dist	PWI	) Zip
<b>H Street,</b> S.B., Public way, from 1482 Columbia Road to opposite 462 East First Street. 1 - 29, 2 - 56 41 - 71, 60 - 84	6 6	5 4	2 2	5 5	02127 02127	Halleck Street, Rox., Public way, from Prentiss Street between Mindoro Street and Parker Street to Station Street between Mindoro Street and Parker Street.	9	4	7	10	02120
94 - 138 95 - 209 146 - 210	6 7 7	4 6 3 2	2 2 2 2	5 5 5 5	02127 02127 02127 02127	Hallet Street, Dor., Public way, from 42 Minot Street to approximately 214 feet southeast of 4 Hill Top Street at the Southeast Expressway.					
*H Street Place, S.B., Private way, from 47 H Street to westerly.	6	4	2	5	02127	1 - 35 2 - 30 34 - 72, 37 - 151	16 16 16	9 10 12	3 3 3	7 7 7	02122 02122 02124
Hackensack Circle, W.R., Public way, from opposite 69 Hackensack Road to approximately 295 feet southeasterly.	20	6	6	6	02167	Hallet-Davis Street, Dor., from 1 Hill Top Street to opposite 24 Marsh Street. Public way, from 1 Hill Top Street to 204 Milton Street.					
Hackensack Court, W.R., Public way, from 70 Hackensack Road to approximately 350 feet southeasterly.	20	6	6	6	02167	*Private way, from opposite 24 Marsh Street to 204 Milton Street.	16	12	3	7	02124
Hackensack Road, W.R., Public way, from 8 Crehore Road to the Boston and Brookline Boundary Line.	20	6	6	6	02167	Halliday Street, W.R., Public way, from between 149 and 167 Bourne Street to between 92 and 100 Neponset Avenue.	19	12	6	2	02131
Hackensack Terrace, W.R., Public way, from 90 Hackensack Road to approximately 316 feet southerly.	20	6	6	6	02167	Hallowell Street, Dor., Public way, from 744 Cummins Highway to approximately 166 feet northeast of 2 Newcastle Street.	18	21	5	7	02126
Hadassah Way, B.P., Public way, from 220 Boylston Street to opposite 10 Park Plaza.	5	1	2	1	02116	Hallron Street, H.P., Public way, from 65 Deforest Street to approximately 175 feet north of MacDonald Street.	18	22	5	8	02136
Hadley Street, Chsn., Public way, from 35 Parker Street to the Boston and Somerville Boundary Line.	2	7	1	1	02129	Halsey Road, H.P., Public way, from opposite 31 Cranmore Road to 5 Van Brunt Street.	18	17	5	8	02136
Hadwin Way, W.R., Public way, from 10 Harding Road to between 580 and 598 Hyde Park Avenue.	18	7	5	6	02131	<ul><li>Hamblen Street, Chsn., Private way, from 90 Arlington Avenue to southwesterly.</li><li>Hamilton Park, H.P., bounded by Hyde Park</li></ul>	2	7	1	1	02129
Hagar Street, W.R., Public way, from 11 Eliot Street to 16 Thomas Street.	19	8	6	2	02130	Avenue, Clifford Street, Parkson Street and Stanbro Street. <b>Note;</b> this park, is under the care, control and					
Halborn Street, Dor., Public way, from 174 Delhi Street to 181 West Selden Street.	19	2	4	7	02126	custody of the D.C.R. *Hamilton Place, B.P., Private way, from	18	20	5	8	02136
Hale Street, H.P., from 103 Gordon Avenue to the Stony Brook Reservation. Public way, from 103 Gordon Avenue to						between 110 and 125 Tremont Street to southeasterly. Hamilton Street, Dor., Public way, from 333	3	6	1	1	02108
Emmet Street. *Private way, from Emmet Street to the Stony Brook Reservation.	18	12	5	8	02136	Columbia Road to 132 Homes Avenue. 1 - 67, 2 - 68 69 - 160	15 15	1 2	3 4	3 3	02125 02125
<ul><li>Haley Street, Rox., Public way, from opposite 4 Dennison Street to 160 Harrishof Street.</li><li>Half Moon Place, B.P., Private way, from 297</li></ul>	11	3	7	10	02119	70 - 138 158 - 234, 187 - 229 162 - 185	15 15 15	3 7 2	3 3 4	3 3 3	02125 02122 02122
Franklin Street, Dor., Public way, from 257 Half Moon Street, Dor., Public way, from 16	3	6	1	1	02110	Hamilton Street, H.P., Public way, from 215 Neponset Valley Parkway to 16 Stanbro Street and after an interval, from 14 Parkson Street					
Lingard Street to 65 Magnolia Street. Halford Road, W.R., Public way, from 88	13	4	7	3	02125	to approximately 240 feet southwest of 47 Millstone Road.	18	20	5	8	02136
Church Street to 87 Theodore Parker Road. Halifax Street, W.R., Public way, from	20	19	6	6	02132	Hamlet Street, Dor., Public way, from 33 Belden Street to 622 Columbia Road.	7	10	7	3	02125
opposite 15 Pond View Avenue to 409 South Huntington Avenue.	19	3	6	2	02130	Hamlin Street, S.B., Public way, from 1440 Columbia Road to 467 East Eighth Street.	7	3	2	5	02127
*Hall Place, S.B., Private way, from 645 East Fifth Street to southerly.	6	6	2	5	02127	Hammond Street, B.P., Rox., Public way, from Shawmut Avenue between Kendall Street and Windsor Street to 958 Tremont					
Hall Street, W.R., Public way, from 53 Boynton Street to 146 South Street.	11	10	6	2	02130	Street. Hampden Street, B.P., Rox., Public way, from	9	3	7	1	02120
Hallam Street, Dor., Public way, from opposite 26 Auckland Street to 1064 Dorchester Avenue.	13	9	3	3	02125	850 Albany Street to opposite 385 Dudley Street. 1 - 191, 2 - 182 188 - 208, 193 - 207	8 8	3 7	7 7	10 10	02119 02119

Street	Wd	Prec	Dist	PW	D Zip	Street	Wd	Prec	Dist	PW	D Zip
Hampstead Footway, W.R., Public way, from 15 Hampstead Road to 185 South Street.	11	10	6	2	02130	Harbor Street, S.B., Private way, from Dry Dock Avenue to Northern Avenue.	6	1	2	1	02210
Hampstead Lane, W.R., Public way, from 14 Hampstead Road to 56 Hampstead Road.	11	10	6	2	02130	Harbor Crest Court, Dor., Private way, from Peninsula Place to Peninsula Place.	13	3	3	3	02125
Hampstead Road, W.R., Public way, from 380 Arborway to approximately 173 feet northwest of Hampstead Lane.	11	10	6	2	02130	Harbor Point Boulevard, Dor., Private way, from 270 Mt. Vernon Street to South Point Drive.	13	3	3	3	02125
Hancock Square, Chsn., at the junction of Essex Street, Main Street and Tibbett's Town Way.	2	6	1	1	02129	Harborview Lane, S.B., from Congress Street to Northern Avenue. Note; this lane, is under the care, control and custody of the M.P.A.	6	1	2	5	02210
Hancock Street, B.P., Public way, from 156 Cambridge Street to 31 Mt. Vernon Street. 1 - 57, 2 - 40 59 - 77 and the State House.	3	6	1 8	1	02114 02114	Harbor View Street, Dor., Public way, from 978 Dorchester Avenue to opposite 159 Sydney Street.	0	1	2	5	02210
Hancock Street, Chsn., Public way, from 61 Elm Street to 77 Green Street.	2	4	1	1	02129	Odd Even	13 13	8 7	3 3	3 3	02125 02125
Hancock Street, Dor., Public way, from 531 Columbia Road to 1245 Dorchester Avenue. 1 - 21, 2 - 92 27 - 83 85 - 319, 240 -296	13 15 15	5 1 4	7 3 3 3	3 3 3	02125 02125 02125	<ul> <li>Harcourt Street, B.P., Public way, from near 116 Huntington Avenue to approximately 266 feet southeast of 38 St. Botolph Street at the M.B.T.A. Railroad.</li> <li>Harding Road, W.R., from 290 Cummins Highway to approximately 360 feet north and</li> </ul>	4	2	2	1	02116
96 - 218 Hancock Street Stairs., Dor., Public way, from 58 Downer Avenue to 134 Hancock Street.	13 13	6 6	3	3	02125 02125	southeast of 10 Stella Road. Public way, from 290 Cummins Highway to 10 Stella Road. *Private way, from 10 Stella Road to					
Hanlon Square, Rox. Note; see Francis G. Hanlon Sqaure.						approximately 360 feet north and southeasterly.	18	7	5	6	02131
Hannon Street, Dor., Public way, from 854 Morton Street to 368 Norfolk Street.	14	5	4	7	02124	Hardwick Street, Bri., Public way, from opposite 80 Bigelow Street to 70 Dunboy Street.	22	7	9	4	02135
Hano Street, Bri., Public way, from between 90 and 120 Braintree Street to 461 Cambridge Street.	22	2	9	4	02134	Hardwick Terrace, Bri., Public way, from 44 Hardwick Street to approximately 110 feet northeasterly.	22	7	9	4	02135
Hanover Avenue, B.P., Public way, from 421 Hanover Street to 372 North Street.	3	1	1	1	02109	Hardy Street, S.B., Public way, from opposite 724 East Eighth Street to 164 Marine Road.	7	1	2	5	02127
Hanover Place, B.P., Private way, from 212 Hanover Street to northwesterly.	3	3	1	1	02113	Harlem Place, B.P., Private way, from 523 Washington Street to northwesterly.	3	8	2	1	02111
Hanover Street, B.P., from Congress Street between North Street and Sudbury Street to approximately 213 feet northeast of 409						Harlem Street, Dor., Public way, from 106 Glenway Street to 49 Greenwood Street.	14	2	4	3	02121
Commercial Street. Public way, from 45 Union Street to approximately 213 feet northeast of 409						Harleston Street, Rox., Public way, from 163 Calumet Street to 220 Parker Hill Avenue.	10	5	8	10	02120
Commercial Street. *Private way, from Congress Street between North Street and Sudbury Street to 45 Union						Harley Street, Dor., Public way, from 58 Roslin Street to 31 Welles Avenue.	17	9	4	7	02124
Street. 139 - 153, 140 - 158 155 - 209, 160 - 196	3 3	6 3	1 1	1 1	02108 02108	<b>Harlow Street,</b> Dor., Public way, from 15 Folsom Street to approximately 220 feet northwest of opposite 32 Howard Avenue.	13	2	7	3	02125
198 - 352, 211 - 357 354 - 464, 361 - 445 453 - 541, 466 - 500	3 3 3	3 1 2	1 1 1	1 1 1	02113 02113 02113	Harmon Street, Dor., Public way, from 731 Cummins Highway to 117 Greenfield Road.	18	21	5	8	02126
Hansborough Street, Dor., Public way, from 1071 Blue Hill Avenue to 468 Harvard Street.	-	11	4	7	02113	<b>Harmony Street,</b> E.B., Public way, from near 519 Bennington Street to opposite 2 Horace Street.	1	11	1	9	02128
<b>Hansford Street,</b> Rox., Public way, from opposite 150 Warren Street to approximately 155 feet westerly.	12	1	7	10	02119	Harold Park, Rox., Public way, from 30 Harold Street to approximately 200 feet					
Hanson Street, B.P., Public way, from 269 Shawmut Avenue to 540 Tremont Street.	3	7	2	1	02119	southeasterly.	12	5	7	10	02119
Harbell Terrace, Dor., Public way, from opposite 38 Leonard Street to approximately 100 feet southwesterly.	15	8	3	3	02118						

Street	Wd	Prec	Dist	PW	D Zip	Street	Wd	Prec	Dist	PW	D Zip
<b>Harold Street,</b> Rox., Public way, from Harold Park near Martin Luther King Jr. Boulevard to between 51 and 69 Holworthy Street and after an interval, from between 92 and 108 Waumbeck Street to between 32 and 56 Seaver Street.	12	2	7	10	02110	Harry Agganis Way, B.P., from 925 Commonwealth Avenue to M.D.O.T. Public way, from 925 Commonwealth Avenue to approximately 220 feet northerly. Private way, from the end of the public way to M.D.O.T.	21	2	8	4	02215
1 - 49 2 - 50 52 - 88 53 - 87 90 - 164	12 12 12 12 12 12	3 5 2 8 2	7 7 7 7 7	10 10 10 10 10	02119 02119 02119 02119 02119 02121	<ul> <li>Hart Place, S.B., Public way, from 642 East Eighth Street to approximately 124 feet northerly.</li> <li>Hartford Court, Dor., Public way, from 62</li> </ul>	7	2	2	5	02127
166 - 208 210 - 250	12 12	8 9	7 7	10 10	02121 02121	Hartford Street to approximately 151 feet southeasterly.	13	4	7	3	02125
Harriet Street, Bri., Public way, from 200 Faneuil Street to 78 Parsons Street. 1 - 65, 2 - 82 69 - 81 86 - 98, 87 - 99	22 22 22	12 11 10	9 9 9	4 4 4	02135 02135 02135	Hartford Street, Dor., Public way, from opposite 77 Howard Avenue to 23 Wayland Street. 1 - 67, 30 - 72	13	4	7	3	02125
*Harrington Avenue, Rox., Private way, from between 47 and 59 Centre Street to northwesterly.	11	1	7	10	02119	<ul> <li>2 - 16</li> <li>*Hartford Terrace, Dor., Private way, from 6 Hartford Street to northeasterly.</li> </ul>	13 13	2 2	7 7	3 3	02125 02125
Harris Avenue, W.R., Public way, from 17 Alveston Street to 726 Centre Street.	19	6	6	2	02130	Hartland Street, Dor., Public way, from 83 Saxton Street to 98 Sydney Street. Odd	13	10	3	3	02125
Harris Street, B.P., Public way, from 415 Hanover Street to 346 North Street.	3	1	1	1	02109	Even Hartlawn Road, W.R., Public way, from 157	13	8	3	3	02125
Harris Way, B.P. Note; see Brannon-Harris Way.						Baker Street to opposite 6 Constance Road. Hartley Terrace, Bri., Public way, from 56	20	16	6	6	02132
Harrishof Street, Rox., Public way, from between 81 and 112 Humboldt Avenue to approximately 89 feet northwest of 1 Haley						Ashford Street to opposite 24 Wadsworth Street. Hartwell Street, Rox., Public way, from 36	21	4	9	4	02134
Street. 81 - 131, 82 - 120 128 - 140, 133 - 147 150 - 186, 151 - 185	12 12 11	2 8 3	7 7 7	10 10 10	02121 02121 02119	Georgia Street, Rox., Fublic way, Itoli 30 Georgia Street to 13 Schuyler Street. Harvard Avenue, Bri., Public way, from 384 Cambridge Street to the Boston and Brookline	12	7	7	10	02121
Harrison Archways, B.P., Private way, from opposite 660 Harrison Avenue to northwesterly. Note; these archways, are under the care,						Boundary Line. 1 - 91, 2 - 94 101 - 243, 112 - 194 202 - 230	21 21 21	4 5 3	9 9 9	4 4 4	02134 02134 02134
control and custody of the B.H.A. Harrison Avenue, B.P., Rox., Public way,	8	1	2	1	02118	Harvard Avenue, Dor., Public way, from 27 Harvard Street to 285 Washington Street.	14	2	4	3	02121
from 45 Essex Street to 78 Warren Street. 2 - 260, 5 - 261 262 - 400, 263 - 397 403 - 561, 406 - 560 570 - 710, 587 - 681 607 - 952 - 712 - 870	3 3 3 8	8 8 7 1	2 2 2 2	1 1 1 1/10	02111 02118 02118 02118 02118	Harvard Avenue, H.P., Public way, from 1148 Hyde Park Avenue to 1213 River Street. 1 - 29, 2 - 30 31 - 89, 32 - 96	18 18	18 13	5 5	8 8	02136 02136
697 - 853, 712 - 870 865 - 943, 874 - 960 962 - 996 971 - 1191, 998 - 1192 1195 - 1211, 1196 - 1214	8 8 8 12	2 3 3 4 1	2 7 7 7 7	1/10 10 10 10 10	02118 02118 02119 02119 02119	<ul> <li>Harvard Bridge, from James J. Storrow Memorial Drive (in the City of Boston) to Memorial Drive (in the City of Cambridge).</li> <li>Note; this bridge, is under the care, control and custody of the D.C.R.</li> </ul>	5	9	8	1	02115
Harrison Avenue Extension, B.P., Public way, from 7 Avenue De Lafayette to 44 Essex Street.	3	8	2	1	02111	Harvard Park, Dor., Public way, from 18 Harvard Street to approximately 150 feet southeasterly.	17	1	4	3	02124
Harrison Place, Chsn., Private way, from 55 Russell Street to northeasterly.	2	5	1	1	02129	Harvard Place, B.P., Private way, from 311 Washington Street to northwesterly.	3	6	1	1	02108
*Harrison Street, W.R., Private way, from 184 Florence Street to 28 Marion Street. 1 - 77, 2 - 62	19	13	5	2	02131	*Harvard Place, Chsn., Private way, from 20 Harvard Street to southwesterly.	2	1	1	1	02129
66 - 78 Harrow Street, Dor., Public way, from	19	11	5	2	02131	*Harvard Place, H.P., Private way, from 15 Harvard Avenue to northeasterly.	18	18	5	8	02136
Beckwith Street to 41 Humphreys Street.	7	10	7	3	02125	Harvard Square, Chsn., Public way, from 23 Harvard Street to approximately 80 feet easterly and after an interval, from 25 Harvard Square to 47 Harvard Street.	2	1	1	1	02129

Street	Wd	Prec	Dist	PW	D Zip	Street	Wd	Prec	Dist	PW	D Zip
Harvard Street, B.P., Public way, from between 136 and 150 Harrison Avenue to near						Haul Road, S.B. Note; see South Boston Haul Road.					
71 Hudson Street.	3	8	2	1	02111	Hautevale Street, W.R., from 519 Poplar					
Harvard Street, Chsn., Public way, from 1 City Square to 92 Main Street.	2	1	1	1	02129	Street to northwesterly. Public way, from 519 Poplar Street to approximately 209 feet northwest of 15					
Harvard Street, Dor., Public way, from 548 Cummins Highway to 345 Washington Street.						Claron Street. *Private way, from the end of the public way					
1 - 139 2 - 112	14 17	2 1	4 4	3 3	02124 02124	to northwesterly.	18	11	5	6	02131
114 - 190, 141 - 167 171 - 211, 192 - 248	14 14	2 7	4 4	3 3	02124 02124	Havana Street, W.R., Public way, from 270 Beech Street to approximately 446 feet					
215 - 337, 310 - 332	14 14	9 11	4 4	3/7 7	02124 02124	northeasterly.	20	9	5	6	02131
341 - 537, 342 - 538 541 - 739, 556 - 654 544 - 552	14 14 14	11 8 14	4 4 4	7 7 7	02124 02126 02126	Havelock Street, Dor., Public way, from 1117 Blue Hill Avenue to 640 Morton Street.	14	11	4	7	02124
674 - 942 759 - 1145	18 18	3 7	5 5	7 7 7	02126 02126	Haven Street, B.P., Public way, from Rutland					
944 - 1060	18	21	5	7	02126	Street between Cumston Street and Washington Street to 446 Shawmut Avenue.	9	1	2	1	02118
Austin Farm, Boston State Hospital. Prendergast Camp.	14 18	11 21	4 5	7 7	02124 02126	Haverford Street, W.R., Public way, from 15 Cornwall Street to 2 Germania Street.	11	6	1	2	02130
<ul> <li>Harvard Terrace, Bri., Public way, from 67 Harvard Street to approximately 285 feet westerly.</li> <li>Harvard Way, Bri., Private way, from North</li> </ul>	21	4	9	4	02134	Haverhill Street, B.P., Public way, from Anthony " Rip " Valenti Way between Canal Street and North Washington Street to Causeway Street between Canal Street and		0	1	2	02150
Harvard Street near Soldiers Field Road to southeasterly.	22	1	9	4	02134	Medford Street. Odd	3	4	1	1	02114
Harvest Street, Dor., Public way, from 174						Even	3	6	1	1	02114
Boston Street to 825 Dorchester Avenue. Odd Even	7 7	8 9	2 2	3 3	02125 02125	Havey Street, W.R., Public way, from opposite 11 Alder Street to 139 Durnell Avenue.	20	2	5	6	02131
Harvest Terrace, Dor., Public way, from 15 Harvest Street to approximately 147 feet				-		Haviland Street, Rox., Public way, from 12 Hemenway Street to 151 Massachusetts					
northeasterly.	7	8	2	3	02125	Avenue.	4	6	8	10	02115
Harvester Street, Bri., Public way, from 14 Everett Street to 1 Sinclair Road.	22	5	9	4	02134	Haviland Terrace, Rox., Private way, from Haviland Street between Massachusetts Avenue and Public Alley No. 909.					
*Harvey Steel Road, Bri., Private way, from opposite 95 Everett Street (lower section) to approximately 72 feet northwesterly.	22	5	4	4	02134	<b>Note;</b> Haviland Terrace, is a 5 foot passageway, running parallel, with a portion of Public Alley No. 909.	4	6	8	10	02115
Harwood Street, Dor., Public way, from between 106 and 116 Lucerne Street to 9		10		-	00104	Havre Street, E.B., Public way, from 123 Bennington Street to 152 Sumner Street. 1 - 37, 2 - 38	1	3	1	9	02128
Willowwood Street.	14	12	4	7	02124	42 - 164, 51 - 165	1	4	1	9 9	02128
Haskel Street, Bri., Public way, from 20 Coolidge Road to 44 Hooker Street.	22	1	9	4	02134	171 - 309 174 - 290	1 1	5 6	1 1	9	02128 02128
Haslet Street, W.R., Public way, from 14 Metcalf Street to 95 Roslindale Avenue.	20	2	5	6	02131	Hawes Street, B.P., Public way, from 50 Congress Street to opposite 44 Kilby Street.	3	6	1	1	02109
Hastings Street, W.R., Public way, from between 4 and 28 Corey Street to 26						Hawkins Street, B.P., Public way, from Bowker Street to 25 New Chardon Street.	3	6	1	1	02114
Montview Street. Odd Even	20 20	18 12	6 6	6 6	02132 02132	*Hawley Place, B.P., Private way, from Arch Street between Franklin Street and Milk Street to Hawley Street.	3	6	1	1	02110
Hatch Street, S.B., Public way, from 625 East Eighth Street to 78 Marine Road.	7	2	2	5	02127	Hawley Street, B.P., Public way, from 21 Milk Street to approximately 124 feet					
Hathaway Street, W.R., Public way, from 15 Bardwell Street to 790 Centre Street.	19	9	6	2	02130	southwesterly and after an interval, from a point approximately 143 feet northeast of 40 Franklin Street to 32 Summer Street.	3	6	8	1	02110
Hatherly Road, Bri., Public way, from between 149 and 163 Chestnut Hill Avenue to opposite 21 Portina Road.	22	9	9	4	02135	Hawthorne Place, B.P., Private way, from William Cardinal O'Connell Way near Blossom Street to northeasterly.	J	0	0	I	02110
*Hathon Square, Chsn., Private way, from 201 Main Street to northeasterly.	2	1	1	1	02129	Note; not for public use.	3	5	8	1	02114
<b>*Hatton Footway,</b> Dor., Private way, from 20 Frost Avenue to northeasterly.	16	10	3	7	02122	Hawthorne Street, Rox., Public way, from 46 Cedar Street to 174 Highland Street.	11	2	7	10	02119

Street	Wd	Prec	Dist	PW	D Zip	Street	Wd	Prec	Dist	PW	D Zip
Hawthorne Street, W.R., from 37 Florence Street to approximately 287 feet southeast of opposite 28 Heathcote Street. Public way, from 37 Florence Street to opposite 28 Heathcote Street. *Private way, from opposite 28 Heathcote Street to approximately 287 feet						Heathcote Street, W.R., from 220 Poplar Street to northeast of 78 Hawthorne Street. Public way, from 220 Poplar Street to 97 Hawthorne Street. Private way, from 78 Hawthorne Street to northeasterly.	19	10	5	6	02131
southeasterly.	19	10	5	6	02131	<b>Hebron Street,</b> Dor., H.P., from Currier Street to 83 Mariposa Street.					
<b>*Hawthorne Terrace,</b> W.R., Private way, from near 8 Ashland Terrace to 102 Hawthorne Street.	19	10	5	6	02131	Public way, from 83 Mariposa Street to Yuletide Road at 201 Hebron Street. *Private way, from Yuletide Road at 201					
Hayden Street, Rox., Public way, from 136 Fisher Avenue to 225 Heath Street.	10	6	6	10	02120	Hebron Street to approximately 200 feet northeast of Canaan Street and after an interval, from a point approximately 180 feet					
Haydn Street, W.R., from 4581 Washington Street to northwest of 31 Nikisch Avenue. Public way, from 4581 Washington Street to opposite 31 Nikisch Avenue. *Private way, from 31 Nikisch Avenue to						southwest of Messinger Street to Currier Street. 1 - 79, 2 - 78 82 - 184, 83 - 185 192 - 284, 193 - 285	18 18 18	3 21 6	5 5 5	7 7 7	02126 02126 02126
northwesterly. Hayes Road, W.R., Public way, from 140	20	9	5	6	02131	<b>Hecla Street,</b> Dor., Public way, from 68 Adams Street to 1283 Dorchester Avenue.	15	4	3	3	02122
Birch Street to 4357 Washington Street. Hayes-Joyce Way, S.B.	20	2	5	6	02131	<b>Heldun Street,</b> W.R., Public way, from 75 Gardner Street to approximately 57 feet northeast of Long Terrace.	20	5	6	6	02132
Note; see Joyce-Hayes Way. Haymarket Square, B.P., at the junction of						Helen Street, Dor., Public way, from 59	20	5	0	0	02132
Blackstone Street, New Chardon Street, North Washington Street and Sudbury Street.	3	6	1	1	02111	Bernard Street to 130B Talbot Avenue.	14	2	4	3	02124
Haynes Street, E.B., Public way, from 106 Marginal Street to 11 Orleans Street.	1	3	1	9	02128	Helena Road, Dor., Public way, from 671 Adams Street to opposite 26 Burgoyne Street.	16	8	7	7	02122
Hayward Place, B.P., Public way, from Harrison Avenue Extension to 600	-	-	-	-		Hemenway Street, Rox., Public way, from 1130 Boylston Street to between 409 and 465 Huntington Avenue.		-	0	10	
Washington Street.	3	8	2	1	02111	1 - 149, 70 - 110 2 - 64	4	7 6	8 8	10 10	02115 02115
Hazelmere Road, W.R., from 95 Knoll Street to Selwyn Street.						114 - 198 151 - 253, 204 - 246	4 4	8 9	7 7	10 10	02115 02115
Public way, from 95 Knoll Street to approximately 330 feet east of Robken Road. *Private way, from the end of the public way	20	1	E	(	02121	*Hemenway Terrace, Rox., Private way, from 143 Hemenway Street to northwesterly.	4	7	8	10	02115
to Selwyn Street. <b>Hazelwood Court,</b> Rox., Public way, from opposite 42 Hazelwood Street to	20	1	5	6	02131	Hemlock Road, W.R., Public way, from opposite 51 Caledonian Avenue to 41 Gould Street.	20	16	6	6	02132
approximately 144 feet northwesterly. Odd Even	12 12	5 6	7 7	10 10	02119 02119	Hemman Street, W.R., Public way, from near 25 Highfield Road to 230 Kittredge Street.	18	10	5	6	02131
Hazelwood Street, Rox., Public way, from near 228 Townsend Street to 401 Warren						Henchman Street, B.P., Public way, from 35 Charter Street to 450 Commercial Street.	3	2	1	1	02113
Street. 10 - 52, 43 - 45 All odd numbers, (except 43 - 45).	12 12	6 5	7 7	10 10	02119 02119	*Henderson Avenue, S.B., Private way, from 496 East Sixth Street to northerly.	6	6	2	5	02127
Hazleton Street, Dor., Public way, from 1333 Blue Hill Avenue to 652 Harvard Street.	12	8	4	7	02119	*Henderson Road, Dor., Private way, from 780 Adams Street to northeast of Ross Rd.	16	9	3	7	02122
*Head Place, B.P., Private way, from opposite 40 Boylston Street to between 178 and 182						Hendry Street, Dor., Public way, from 348 Bowdoin Street to approximately 114 feet northwest of 3 Clarkson Street.	15	4	3	3	02122
Tremont Street. Heath Square, Rox. Note; see General Heath Square.	3	8	2	1	02116	Henley Street, Chsn., Public way, from near 27 Harvard Square to the junction of 30 Park Street and 34 Warren Street.	2	1	1	1	02129
Heath Street, Rox., Public way, from Columbus Avenue between Centre Street and						*Henrici Street, Dor., Private way, from 59 West Selden Street to approximately 109 feet		_	-		
New Heath Street to 100 South Huntington Avenue. 1 - 11	11	1	7	10	02130	northwesterly. Henry Street, E.B., Public way, from 16	18	2	4	7	02126
2 - 12 16 - 130, 17 - 65	11 11 10	4 7	6 6	10 10 10	02130 02130 02130	Maverick Square to 11 Paris Street. *Henry Sterling Square, S.B., Private way,	1	3	1	9	02128
69 - 105 107 - 249, 136 - 212 214 - 288, 249A - 287	10 10 10	5 6 8	8 6 8	10 10 10	02130 02130 02130 02130	from General Lawrence J. Logan Way to Monsignor Denis F. O'Callaghan Way.	7	7	2	5	02127


Street	Wd	Prec	Dist	PW	D Zip	Street	Wd	Prec	Dist	PWI	) Zip
Henshaw Street, Bri., Public way, from Cambridge Street between Elko Street and Washington Street to 386 Market Street.	22	3	9	4	02135	<b>High Street,</b> Chsn., Public way, from 36 Monument Square to between 21 and 27 Walker Street.					
<b>*Henshaw Terrace,</b> W.R., Private way, from 88 Corey Street to southwesterly.	20	18	6	6	02132	17 - 53, 24 - 54 55 - 103A 56 - 76	2 2 2	3 5 1	1 1 1	1 1 1	02129 02129 02129
Herald Street, B.P., Public way, from near 217 Albany Street to 400 Tremont Street. 36 - 69, 40 - 70 87 - 157, 88 - 156	3	8	22	1	02118 02118	80 - 142, 105 - 143 <b>High Street,</b> Dor., Public way, from 40 Church Street to 201 Hancock Street.	2 15	6 4	1 3	1 3	02129 02122
Herbert Street, Dor., Public way, from 536 Park Street to 39 West Tremlett Street.	17	3	4	7	02110	<b>Highcrest Road,</b> W.R., Private way, from Blue Ledge Drive to southeast of Blue Ledge Drive.	18	11	5	6	02131
Herbert P. Shaughnessy Square, Rox., at the junction of Walnut Avenue and Warren Street.	12	2	7	10	02119	Highcrest Terrace, W.R., Private way, from Highcrest Road to southeasterly.	18	11	5	6	02131
Herbertson Road, W.R., Public way, from 19 Eldridge Road to 30 Northbourne Road.	19	12	6	2	02130	Highfield Road, W.R., Public way, from 92 Hemman Street to 215 Metropolitan Avenue.	18	10	5	6	02131
Hereford Street, B.P., from Back Street to 941 Boylston Street. Public way, from 433 Beacon Street to 941 Boylston Street.						*Highfield Terrace, W.R., Private way, from 7 Highfield Road to approximately 156 feet northwesterly.	18	10	5	6	02131
<ul> <li>*Private way, from 448 Beacon Street to Back Street.</li> <li>*Herman Street, Rox., Private way, from 29</li> </ul>	5	9	8	1	02115	Highgate Street, Bri., Public way, from between 334 and 372 Cambridge Street to 14 Farrington Avenue.	21	4	9	4	02134
Circuit Street, W.R., Private way, from 2 *Heron Street, W.R., Private way, from 2	12	1	7	10	02119	Highland Avenue, Rox., Public way, from 5 Alvah Kittredge Park to 26 Centre Street.	9	5	7	10	02119
Eagle Street to 4907 Washington Street. Herrick Street, Bri., Public way, from	20	10	6	6	02132	<b>Highland Street,</b> H.P., Public way, from 955 Metropolitan Avenue to 36 Williams Avenue. 1 - 9	18	17	5	8	02136
opposite 50 Hichborn Street to 97 North Beacon Street.	22	5	9	4	02135	12 - 134, 15 - 131 <b>Highland Street,</b> Rox., Public way, from near	18	16	5	8	02136
<b>Hesston Terrace,</b> Dor., Public way, from 69 Pleasant Street to approximately 244 feet southwesterly.	13	9	3	3	02125	162 Centre Street, 164., 1 doite way, non near 162 Centre Street to 48 John Eliot Square. 1 - 43, 2 - 70 59 - 307, 260 - 308	9 11	5 1	7 7	10 10	02119 02119
<b>*Hester Street,</b> Bri., Private way, from 38 Beechcroft Street to 47 Turner Street.	22	10	9	4	02135	72 - 254 *Highland Terrace, Rox., Private way, from	11	2	7	10	02119
<b>*Hestia Park</b> , Rox., Private way, from 67 Walnut Avenue to northwesterly.	12	3	7	10	02119	24 Highland Avenue, Rox., Public way, Highland Park Avenue, Rox., Public way,	9	5	7	10	02119
Hewes Street, Rox., Public way, from 120 Regent Street to opposite 24 Wakullah Street.	12	3	7	10	02119	from 87 Fort Avenue to opposite 17 Highland Park Street.	11	1	7	10	02119
Hewins Street, Dor., Public way, from 47 Columbia Road to opposite 58 Erie Street.	14	6	4	3	02121	Highland Park Street, Rox., from 14 Cedar Park to 31 Fort Avenue. Public way, from 31 Fort Avenue to 38					
Hewlett Street, W.R., Public way, from 1468 Centre Street to 6 Walter Street.	20	1	5	6	02131	Highland Park Avenue. *Private way, from 38 Highland Park Avenue to 14 Cedar Park.	11	1	7	10	02119
<b>Hiawatha Road,</b> Dor., Public way, from opposite 1372 Blue Hill Avenue to 50 Fottler Road.	18	3	5	7	02126	High Rock Way, Bri., Public way, from 44 Gordon Street to 42 Imrie Road.					
<b>Hichborn Street,</b> Bri., Public way, from 123 North Beacon Street to approximately 97 feet southeast of Arthur Street.	22	5	9	4	02135	Odd Even <b>High View Avenue,</b> W.R., from 4995	21 21	6 7	9 9	4 4	02134 02134
*Hickory Avenue, Chsn., Private way, from 85 Ferrin Street to southeast of Ferrin Way.	2	2	1	1	02129	Washington Street to northwest of Cowan Avenue. Public way, from 4995 Washington Street to					
Higgins Street, Bri., Public way, from 23 Allston Street to 222 Brighton Avenue.	21	6	9	4	02134	approximately 565 feet northwesterly. *Private way, from the end of the public way to northwest of Cowan Avenue.					
Higginson Circle, Rox., at the junction of Avenue Louis Pasteur, Fenway and Park		1 /1 0	0	1.0		Odd Even	20 20	10 3	6 6	6 6	02132 02132
Drive. <b>*High Road,</b> W.R., Private way, from 7 Cross Road to Fall Road opposite 19 Overlook Road.	4/21 20	1/10	8	10 6	02215 02132	<ul> <li>*Hilary Street, Chsn., Private way, from 26 Cedar Street to 29 Cross Street.</li> <li>*Hilburn Place, W.R., Private way, from 320</li> </ul>	2	3	1	1	02129
High Street, B.P., Public way, from Atlantic Avenue opposite Rowe's Wharf to opposite			1	1		<ul><li>Poplar Street to northeasterly.</li><li>Hilburn Street, W.R., Public way, from 220 Metropolitan Avenue to 309 Poplar Street.</li></ul>	19 18	10 9	5 5	6	02131 02131
125 Summer Street.	3	6	1	1	02110		10	,	5	v	52131

Street	Wd	Prec	Dist	PWI	D Zip	Street	Wd	Prec	Dist	PW	D Zip
<b>Hildreth Street,</b> Dor., Public way, from 20 Wildwood Street to approximately 384 feet southeasterly.	14	5	4	7	02124	Hobson Street, Bri., Public way, from 297 Faneuil Street to 77 Hobart Street. 1 - 55	22	10	9	4	02135
<b>Hill Street,</b> Chsn., Public way, from opposite 31 Cook Street to 27 Sackville Street.						2 - 76 59 - 77	22 22	7 11	9 9	4 4	02135 02135
<b>Note;</b> this street, is a dead end street at the Sackville Street end.	2	5	1	1	02129	*Hobson Street, W.R., Private way, from 762 West Roxbury Parkway to northeasterly.	20	9	5	6	02131
Hillcrest Street, W.R., Public way, from 30 Elgin Street to 39 Temple Street.	20	5	6	6	02132	Hodgdon Terrace, W.R., from 12 Garth Road to 8 Midvale Road. Public way, from 8 Midvale Road to					
<b>Hillcroft Road,</b> W.R., Public way, from 925 Centre Street to approximately 706 feet northwesterly and southwesterly.	19	2	6	2	02130	<ul> <li>*Private way, from the end of the public way to 12 Garth Road.</li> </ul>	20	18	6	6	02132
<b>Hillis Road,</b> H.P., Public way, from 1503 River Street to approximately 220 feet southwest of 26 Church Street.	18	19	5	8	02136	Hoffman Street, Rox., Public way, from 46 Chestnut Avenue to 83 Lamartine Street.	10	7	6	2	02130
Hillock Street, W.R., Public way, from 347 Cornell Street to 105 Walworth Street.						*Holborn Park, Rox., Private way, from opposite 25 Holborn Street to northeasterly.	12	6	7	10	02121
2 - 34 11 - 35 38 - 68, 43 - 67	20 20 20	9 2 8	5 5 5	6 6 6	02131 02131 02131	Holborn Street, Rox., Public way, from 315 Blue Hill Avenue to 468 Warren Street.	12	6	7	10	02121
Hillsboro Road, Dor., Public way, from 119 Hazleton Street to opposite 145 Ormond	20	Ū	U	U	02101	*Holbrook Avenue, Dor., Private way, from 398 Neponset Avenue to northeasterly.	16	10	3	7	02122
Street. 1 - 15, 2 - 16 19 - 69, 20 - 70	14 14	8 14	4 4	7 7	02126 02126	Holbrook Street, W.R., Public way, from 793 Centre Street to opposite 1 Dane Street.	19	8	6	2	02130
*Hillsboro Street, Dor., Private way, from Beckwith Street at 9 Harrow Street to	14	14	т	/	02120	Holden Court, B.P., Private way, from 402 Commercial to southwesterly.	3	2	1	1	02109
approximately 156 feet northwest of 19 Groom Street.	7	10	7	7	02125	*Holden Row, Chsn., Private way, from Salem Hill Court to Wesley Street.	2	6	1	1	02129
Hillsdale Street, Dor., Public way, from near 973 Adams Street to approximately 490 feet northwest of 5 Richview Street.	16	11	3	7	02124	Holden Street, Dor., Public way, from opposite 48 Belden Street to 644 Columbia Road.	7	10	7	3	02125
*Hillside Avenue, W.R., Private way, from 26 Crandall Street and 29 Hillview Avenue to						Holiday Street, Dor., Public way, from 85 Bowdoin Street to 67 Topliff Street.	15	5	4	3	02122
221 Poplar Street. *Hillside Avenue, W.R., Private way, from 81	18	9	5	6	02130	Hollander Street, Rox., Public way, from 151 Crawford Street to Holworthy Street. 1 - 45, 2 - 48	12	2	7	10	02121
Wenham Street to southeasterly. Hillside Street, Rox., Public way, from 789	19	7	6	2	02130	49 - 69, 52 - 66	12	8	7 7	10	02121
Parker Street to 22 Parker Hill Avenue. 1 - 67, 2 - 140 69 - 151 144 - 210, 155 - 209	10 10 10	5 3 4	8 8 8	10 10 10	02120 02120 02120	Hollingsworth Street, Dor., H.P., from 821 Cummins Highway to approximately 86 feet southwest of 30 Caton Street. Public way, from 821 Cummins Highway to 30					
<b>Hill Top Street,</b> Dor., Public way, from 132 Granite Avenue to Hallet Street at Hallet- Davis Street at Hallet Square.	16	12	3	7	02124	Caton Street. *Private way, from 30 Caton Street to approximately 86 feet southwesterly. 1 - 119, 2 - 120	18	4	4	8	02126
Hillview Avenue, W.R., Public way, from 26 Crandall Street at Hillside Avenue to opposite	10	0	5	(	02121	121 - 161, 128 - 162 <b>*Hollis Place,</b> Bri., Private way, from 38	18	5	5	8	02126
49 Whitford Street. Hilton Street, H.P., Public way, from 112	18	9	5	6	02131	Allston Street to southeasterly. Holly Road, W.R., Public way, from 46 Jewett	21	6	9	4	02134
Arlington Street to 111 West Street. <b>*Hilton Terrace,</b> Rox., Private way, from		14	5	8	02136	Street to approximately 330 feet southeasterly.	18	7	5	2	02131
Walnut Avenue to northwesterly. <b>Hinckley Street,</b> Dor., Public way, from opposite 11 Bakersfield Street to 19 Pleasant Street.	11 13	3	7 3	10 3	02119 02125	Hollywood Road, W.R., Public way, from opposite 93 Willowdean Avenue to the Boston and Brookline Boundary Line at 208 Church Street.	20	19	6	6	02132
Hobart Street, Bri., Public way, from 56 Brooks Street to 16 Falkland Street.	13	6	ر	ر	02123	Holman Street, Bri., Public way, from 38 Coolidge Road to opposite 5 Hooker Street.	22	1	9	4	02134
17 - 93, 18 - 86 88 - 100	22 22	11 7	9 9	4 4	02135 02135	Holmes Alley, B.P., Private way, from 7 Smith Court to northerly.	3	6	1	1	02114
Hobson Square, Dor., at the junction of Milton Avenue and Woodrow Avenue.	17	5/7	4	7	02124	Holmes Street, Bri., Private way, from 76 Raymond Street to northeasterly.	22	2	9	4	02134


Street	Wd	Prec	Dist	PW	D Zip	Street	Wd	Prec	Dist	PWI	D Zip
<b>Holmfield Avenue,</b> H.P., Public way, from 688 River Street to the Neponset River Reservation.	18	5	5	8	02126	Horace Street, E.B., from near 6 Harmony Street to northeast of 140 Wordsworth Street. Public way, from near 6 Harmony Street to opposite 150 Byron Street.					
*Holston Street, Chsn., Private way, from Cedar Street at the rear of 6 Bartlett Street to opposite 34 Cross Street.	2	3	1	1	02129	<ul> <li>*Private way, from 140 Wordsworth Street to northeasterly.</li> <li>1 - 97, 2 - 98 99 - 137, 100 - 140</li> </ul>	1	11 12	1	9 9	02128 02128
Holton Street, Bri., Public way, from 100 Franklin Street to 83 Litchfield Street. 1 - 47, 2 - 48 49 - 121, 50 - 122	22 22	2 2	9 9	4 4	02134 02135	Horadan Way, Rox., Public way, from 649 Parker Street to 34 St. Alphonsus Street. 1 - 55, 2 - 56	10	2	8	10	02120
125 - 145, 128 - 146	22	5	9	4	02135	61 - 123, 62 - 110	10	1	8	10	02120
Holworthy Street, Rox., Public way, from 25 Hollander Street to 165 Crawford Street and 286 Walnut Avenue. 1 - 55, 2 - 66 65 - 85, 68 - 84	12 12	28	7 7	10 10	02121 02121	*Horan Way, Rox., Private way, from Bickford Street between Heath Street and Parker Street to opposite 19 Walden Street. 1 - 49	10	7	6	2	02130
Holyoke Street, B.P., Public way, from	12	0	/	10	02121	2 - 60, 51 - 67	10	6	6	2	02130
opposite 418 Columbus Avenue to approximately 413 feet northwesterly at the M.B.T.A. Railroad.	4	3	2	1	02116	<b>*Horton Street,</b> H.P., Private way, from 106 Gordon Avenue to the Stony Brook Reservation.	18	12	5	8	02136
Homer Street, E.B., Public way, from 169 Byron Street to 107 Moore Street.	1	11	1	9	02128	Hosmer Street, Dor., Public way, from 1248 Blue Hill Avenue to 481 Norfolk Street. Odd	14	14	4	7	02126
<b>Homes Avenue,</b> Dor., Public way, from 105 Bowdoin Street to 87 Mt. Ida Road.						Even Houghton Street, Dor., Public way, from 4	14	5	4	7	02126
1 - 67, 2 - 68 70 - 156, 73 - 147 149 - 159	15 15 15	5 7 9	4 3 3	3 3 3	02122 02122 02122	Pope's Hill Street to opposite 50 Victory Road.	16	5	3	7	02122
Homestead Street, Rox., Public way, from 79 Elm Hill Avenue to 360 Walnut Avenue. 1 - 39, 2 - 38	12	8	7	10	02121	Houston Street, W.R., Public way, from opposite 65 Grayfield Avenue to 57 Montview Street.	20	12	6	6	02132
42 - 200, 43 - 99 109 - 199	12 12	9 7	7 7	10 10	02121 02121	<b>Howard Avenue,</b> Dor., Public way, from opposite 616 Dudley Street to opposite 185 Quincy Street.					
<b>Homewood Road,</b> W.R., Public way, from 60 St. Theresa Avenue to approximately 351 feet northeasterly.	20	14	6	6	02132	1 - 49, 2 - 76 51 - 103 78 - 130	13 13 13	2 1 4	7 7 7	3 3 3	02125 02125 02125
<b>Hooker Street,</b> Bri., Public way, from opposite 30 Royal Street to approximately 378 feet northeast of 40 North Harvard Street.	22	1	9	4	02134	105 - 199, 140 - 174 178 - 214	13 13	1 4	7 7	3 3	02125 02125
Hooper Street, Dor., Public way, from 20 Melville Avenue to 25 Tremlett Street.	17	3	4	7	02124	<ul> <li>*Howard Place, Chsn., Private way, from 17 Elm Street to southeasterly.</li> <li>Howard Place, Dor., Public way, from 5</li> </ul>	2	5	1	1	02129
<b>*Hooten Court,</b> E.B., Private way, from 171 Everett Street to southwesterly.	1	1	1	9	02128	Howard Avenue to approximately 205 feet northwesterly.	13	2	7	3	02125
<b>Hopedale Street,</b> Bri., Public way, from 326 North Harvard Street to approximately 120 feet northeast of Windom Street.	22	1	9	4	02134	Howard Street, Rox., Public way, from 148 Gerard Street to 134 Hampden Street.	8	3	7	10	02119
Hopestill Street, Dor., Public way, from 24 Aspinwall Road to 17 Southern Avenue.	17	3	4	7	02124	Howe Street, Dor., Public way, from 117 Hancock Street to Howe Terrace.	15	4	3	3	02125
Hopewell Road, H.P., Public way, from opposite 67 Belnel Road to 39 Osceola Street.	18	5	5	8	02126	<ul> <li>*Howe Terrace, Dor., Private way, from opposite 45 Howe Street to southeasterly.</li> <li>Howell Street, Dor., Public way, from 120</li> </ul>	15	4	3	3	02125
<b>*Hopkins Place,</b> Dor., Private way, from 19 Faunce Road to southeasterly.	18	4	4	7	02126	Boston Street, Dor., Public way, from 120 Boston Street, Dor., Public way, from 969	7	8	2	3	02125
<b>Hopkins Road,</b> W.R., Public way, from 456 Pond Street to the Boston and Brookline Boundary Line at St. Paul's Avenue (in the Town of Brookline).	19	2	6	2	02130	Dorchester Avenue to 8 Pleasant Street. Odd Even	13 13	7 8	3 3	3 3	02125 02125
Hopkins Street, Dor., Public way, from 29 Corbet Street to 123 Evans Street.	19	2 10	6 4	2 7	02130	Howitt Road, W.R., Public way, from 195 Bellevue Street to 140 St. Theresa Avenue. 1 - 79, 2 - 30	20	14	6	6	02132
						32 - 64 64 - 80	20 20	10 5	6 6	6 6	02132 02132

Street	Wd	Prec	Dist	PW	D Zip	Street	Wd	Prec	Dist	PW	D Zip
Howland Street, Rox., Public way, from 180 Harold Street to 615 Warren Street. 1 - 23, 2 - 24 25 - 99, 26 - 100 102 - 128, 103 - 129	12 12 12	2 9 8	7 7 7	10 10 10	02121 02121 02121	<ul> <li>Humphreys Street, Dor., Public way, from opposite 693 Dudley Street to 83 East Cottage Street.</li> <li>Hunnewell Avenue, Bri., from 14 Champney Street to the Boston and Newton Boundary</li> </ul>	7	10	7	3	02125
<b>Hoyt Street,</b> Dor., from 1246 Dorchester Avenue to approximately 327 feet southeasterly.						Line. Public way, from 14 Champney Street to 29 Burton Street.					
Public way, from 1246 Dorchester Avenue to approximately 327 feet southeasterly. *Private way, from the rear of 1246						<ul> <li>*Private way, from 32 Burton Street to the Boston and Newton Boundary Line.</li> <li>Hunter Street, Chsn., Public way, from near</li> </ul>	22	13	9	4	02135
Dorchester Avenue to approximately 46 feet southeasterly.	15	6	3	3	02125	15 Bunker Hill Street to Vine Street between Decatur Street and Moulton Street.	2	2	1	1	02129
Hubbard Street, W.R., Public way, from 180 Chestnut Avenue to 207 Lamartine Street.	19	4	6	2	02130	<b>*Hunter Street,</b> W.R., Private way, from 36 Florian Street to 370 Hyde Park Avenue.	19	12	6	2	02131
Hubbardston Road, Dor., Public way, from 135 Savin Hill Avenue to approximately 396 feet southwesterly.	13	10	3	3	02125	Huntington Avenue, B.P., Rox., Public way, from 230 Dartmouth Street to the Boston and Brookline Boundary Line.					
Huckins Street, Rox., Public way, from 30 Blue Hill Avenue to opposite 14 Dennis Street.						1 - 53, 2 - 144 55 - 149 150 - 242, 151 - 245	4 4 4	2 2 5	2 2 7	1 1 1/10	02116 02199 02115
Odd Even	8 8	5 7	7 7	3 3	02119 02119	244 - 370, 247 - 369 387 - 505, 406 - 576 511 - 721, 584 - 634	4 4 4	8 9 10	7 7 8	10 10 10	02115 02115 02115
<b>Hudson Street,</b> B.P., Public way, from 67 Beach Street to opposite 249 Harrison Avenue.	3	8	2	1	02111	636 - 672 682 690 - 782, 727 - 779	10 10 10	1 2 3	8 8 8	10 10 10 10	02115 02115 02115 02115
Hulbert Street, Rox., Public way, from 91 Regent Street to 113 Regent Street.	9	5	7	10	02119	783 - 929, 784 - 834 836 - 926	10 10 10	4 8	8 8	10 10 10	02115 02115 02115
Hull Street, B.P., Public way, from 600 Commercial Street to 178 Salem Street.						Huntington Avenue, H.P., Public way, from 21 Collins Street to between 961 and 977 River Street.					
1 - 73, 2 - 54 58 - 80	3 3	2 3	1 1	1 1	02113 02113	216 - 396, 219 - 387 404 - 500, 405 - 495	18 18	8 15	5 5	10 10	02136 02136
Hull Street Court, B.P., Private way, from 4 Hull Street to southwesterly.	3	2	1	1	02113	Huntington Road, Bri., Private way, from opposite 5 Glenley Terrace to the Boston and					
<b>*Humarock Way</b> , H.P., Private way, from 220 Wood Avenue to northeasterly.	18	6	5	8	02136	Newton Bounday Line. Huntoon Street, Dor., from 18 Medway Street	22	4	9	4	02135
Humboldt Avenue, Rox., Public way, from 108 Seaver Street to 132 Walnut Avenue. 1 - 41, 2 - 36	12	3	7	10	02119	to northeast of 40 Butler Street. Public way, from 18 Medway Street to 43 Butler Street.					
38 - 90 43 - 67 69 - 79	12 12 12	6 5 2	7 7 7	10 10 10	02119 02119 02119	*Private way, from 40 Butler Street to northeasterly.	17	13	3	7	02124
81 - 153A, 98 - 160 155 - 209	12 12 12	2 2 8	7 7 7	10 10 10	02119 02121 02121	Hurd's Lane, Chsn., Public way, from 39 Harvard Square to 58 Main Street.	2	1	1	1	02129
162 - 224, 211 - 249 226 - 294, 257 - 293	12 12	9 7	7 7	10 10	02121 02121	<b>Hurlcroft Avenue,</b> Dor., Public way, from 2005 Dorchester Avenue to approximately 282 feet northwesterly.	17	4	3	7	02124
<b>Humboldt Court,</b> Rox., Public way, from opposite 65 Humboldt Avenue to approximately 215 feet southeasterly and northeasterly.	12	5	7	10	02119	<b>Huron Circle,</b> Dor., Public way, from 372 Gallivan Boulevard to 372 Gallivan Boulevard.	16	11	3	7	02124
Humboldt Place, S.B., Private way, from opposite 542 Dorchester Avenue to southwesterly.	7	6	2	5	02127	<b>Huron Path</b> , Dor., Public way, from opposite 41 Huron Circle, running parallel with the M.B.T.A. Railroad to 27 Beale Street.		11	3	7	02124
Humes Road, Dor., Public way, from 495 Ashmont Street to 50 Nahant Avenue.	16	9	3	7	02122	Hutchings Street, Rox., Public way, from 99 Elm Hill Avenue to 250 Harold Street.					
<b>*Hummingbird Lane,</b> W.R., Private way, from West Main Street to northwest of Lark Drive.	14	9	4	7	02124	1 - 107, 2 - 10 109 - 137, 112 - 134	12 12	7 9	7 7	10 10	02121 02121
Humphreys Place, Dor., Public way, from 49 Humphreys Street to approximately 350 feet northwesterly.	7	10	7	3	02125						
	,	- 0		2		1					

Street	Wd Prec Dist PWD Zip	Street	Wd I	Prec	Dist	PW	D Zip
<ul> <li>Hutchinson Street, Dor., from 329 Gallivan Boulevard to approximately 139 feet southeast of 36 Brookvale Street.</li> <li>Public way, from 329 Gallivan Boulevard to 36 Brookvale Street.</li> <li>*Private way, from 36 Brookvale Street to approximately 139 feet southeasterly.</li> </ul>	16 11 3 7 02124	Hyde Park Avenue, H.P., W.R., Public way, from 3724 Washington Street at Tower Street to approximately 290 feet southwest of 25 Millstone Road. Note; the portion of Hyde Park Avenue, from Milton Street to Wolcott Square, is under the care, control and custody of the D.C.R. 1 - 299, 38 - 300 2 - 36 303 - 335, 306 - 336 337 - 439, 338 - 410 416 - 604, 441 - 593 597 - 749, 610 - 748 750 - 873, 752 - 872 875 - 1103, 878 - 1104 1110 - 1234, 1111 - 1265 1236 - 1772, 1269 - 1743 1751 - 1939, 1784 - 1940	19 19 18 18 18 18 18 18 18 18	7 8 12 12 7 8 8 14 13 18 20	6 6 6 6 5 5 5 5 5 5 5 5 5 5 5 5 5 5 5 5	2 2 2 2 2 2 8 8 8 8 8 8 8 8 8 8	02130 02130 02131 02131 02131 02136 02136 02136 02136 02136



Street	Wd	Prec	Dist	PWI	D Zip	Street	Wd	Prec	Dist	PW	D Zip
I Street, S.B., Public way, from 1520						105 - 203, 134 - 160	5	2	8	10	02215
Columbia Road to 485 East First Street. 1 - 69, 2 - 102 81 - 95 101 - 149, 104 - 146	6 6 6	5 4 6	2 2 2	5 5 5	02127 02127 02127	<b>Irena Road,</b> Dor., Public way, from between 977 and 1001 Adams Street to approximately 160 feet northwesterly.	16	11	3	7	02124
151 - 225, 154 - 212	7	2	$\frac{2}{2}$	5	02127	Irene Lowney Lane, H.P., Public way, from			-		
<b>Ida Street,</b> E.B., Public way, from 6 Brigham Street to Ruth Street at the rear of 6 Brigham Street.	1	1	1	9	02128	1234 Hyde Park Avenue to approximately 145 feet northeasterly. Odd Even	18 18	13 18	5 5	8 8	02136 02136
Idaho Street, Dor., Public way, from opposite 213 Manchester Street to 121 River Street.	17	14	3	7	02126	Irma Street, Dor., Public way, from 186 Callender Street to 195 Woodrow Avenue.	14	12	4	7	02130
Iffley Road, W.R., Public way, from 451 Walnut Avenue to 3190 Washington Street.	11	5	7	2	02130	*Iron Street, S.B., Private way, from A Street	14	12	4	/	02124
<b>Imbaro Road,</b> H.P., Public way, from Neponset Valley Parkway at the rear of 1724						between Mt. Washington Way and Richards Street to Medallion Avenue.	6	1	2	5	02210
River Street to approximately 400 feet southwest of 34 Norton Street. <b>Note;</b> the portion of Imbaro Road, from Bunker Street to Neponset Valley Parkway, is pedestrian access only.	18	19	5	8	02136	<b>Iroquois Street,</b> Rox., Public way, from 149 Calumet Street at Judge Street to Sachem Street at Waymount Street opposite Wait Street between Hillside Street and Parker Hill Avenue.					
<b>Imrie Road,</b> Bri., Public way, from 526 Cambridge Street to approximately 60 feet		- /	-	Ĵ		1 - 79, 2 - 76 80 - 88, 81 - 87	10 10	5 4	8 8	10 10	02120 02120
southeast of 2 High Rock Way at the Stanley A. Ringer Playground. 1 - 7, 2 - 42	21	6	9	4	02134	Irving Street, B.P., Public way, from 218 Cambridge Street to 45 Myrtle Street. Odd	5	4	8	1	02114
17 - 49	21	7	9	4	02134	Even	3	6	1	1	02114
<b>Independence Drive,</b> W.R., Public way, from 685 Veterans of Foreign Wars Parkway to the Boston and Brookline Boundary Line.	20	20	6	6	02167	Irving W. Adams Park, W.R., bounded by Poplar Street, South Street and Washington Street.	20	2	5	6	02131
<b>India Street,</b> B.P., Public way, from the John F. Fitzgerald Expressway Surface Road at Atlantic Avenue to 131 State Street.						<b>*Irwin Avenue,</b> H.P., Private way, from 55 Farrar Avenue to Ruskin Road.	18	8	5	8	02136
1 - 5 21 - 47	3 3	6 6	1 1	1 1	02110 02110	Irwin Avenue, Rox., Public way, from 109 Blue Hill Avenue to approximately 315 feet			_		
48 49 - Out.	3	6 6	1	1	02109 02109	northwesterly.	12	4	7	3	02119
<b>Industrial Drive,</b> H.P., Private way, from	3	0	1	1	02109	Isabella Street, B.P., Public way, from 131 Arlington Street to 200 Columbus Avenue.	5	1	2	1	02116
below Milton Street, near its junction with Neponset Valley Parkway and Sprague Street to the Boston and Dedham Boundary Line.	18	20	5	8	02136	Island Street, Rox., Public way, from 895 Massachusetts Avenue to Reading Street. 1 - 63, 2 - 74 65 - 155, 76 - 154	8 8	3	7 7	10 10	02119 02119
<b>Ingleside Street,</b> Rox., Public way, from 208 Blue Hill Avenue to between 86 and 108 Dacia Street.	13	1	7	3	02125	Island View Place, Dor., Private way, from North Point Drive to Peninsula Place.	13	3	3	5	02125
<b>*Inman Street,</b> S.B., Private way, from 451 D Street to southeasterly.	6	1	2	5	02127	<b>Islington Street,</b> Bri., Public way, from opposite 20 Armington Street to 254 Brighton Avenue.	21	6	9	4	02134
Intervale Street, Dor., Rox., Public way, from 284 Columbia Road to 570 Warren Street. 1 - 27, 2 - 22	12	2	7	3	02121	Islington Terrace, Bri., Private way, from opposite 26 Armington Street to northeasterly.	21	6	9	4	02134
30 - 220, 35 - 219	14	1	4	3	02121	Itasca Street, Dor., Public way, from 682					
<ul> <li>*Intervale Terrace, Dor., Private way, from 102 Intervale Street to northeasterly.</li> <li>Inwood Street, Dor., Public way, from</li> </ul>	14	1	4	3	02121	Cummins Highway to 78 Mattapan Street. 1 - 173, 2 - 174 179 - 279, 180 - 280	18 18	3 21	5 5	7 7	02126 02126
opposite 10 Norton Street to 15 Olney Street.	15	2	4	3	02125	<b>*Ivanhoe Street,</b> B.P., Private way, from 46 Upton Street to 111 West Dedham Street.	9	1	4	1	02118
<b>Iona Street,</b> W.R., Public way, from 106 Beech Street to 330 Belgrade Avenue.	20	8	5	6	02131	<b>Ivory Street</b> , W.R., Public way, from 20 Dent Street to opposite 92 Temple Street.	20	13	6	6	02110
<b>Iowa Street,</b> Dor., Public way, from 116 Dakota Street to 109 Westville Street.	15	5	4	3	02124	*Ivy Lane, Bri., Private way, from North		13			
*Ipswich Place, E.B., Private way, from 223 Everett Street to southwesterly.	1	1	1	9	02128	Harvard Street to South Campus Drive.	22	1	9	4	02134
<b>Ipswich Street,</b> B.P., Rox., Public way, from 1091 Boylston Street to 1249 Boylston Street. 2 - 30	5	10	8	10	02215						

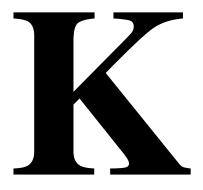


Street	Wd	Prec	Dist	PW	D Zip	Street	Wd	Prec	Dist	PWI	D Zip
<ul> <li>*Jackson Avenue, B.P., Private way, from 75 Charter Street to 500 Commercial Street.</li> <li>Jackson Avenue, Bri. Note: see William Jackson Avenue.</li> </ul>	3	2	1	1	02113	James J. Storrow Memorial Drive, B.P., from David G. Mugar Way to Soldiers Field Road near University Road. Note; this is a park road, under the care,					
*Jackson Place, B.P., Private way, from 10 Winter Street to southwesterly.	3	8	2	1	02108	control and custody of the D.C.R. James O'Neill Street, S.B., Public way, from	5/21				
Jackson Square, Bri., at the junction of Chestnut Hill Avenue, Union Street and	3	0	2	1	02108	Columbia Road between Mercer Street and Old Colony Avenue to Patterson Way.	7	6	2	5	02127
Winship Street. Jackson Square, Bri., at the junction of	21	13	9	4	02135	Jamestown Terrace, Dor., Public way, from 27 Dania Street to approximately 130 feet southeasterly.	18	1	4	7	02126
Jackson Square, BH., at the junction of Dunboy Street and Perthshire Road. Jackson Street, H.P., Private way, from 21	22	7	9	4	02135	<b>*Jarvis Place,</b> Rox., Private way, from 106 George Street to northeasterly.	8	5	7	10	02119
Factory Street to Folsom Street at Dana Avenue.	18	18	5	8	02136	*Jason Terrace, S.B., Private way, from 123 G Street to westerly.	7	3	2	5	02127
Jacob Street, Dor., Public way, from opposite 126 Ballou Avenue to 32 Jones Avenue.	14	13	4	7	02124	<b>Jay Street,</b> S.B., Public way, from 534 East Fifth Street to approximately 85 feet northerly.		6	6	2	5
Jacobbe Road, E.B. Note; see Monsignor Albert J. Jacobbe Road.						*Jeanne Drive, Dor., Private way, from 22 Beechwood Street to opposite 209 Geneva					
Jacqueline Road, W.R., Public way, from opposite 49 Ansonia Road to opposite 31	20	16	6	(	02122	Avenue. Jeffers Street, W.R., Public way, from 25	14	1	4	3	02121
Birchland Avenue. Jaeger Terrace, W.R., Public way, from 285	20	16	6	6	02132	Alpheus Road to 2 Bateman Street. *Jefferson Avenue, Chsn., Private way, from 3	18	22	5	8	02131
Pond Street to approximately 353 feet northerly and northeasterly.	19	2	6	2	02130	Bartlett Street to 166 Bunker Hill Street. Jefferson Street, B.P., Public way, from 8	2	4	1	1	02129
<b>Jalleison Street,</b> H.P., Private way, from near and opposite 940 American Legion Highway to 72 Navarre Street.	18	8	5	8	02136	Fayette Street to opposite 350 Tremont Street at Charles Street South.	5	1	2	1	02116
*Jamaica Place, W.R., Private way, from 224 Arborway to 55 Jamaica Street.						Jeffries Street, E.B., Public way, from 300 Marginal Street to 389 Maverick Street.	1	1	1	9	02128
<b>Note;</b> there is a branch to Jamaica Place, from 1 Jamaica Place to southwesterly.	11	9	6	2	02130	Jenkins Street, S.B., Public way, from 326 Dorchester Street to 287 Old Colony Avenue.	7	6	2	5	02127
Jamaica Street, W.R., Public way, from 97 South Street to 97 South Street. 1 - 97, 18 - 104	11	9	6	2	02130	Jennett Avenue, W.R., Public way, from 533 La Grange Street to opposite 76 Potomac Street.	20	12	6	6	02132
2 - 16 <b>Jamaicaway</b> , Rox., W.R., from 914	11	10	6	2 2	02130	*Jenton Way, B.P., Private way, from 55 Batterymarch Street to 274 Franklin Street.	3	6	1	1	02110
Huntington Avenue to 116 Prince Street. <b>Note;</b> this is a park road, under the care, control and custody of the D.C.R.	10	0	0		00100	Jerome Street, Dor., Public way, from opposite 26 Everett Avenue to 26 Hancock Street. 1 - 11, 2 - 26 13 - 27	13 13	5 6	7 3	3 3	02125 02125
2 - 220 224 - 252 From Lochstead Avenue to Perkins	10 10	8 9	8 6	2 2	02130 02130	Jersey Street, B.P., Public way, from between 1284 and 1304 Boylston Street to 95 Park	15	0	5	5	02125
Street, Odd. 332 - 414 From Burroughs Street to Lochstead	19 19	3 3	6 6	2 2	02130 02130	Jerusalem Place, B.P., Private way, from 112	5	2	8	1	02215
Avenue, Odd. 424 - 480	19 19	5 5	6 6	2 2	02130 02130	Salem Street, W.R., from opposite 321	3	4	1	1	02113
From Burroughs Street to Orchard Street, Even. From Orchard Street to Prince Street,	19	8	6	2	02130	Grove Street to southeasterly. Public way, from opposite 321 Grove Street to					
Even. North side only, Odd.	19 19	9 3	6 6	2 2	02130 02130	approximately 646 feet northeasterly. *Private way, from the end of the public way to southeasterly.	20	3	6	6	02132
*Jamaicaway Court, W.R., Private way, from between 434 and 476 Jamaicaway to opposite 31 Lakeville Road.	19	5	6	2	02130	Jess Street, W.R., Public way, from 9 Porter Street to approximately 229 feet southwesterly.	eet 11	6	6	2	02130
*James Street, W.R., Private way, from between 427 and 495 Cummins Highway						<b>Jette Court,</b> Bri., Private way, from opposite 12 Fidelis Way to opposite 34 Fidelis Way.	21	9	9	4	02135
between Mt. Calvary Road and Pleasantview Street to southwesterly. <b>Note;</b> this street, is an entrance to Oak Lawn						<b>Jewett Street,</b> W.R., Public way, from opposite 15 Mt. Hope Street to 29 Neponset Avenue.	18	7	5	2	02131
Cemetery.	18	8	5	2	02131	<b>Jewish War Veterans Drive,</b> W.R., from Forest Hills Entrance Drive to Forest Hills Entrance Drive.					

Street	Wd	Prec	Dist	PWI	D Zip	Street	Wd	Prec	Dist	PW	D Zip
<b>Note;</b> this is a park road, under the care, control and custody of the Boston Parks and Recreation Department.	12	7	7	2	02130	Johnson Street, W.R., Public way, from 67 Baker Street to 85 Baker Street. Note; there is a branch to Johnson Street, from 56 Johnson Street to Miami Avenue.	20	16	6	6	02132
<b>Jimmy Fund Way</b> , Rox., Public way, from opposite 43 Binney Street to 440 Brookline Avenue.	4	10	8	10	02215	<b>Johnson Terrace,</b> Dor., Public way, from 40 Woodrow Avenue to approximately 186 feet southeasterly at the M.B.T.A. Railroad.	14	10	4	7	02124
Joan Road, H.P., Public way, from 19 Dodge Road to 5 Leighton Road.	18	19	5	8	02136	Johnston Road, Dor., Public way, from 1089					
<b>Jo-Anne Terrace,</b> Dor., Public way, from 903 Adams Street to approximately 300 feet southwesterly.	16	11	3	7	02124	Blue Hill Avenue to 492 Harvard Street. Johnswood Footway, W.R., Public way, from opposite 44 Johnswood Road at the rear of 144	14	11	4	7	02124
John A. Andrew Street, W.R., Public way, from opposite 113 Carolina Avenue to 11 Newbern Street.	19	6	6	6	02130	Cummins Highway to 7 Sherwood Street. Johnswood Path, W.R., Public way, from 86 Brown Avenue to 57 Johnswood Road.	19 19	10 10	5 5	2 2	02131 02131
John Alden Road, W.R., Public way, from 232 La Grange Street to St. Theresa Avenue						Johnswood Road, W.R., Public way, from 14 Prospect Avenue to 14 Prospect Avenue.	19	10	5	2	02131
between Howitt Road and Myles Standish Road.	20	5	6	6	02132	Joiner Street, Chsn., Public way, from opposite 75 Constitution Road to 23 Park Street.	2	1	1	1	02129
John Eliot Square, Rox., at the junction of Bartlett Street, Centre Street, Dudley Street, Highland Street and Roxbury Street. Note; within John Eliot Square, is the Veterans	0	5	7	10	02110	Jones Avenue, Dor., Public way, from 27 Ballou Avenue to 16 Mascot Street. 1 - 31 2 - 54, 33 - 35	14 14	10 13	4	7 7	02124 02124
Memorial Circle Safety Island. John F. Fitzgerald Expressway, B.P., Chsn., Rox., from the vicinity of City Square (in	9	5	7	10	02119	Jones Avenue Footway, Dor., Public way, from 28 Ballou Avenue to 197 Norfolk Street. From Ballou Avenue to the M.B.T.A.		15	·	,	02121
Charlestown) to its connection with the General Casimir Pulaski Skyway in the vicinity of Massachusetts Avenue and						Railroad. From Norfolk Street to the M.B.T.A.	14 17	13 7	4 4	7 7	02124 02124
Southampton Street, also with a connection north of Causeway Street to David G. Mugar Way and another connection from the vicinity of City Square (in Charlestown) to the Tobin						Railroad. Jordan Road, Bri., Public way, from 249 Corey Road to the Boston and Brookline Boundary Line.	21	8	4	4	02124
Bridge. <b>Note;</b> portions of the John F. Fitzgerald Expressway are surface roads, from North						*Joseph Court, Rox., Private way, from 6 Bickford Avenue to northwesterly.	10	6	6	10	02120
Street to High Street and from Summer Street to Kneeland Street. <b>Note;</b> this expressway, is under the care, control and custody of the M.D.O.T.						Joseph Street, Dor., Public way, from 89 Brent Street to 100 Welles Avenue.	10	3	3	7	02124
John F. Gilmore Bridge, from Austin Street (in the City of Boston) to Monsignor McGrath Highway (in the City of						Joseph Agri Street, S.B., Public way, from opposite 267 Old Colony Avenue to Reverend Richard A. Burke Street between Dorchester Street and Patterson Way.	7	5/6	2	5	02127
Cambridge). <b>Note;</b> this bridge, is under the care, control and custody of the D.C.R.	2	1	1	1	02129	Joseph F. Sullivan Square, Bri., at the junction of Blenford Road, Colborne Road, Melton Road and Nottingham Road.	21	3/11	9	4	02135
John F. Lindsay Square, B.P., at the junction of Causeway Street, Lomasney Way, Merrimac Street and Staniford Street	3	6	1	1	02114	Joseph Warren Square, Rox., at the junction of Regent Street, St. James Street an Warren Street.	12	1	7	10	02119
John T. Marr Bridge, Dor., from 120 Savin Hill Avenue near Sydney Street to 126 Savin Hill Avenue near Hubbardston Road.						<b>Josephine Street,</b> Dor., Public way, from 14 Ditson Street to 450 Geneva Avenue.	15	8	3	3	02122
<b>Note;</b> this bridge, is under the care, control and custody of the M.D.O.T.	13	10	3	3	02125	Joslin Place, Rox., Public way, from opposite 440 Brookline Avenue to Pilgrim Road between Deaconess Road and Longwood					
<b>Johnny Court,</b> B.P., Public way, from 219 Harrison Avenue to Maple Place.	3	8	2	1	02111	Avenue.	3	10	8	10	02215
Johnray Road, H.P., Private way, from 713 River Street to northwesterly.	18	5	5	8	02126	*Joy Place, B.P., Private way, from opposite 1 Joy Street to northeasterly.	5	3	8	1	02108
*Johnson Avenue, Rox., Private way, from opposite 8 Buckley Avenue to 306 Centre Street.	10	7	6	10	02130	Joy Street, B.P., Public way, from 34 Beacon Street to 172 Cambridge Street. 1 - 7, 2 - 6 8 - 24, 9 - 25	5 5	33	8 8	1 1	02108 02114
Johnson Square, B.P. Note; see Francis B. Johnson Square.						32 - 90, 33 - 91 Joyce Road, H.P., Public way, from near 48 George Street to opposite 247 Wood Avenue.	3 18	6 6	8 5	1 8	02114 02136
						1					

Flaherty Way	Way, S.B., Private way, from to opposite 51 West Seventh
Street.	
Odd	
Even	


Street. Odd Even	6 6	2 1	2 2	5 5	02127 02127
<b>Joyce Kilmer Road,</b> W.R., Public way, from 60 Baker Street to 65 Northdale Road.	20	16	6	6	02132
*Judge Street, Rox., Private way, from 149 Calumet Street to 210 Parker Hill Avenue.	10	5	8	10	02115
Judson Street, Dor., Public way, from 28 Brookford Street to 46 West Cottage Street.	13	1	7	3	02125
Julian Street, Rox., Dor., Public way, from 156 Blue Hill Avenue to 63 Howard Avenue.	13	1	7	3	02125
<b>Juliette Street,</b> Dor., Public way, from 12 Fox Street to Linden Street at Ronan Park.	15	9	3	3	02122
June Street, W.R., from 437 Beech Street to Blue Ledge Drive. Public way, from 437 Beech Street to approximately 426 feet southwesterly. Private way, from the end of the public way to Blue Ledge Drive.	18	11	5	6	02131
<b>Juniper Street,</b> Rox., Public way, from between 3 and 16 Cedar Street to 12 Thornton Street.	9	5	7	10	02119
Juniper Terrace, Rox., Public way, from 29 Juniper Street to 2609 Washington Street.	9	5	7	10	02119
<b>Justin Road,</b> Bri., Public way, from 41 Atkins Street to 30 Bigelow Street.	22	13	9	4	02135



Street	Wd	Prec	Dist	PW	D Zip	Street	Wd	Prec	Dist	PWD	) Zip
<b>K Street,</b> S.B., Public way, from 1612 Columbia Road to Power House Street. 1 - 247, 2 - 246	6	5	2	5	02127	<b>Kenberma Road,</b> Dor., Public way, from 7 Elwyn Road to 443 Washington Street.	17	1	4	3	02124
258 - 308, 267 - 305 311 - 383, 312 - 384 389 - 417, 390 - 410	6 7 7	6 2 1	2 2 2 2	5 5 5	02127 02127 02127 02127	Kendall Street, B.P., Public way, from Shawmut Avenue between Hammond Street and Lenox Street to Lenox Street	0	2	7	1	02110
<b>*K Street Place,</b> S.B., Private way, from 210 K Street to easterly.	6	5	2	5	02127	near Tremont Street. <b>Kenilworth Street</b> , Rox., Public way, from	9 9	3	7	1 10	02118 02119
*Kalada Park, Rox., Private way, from 30 Holborn Street to northeasterly.	12	6	7	10	02121	27 Dudley Street to 69 Dudley Street. <b>Kenmare Road,</b> Dor., Public way, from 478 Colliner Devleyer to 226 Minet Street		5	7		
Kane Street, Dor., Public way, from 51 Bellevue Street to 52 Stanley Street.	15	1	3	3	02125	Gallivan Boulevard to 236 Minot Street. Kenmore Square, B.P., at the junction of	16	11	3	7	02124
<b>Kardon Road,</b> H.P., Public way, from opposite 5 Dietz Road to approximately 300 feet southeasterly.	18	19	5	8	02136	Beacon Street and Commonwealth Avenue. <b>Kenmore Street,</b> B.P., Public way, from 496 Commonwealth Avenue to 545	5	10	8	10	02215
Kavanaugh Way, Rox., Public way, from 9 Holborn Street to approximately 138 feet						Newbury Street. <b>Kennebec Street,</b> Dor., H.P., from near and opposite 59 Currier Street to 69 Mariposa	5	10	8	10	02215
southwesterly. Keane Road, W.R., Public way, from 335 Corey Street to opposite 670 Veterans of	12	6	7	10	02121	Street. Public way, from 69 Mariposa Street to 615 Cummins Highway.					
Foreign Wars Parkway. Keany Square, B.P., at the junction of	20	20	6	6	02132	*Private way, from 610 Cummins Highway to approximately 200 feet northeast of Canaan Street and after an interval, from a					
Causeway Street, Endicott Street and North Washington Street. <b>Kearsarge Avenue,</b> Rox., Public way, from	3	2	1	1	02114	point approximately 548 feet southwest of Currier Street to near and opposite 59 Currier Street.					
90 Warren Street to 20 Winthrop Street. Keegan St. Rox., Public way, from 121	12	1	7	10	02119	1 - 81, 2 - 80 84 - 210, 85 - 205 220 - 274, 223 - 275	18 18 18	3 21 6	5 5 5	7 7/8 7	02126 02126 02126
Hampden Street to approximately 590 feet northwest of 10 Adams Street.	8	3	7	10	02119	<b>Kenneth Street,</b> W.R., Public way, from 59 Beech Street to 64 Stratford Street.	20	11	6	6	02132
Keenan Road, Bri., Public way, from 265 Market Street to 32 Ryan Road.	22	12	9	4	02135	Kenney Street, Rox., Public way, from 83 Day Street to approximately 498 feet	10	0	0	2	02120
Keith Street, W.R., Public way, from 447 Baker Street to 672 La Grange Street.	20	17	6	6	02132	northwesterly. <b>Kenrick Street</b> , Bri., Public way, from 172	10	8	8	2	02130
Kelly Square, E.B. Note; see William C. Kelly Square.						Lake Street to the Boston and Newton Boundary Line. 1 - 57	22	10	9	4	02135
<b>Kelley Court,</b> Bri., Public way, from 474 Western Avenue to approximately 270 feet southeasterly.	22	5	9	4	02135	2 - 200 71 - 199	22 22	8 4	9 9	4 4	02135 02135
*Kelley Court, Chsn., Private way, from 10 Hill Street to 340 Medford Street.	2	5	1	1	02129	Kensington Park, Rox., Public way from opposite 10 Rockland Street near Sherman Street to approximately 228 feet					
Kelton Street, Bri., Public way, from 1426 Commonwealth Avenue to the Boston and Brookline Boundary Line.						northwesterly and from opposite 10 Rockland Street near Sherman Street to approximately 210 feet southeasterly.	12	3	7	10	02119
141 - 165, 148 - 178 184 - 264, 193 - 263	21 21	9 8	9 9	4 4	02134 02134	Kensington Street, Rox., Public way, from 22 Elmore Street to Martin Luther King Jr. Boulevard between Walnut Avenue and					
*Kemble Place, S.B., Private way, from 11 P Street to westerly.	6	7	2	5	02127	Washington Street. <b>Note;</b> this street, for vehicular traffic only,					
<b>Kemble Street,</b> Rox., Public way, from opposite 101 Hampden Street to Reading Street and after an interval, from Gerard Street between Farnham Street and Norfolk Avenue to 100 Magazine Street.						does not pass through to Martin Luther King Jr. Boulevard. Odd Even	11 12	2 3	7 7	10 10	02119 02119
1 - 9, 2 - 10 66 - 110, 67 - 111	8 8	3 6	7 7	10 10	02119 02119	Kenton Road, W.R., Public way, from 3458 Washington Street to approximately 451 feet southeast of Shurland.	11	7	6	2	02130
<b>Kemp Street,</b> S.B., Public way, from 690 Dorchester Avenue to Monsignor Dennis F. O'Callaghan Way.						Kenwood Street, Dor., Public way, from 16 Allston Street to 570 Washington Street.	17	6	4	7	02124
Odd Even	7 7	8 7	2 2	5 5	02127 02127	Kerna Road, W.R., Public way, from 14 Tobin Road to approximately 369 feet southwesterly.	20	15	6	6	02132
<b>Kempton Street,</b> Rox., Private way, from 44 Fenwood Road to Mission Park Drive.	10	4	8	10	02115	sourrosterry.	20	10	U	U	02132

Street	Wd	Prec	Dist	PW	D Zip	Street	Wd	Prec	Dist	PWD	Zip
<b>Kerr Place,</b> Rox., Public way, from Dewitt Drive to 63 Ruggles Street.	9	4	7	10	02120	*Kingbird Road, W.R., Private way, from American Legion Highway to Sandpiper	14	0	4	7	02124
<b>Kershaw Road,</b> W.R., Private way, from 5075 Washington Street to northwesterly.	20	3	6	6	02132	Lane. Kingsboro Park, W.R., Public way, from	14	9	4	7	02124
Kerwin Street, Dor., Public way, from 51 Bernard Street to 112 Talbot Avenue.	14	2	4	3	02124	488 Centre Street to approximately 528 feet southeasterly.	19	3	6	2	02130
Keswick Street, B.P., Public way, from 909 Beacon Street to opposite 18 Medfield Street.	21	1	8	1	02215	<b>Kingsdale Street,</b> Dor., Public way, from between 9 and 37 Standish Street to 92 Wales Street. 1 - 29, 2 - 24	14	2 7	4	3	02124
<b>Kevin Road,</b> Dor., Public way, from 78 Sumner Street to approximately 170 feet easterly.	13	6	3	3	02125	30 - 86, 31 - 89 <b>Kingsland Road,</b> W.R., Public way, from 96 Lasell Street to 840 Veterans of Foreign	14	7	4	3	02124
<b>Keyes Street Place,</b> W.R., Private way, from near 26 Rossmore Road, running parallel with Meehan Street to	11	0	(	2	02120	<ul> <li>Wars Parkway.</li> <li>Kingsley Street, Bri., Public way, from 222 North Harvard Street to 25 Travis Street.</li> </ul>	20 22	17 1	6 9	6 4	02132 02134
northeasterly. <b>Keystone Street,</b> W.R., Public way, from 43 Fairlane Road to 36 Glenhaven Road.	11	8	6	2	02130	<b>Kingston Street,</b> B.P., Public way, from opposite 27 Edinboro Street to 79 Summer Street.	3	8	2	1	02111
1 - 77, 2 - 78 82 - 138, 83 - 137	20 20	16 15	6 6	6 6	02132 02132	<b>Kinross Road,</b> Bri., Public way, from 1762 Commonwealth Avenue to 96 Sutherland	J	0	2	1	02111
<ul> <li>Kiernan Road, W.R., from 25 Furbush Road to 785 Veterans of Foreign Wars Parkway.</li> <li>Public way, from 785 Veterans of Foreign Wars Parkway to approximately 270 feet</li> </ul>						Road. <b>Kirk Street,</b> W.R., Public way, from opposite 70 Crest Street to 25 Montview Street.	21 20	13 12	9	4	02146 02132
northwest of 81 Brook Farm Road. *Private way, from the end of the public way to 25 Furbush Road.	20	17	6	6	02132	<b>Kirkwood Road,</b> Bri., Public way, from 225 Chestnut Hill Avenue to 272 Foster Street.	20	9	9	4	02132
<b>Kilby Place,</b> B.P., Public way, from 44 Kilby Street to approximately 63 feet northeasterly.	3	6	1	1	02109	<b>Kittredge Court,</b> W.R., Public way, from 196 Kittredge Street to approximately 220 feet southeasterly.	18	10	5	6	02131
<b>Kilby Street,</b> B.P., Public way, from near 100 Milk Street to 67 State Street.	3	6	1	1	02109	Kittredge Park, Rox. Note; see Alvah Kittredge Park.					
Kilmarnock Street, B.P., Public way, from 148 Brookline Avenue to 151 Park Drive. Odd Even	21 5	1 2	8 8	10 10	02215 02215	<b>Kittredge Street,</b> W.R., Public way, from 444 Beech Street to 4278 Washington Street.	18	10	5	6	02131
Kilmer Road, W.R. Note; see Joyce Kilmer Road.						*Kittredge Terrace, W.R., Private way, from 11 Kittredge Street to westerly.	18	10	5	6	02131
<b>Kilsyth Road,</b> Bri., Public way, from 16 Lanark Road to the Boston and Brookline Boundary Line. 71 - 115, 74 - 158	21	12	9	4	02146	<ul> <li>Knapp Street, B.P., Public way, from 15 Beach Street to 18 Kneeland Street.</li> <li>Note; there is a branch to Knapp Street, from 29 Knapp Street to 83 Harrison Avanue</li> </ul>	2	8	2	1	02111
123 - 161 <b>Kilsyth Terrace,</b> Bri., Public way, from 143	21	14	9	4	02146	Avenue. Kneeland Street, B.P., Public way, from	3	8	2	1	02111
Kilsyth Road to approximately 269 feet southwesterly.	21	14	9	4	02146	769 Atlantic Avenue to 702 Washington Street.	3	8	2	1	02111
<b>Kimball Street,</b> Dor., Public way, from 1358 Dorchester Avenue to 111 Freeport Street.	15	6	3	3	02122	<b>Knight Street,</b> H.P., Private way, from opposite 37 Readville Street to near 1600 River Street.	18	19	5	8	02136
<b>Kineo Street,</b> Dor., Private way, from 197 Magnolia Street to 6 Mascoma Street.	14	1	4	3	02121	<b>Knoll Street,</b> W.R., Public way, from 1420 Centre Street to 60 Walter Street.	•		-		
<b>King Square,</b> Dor., at the junction of Adams Street and Neponset Avenue.	16	1	3	7	02122	1 - 45 2 - 118, 57 - 95	20 20	4 1	5 5	6 6	02131 02131
<b>King Street,</b> Dor., Public way, from between 1688 and 1712 Dorchester Avenue						*Knowles Street, Bri., Private way, from 4 Lake Street to southwesterly.	22	8	9	4	02135
to 119 Neponset Avenue. 1 - 67, 2 - 60 62 - 134, 71 - 173	16 16	4 5	3 3	7 7	02122 02122	Knowlton Street, S.B., Public way, from 260 East Eighth Street to 25 Telegraph Street.	7	5	2	5	02127
<b>King Street,</b> Rox., Public way, from 1 Malcolm X Boulevard to 227 Roxbury Street.	9	5	7	10	02119	<b>Knox Street,</b> B.P., Public way, from 20 Church Street to approximately 133 feet southwesterly.	5	1	2	1	02116

Street	Wd Prec Dist PWD Zip				Street	Wd Prec Dist PWD			) Zip	
Kosciuszko Circle, Dor., at the junction of Columbia Road, William J. Day Boulevard and William T. Morrissey Boulevard.	13 3	3	3	02125	<b>Kovey Road,</b> H.P., Public way, from 29 Raldne Road to approximately 940 feet northeasterly and southeasterly.	18	19	5	8	02136
<b>Kovey Court,</b> H.P., Public way, from opposite 11 Kovey Road to approximately 145 feet northeasterly.	18 19	5	8	02136	<ul> <li>*Kreson Terrace, Chsn., Private way, from 18 Park Street to northwesterly.</li> <li>Kristin Court, H.P., Public way, from 6 Dodge Road to approximately 155 feet</li> </ul>	2	1	1	8	02129
					southwesterly.	18	19	5	8	02136



Street	Wd	Prec	Dist	PW	D Zip	Street	Wd	Prec	Dist	PW	D Zip
L Street, S.B., Public way, from 1662 Columbia Road to between 687 and 701 East						*Lamartine Terrace, W.R., Private way, from 269 Lamartine Street to northwesterly.	19	4	6	2	02130
Second Street. 20 - 88 35 - 81	6 6	7 5	2 2	5 5	02127 02127	Lambert Avenue, Rox., Public way, from 73 Cedar Street to Kenilworth Street at 27					
83 - 131, 92 - 170 139 - 233 172 - 244, 237 - 251	6 7 7	6 2 1	2 2 2 2	5 5 5	02127 02127 02127	Dudley Street. 1 - 45, 2 - 90 55 - 73	9 11	5 2	7 7	10 10	02119 02119
Laban Pratt Road, Dor., Public way, from 32 Boutwell Street to 76 Westglow Street.	16	7	3	7	02122	Lambert Street, Rox., Public way, from 36 Highland Street to 27 Lambert Avenue.	9	5	7	10	02119
La Fayette Avenue, B.P., Public way, from 185 Endicott Street to 138 Prince Street.	3	4	1	1	02113	Lamson Court, E.B., Public way, from 16 Lamson Street to approximately 180 feet northwesterly.	1	1	1	9	02128
La Fayette Mall, B.P., on the Boston Common, running parallel with Tremont Street, from Boylston Street to Park Street	5	3	8	1	02111	Lamson Street, E.B., Public way, from 307 Maverick Street to opposite 199 Webster Street.	1	1	1	7	02128
Lafield Street, Dor., Public way, from 334 Centre Street to 41 Dix Street.	16	4	3	7	02122	1 - 75, 2 - 26 32 - 80	1 1	1 2	1 1	9 9	02128 02128
*La Grange Place, Rox., Private way, from opposite 30 Blue Hill Avenue to northwesterly.	8	7	7	1	02119	Lanark Road, Bri., Public way, from 30 Kinross Road to the Boston and Brookline Boundary Line. 1 - 15, 2 - 14, in the Town of Brookline.					
La Grange Street, B.P., Public way, from 216 Tremont Street to 681 Washington Street.	3	8	2	1	02116	16 - 64, 19 - 85 80 - 84	21 21	12 14	9 9	4 4	02146 02146
La Grange Street, W.R., Public way, from near 4765 Washington Street to the Boston and Newton Boundary Line.	20	10	ſ	(	02132	86 - 128, 97 - 127 <b>Lancaster Street,</b> B.P., Public way, from 59 Causeway Street to near 107 Merrimac Street.	21 3	13 6	9 1	4	02146 02114
1 - 235, 2 - 198 200 - 246 237 - 397, 250 - 396 409 - 439, 410 - 442	20 20 20 20 20 20	10 5 14 5 13	6 6 6 6	6 6 6 6	02132 02132 02132 02132 02132	Landing Street, E.B., Public way, from Border Street between Maverick Street and Sumner Street to Liverpool Street between Maverick Street and Sumner Street.	1	4	1	9	02128
453 - 481, 458 - 548 487 - 643, 554 - 632 640 - 776, 651 - 913	20 20	12 17	6 6	6 6	02132 02132	Landor Road, Dor., Public way, from 1206 Blue Hill Avenue to 15 Leston Street.	1	4	4	9	02128
1100 - 1400 Lake Street, Bri., Public way, from 2193 Commonwealth Avenue to 480 Washington	20	17	6	6	02167	Lands Court, B.P., Private way, from near 227 North Street to southeasterly.	3	1	1	1	02120
Street. 1 - 219, 2 - 174 180 - 260, 223 - 261	22 22	8 10	9 9	4 4	02135 02135	Landseer Street, W.R., Public way, from 119 Bellevue Street to 2048 Centre Street.	20	14	6	6	02132
St. John's Seminary. *Lake Shore Court, Bri., Private way, from	22	8	9	4	02135	Landseer Terrace, W.R., Public way, from 104 Landseer Street to approximately 133 feet southwesterly.	20	14	6	6	02132
204 Lake Shore Road to approximately 365 feet northwesterly.	22	8	9	4	02135	Lane Park, Bri., Public way, from 249 Foster Street to 257 Foster Street.	22	8	9	4	02135
Lake Shore Road, Bri., from 150 Kenrick Street to 138 Lake Street. Public way, from 138 Lake Street to approximately 1,245 feet southwesterly.						*Lanesville Terrace, W.R., Private way, from opposite 22 Arboretum Road to 3859 Washington Street.	19	7	6	2	02131
*Private way, from the end of the public way to 150 Kenrick Street.	22	8	9	4	02135	*Langdon Place, B.P., Private way, from opposite 220 North Street to southeasterly.	3	1	1	1	02113
*Lake Shore Terrace, Bri., Private way, from 144 Lake Shore Road to approximately 260 feet southwesterly.	22	8	9	4	02135	<b>Langdon Street,</b> Rox., Public way, from opposite 457 Dudley Street to 173 Norfolk Avenue.					
*Lakeside Avenue, H.P., Private way, from 82 Sprague Street to the Boston and Dedham Boundary Line.	18	20	5	8	02136	1 - 43, 2 - 68 45 - 85, 70 - 86	8 8	5 6	7 7	3 3	02119 02119
Lakeville Road, W.R., Public way, from 30 Beaufort Road to opposite 572 Centre Street.	19	5	6	2	02130	Langford Park, Rox., Public way, from 45 Copeland Street to approximately 203 feet southeasterly.	12	4	7	10	02119
Lamartine Place, W.R., Public way, from 266 Lamartine Street to Lawndale Terrace.	19	6	6	2	02130	Langley Road, Bri., Public way, from 14 Breck Avenue to 530 Washington Street.	22	7	9	4	02135
Lamartine Street, Rox., W.R., Public way, from 270 Centre Street to 92 Green Street.	10	7	7	2	02120	Lansdowne Street, B.P., Public way, from 62 Brookline Avenue to 145 Ipswich Street.	5	2	8	10	02215
1 - 107, 2 - 206 112 - 252, 113 - 291 252 - 340, 297 - 339	10 19 19	7 4 6	7 6 6	2 2 2	02130 02130 02130	<b>Lantern Lane,</b> W.R., Public way, from opposite 234 Weld Street to approximately 275 feet northeasterly.	20	6	6	6	02131

Street	Wd	Prec	Dist	PWI	D Zip	Street	Wd	Prec	Dist	PW	D Zip
Larch Place, W.R., Public way, from 375 Hyde Park Avenue to approximately 185 feet northwesterly at the M.B.T.A. Railroad.	19	12	6	2	02131	Lawn Street, Rox., Public way, from 163 Heath Street to 251 Heath Street. 1 - 97, 2 - 110 101 - 111	10 10	6	6	10 10	02120 02120
Larch Street, Bri., Public way, from 79 Kenrick Street to 19 South Crescent Circuit. 1 - 17 2 - 82 10 - 75	22 22	10 4	9 9	4	02135	<b>Lawndale Terrace,</b> W.R., Public way, from 260 Lamartine Street to 9 Oakdale Street.	19	6	6	2	02120
2 - 82, 19 - 75 <b>Larchmont Street,</b> Dor., Public way, from 90 Greenbrier Street to 62 Waldeck Street.	22	4	9	4	02135	<b>Lawnwood Place,</b> Chsn., Public way, from 251 Main Street to approximately 222 feet northeasterly.	2	6	1	1	02129
Odd Even	17 17	2 3	4 4	3 3	02124 02124	<b>Lawrence Avenue,</b> Dor., Public way, from 320 Blue Hill Avenue to 239 Magnolia Street.	14	1	4	3	02121
Laredo Street, Dor., Public way, from 107 Devon Street to 120 Stanwood Street.	14	1	4	3	02121	<b>Lawrence Court,</b> S.B., Private way, from 107 West Third Street to southwesterly.	6	1	2	5	02127
*Lark Drive, W.R., Private way, from Hummingbird Lane to approximately 156 feet westerly.	14	9	4	7	02124	*Lawrence Place, Bri., Private way, from between 200 and 214 Market Street to southeasterly.	22	6	9	4	02135
Lark Street, S.B., Public way, from 210 Old Colony Avenue to near 10 Frederick Street and after an interval, from 179 West Eighth Street to 184 West Ninth Street.	7	5	2	5	02127	Lawrence Street, B.P., Public way, from 62 Berkeley Street to 87 Dartmouth Street. 1 - 27, 2 - 26 28 - 50, 29 - 49	5 4	1	2 2	1	02116 02116
Larkhill Road, W.R., Public way, from 287 Bellevue Street to 123 La Grange Street.	20	10	6	6	02132	<b>Lawrence Street,</b> Chsn., Public way, from Phipps Street to West School Street and after		-	_	-	
Larose Place, Bri., Public way, from 25 Monastery Road to approximately 354 feet northwesterly.	21	11	6	4	02135	an interval, from 26 Austin Street to 26 Union Street.	2	1	1	1	02129
Lasell Street, W.R., Public way, from 101 Addington Road at Bonair Street to 485						*Lawson Place, E.B., Private way, from 305 Princeton Street to southeasterly.	1	10	1	9	02128
Baker Street. Lathrop Place, B.P., Private way, from 309	20	17	6	6	02132	<b>Lawton Street,</b> H.P., Public way, from opposite 17 Colchester Street to approximately 612 feet southeasterly.	18	20	5	8	02136
<ul><li>Hanover Street to southeasterly.</li><li>Latin Road, W.R., Public way, from near 102 St. Theresa Avenue to approximately 380 feet</li></ul>	3	3	1	1	02113	<b>Lawton Terrace,</b> H.P., Public way, from 24 Lawton Street to approximately 220 feet northeasterly.	18	20	5	8	02136
northeasterly.	20	14	6	6	02132	Leahaven Road, Dor., Public way, from 23	10	20	5	0	02150
*Lattimore Court, B.P., Private way, from Kendall Street to opposite 85 Lenox Street.	9	3	7	1	02118	Meadowbank Avenue to between 260 and 280 River Street.	18	1	4	7	02126
Laurel Avenue, H.P., Private way, from 15 Trelawney Street to northeasterly.	18	6	5	8	02126	Leamington Road, Bri., Public way, from 1725 Commonwealth Avenue to 21 Wallingford Road.					
Laurel Street, Chsn., Public way, from opposite 20 Cedar Street to 31 Monument Square.	2	3	1	1	02129	1 - 9 2 - 52, 11 - 67		11 13	9 9	4 4	02135 02135
Laurel Street, Rox., Public way, from 48 Dale Street to 12 Humboldt Avenue. Odd	12	3	7	10	02119	Lebanon Street, Dor., from 30 Magnolia Street to the M.B.T.A. Railroad. Public way, from 30 Magnolia Street to near					
Even Lauriat Street, Dor., Public way, from	11	5	7	10	02119	<ul> <li>31 Alexander Street.</li> <li>*Private way, from near 26 Alexander Street to the M.B.T.A. Railroad.</li> </ul>					
opposite 49 Callender Street to 49 Woodrow Avenue.	14	10	4	7	02124	Odd Even	13 13	4 2	7 7	3 3	02125 02125
Laurie Avenue, W.R., Public way, from 104 Baker Street to 80 Caledonian Avenue.	20	16	6	6	02132	*Ledge Way, W.R., Private way, from Blue Ledge Road to East Boundary Road.	18	11	5	6	02131
Lauten Place, S.B., Private way, from 874 East Second Street to northerly.	6	7	2	5	02127	Ledgebrook Road, Dor., Public way, from 41 Meadowbank Avenue to 296 River Street.	18	1	4	7	02126
Laval Street, H.P., Public way, from 103 Arlington Street to 142 Central Avenue.	18	14	5	8	02136	<b>Ledgedale Road,</b> W.R., Public way, from 80 Buchanan Road to 127 Weld Street.	20	6	6	6	02131
Lawley Street, Dor., Public way, from opposite 12 Ericsson Street to opposite 36 Water Street at Franklin Street near Tenean	16	10	2	7	02122	Ledge Hill Road, W.R., from 250 Spring Street to Walnut Street. Public way, from 250 Spring Street to opposite 95 Laurie Avenue.					
Street. Lawn Avenue, E.B., Private way, from 19 Leverett Avenue to 20 Palermo Street.	16 1	10 12	3	7 9	02122 02128	*Private way, from 95 Laurie Avenue to Walnut Street.	20	16	6	6	02132

Street	Wd	Prec	Dist	PWI	D Zip	Street	Wd	Prec	Dist	PW	D Zip
<b>Ledgemere Road,</b> Bri., Public way, from 106 Chestnut Hill Ave. to approximately 200 feet southeasterly.	21	13	9	4	02135	Leo M. Birmingham Parkway, Bri., from North Beacon Street at 1850 Soldiers Field Road to near 530 Western Avenue. Note; this is a park road, under the care,					
Ledgewood Road, W.R., Public way, from 361 Corey Street to opposite 47 Cricket Lanen.	20	20	6	6	02132	control and custody of the D.C.R. 1 - 273, 130 - 274 2 - 120	22 22	12 5	9 9	4 4	02135 02135
Lee Street, W.R., Public way, from 95 Carolina Avenue to 96 McBride Street.	11	9	6	2	02130	*Leonard Court, Dor., Private way, from 45 Leonard Street to southeasterly.	15	8	3	3	02122
Lee Hill Road, W.R., Public way, from 675 South Street at 4155 Washington Street to approximately 269 feet northwesterly.						<b>Leonard Place,</b> S.B., Private way, from 799 East Fourth Street to southeasterly.	6	8	2	5	02127
Odd Even	19 20	11 2	5 5	2 2	02131 02131	Leonard Street, Dor., Public way, from 218 Adams Street to 57 Clayton Street. Odd	15	8	2	2	02122
Leeds Street, S.B., Public way, from 558 Dorchester Avenue to 51 Woodward Street.	7	6	2	5	02127	Even	15 15	8 6	3 3	3 3	02122
Leedsville Street, Dor., Public way, from 124 Adams Street to 1331 Dorchester Avenue.	15	9	3	3	02122	Leroy Street, Dor., Public way, from 34 Ditson Street to 430 Geneva Avenue.	15	8	3	3	02122
*Legends Way, B.P., Private way, from 80 Causeway Street to approximately 365 feet northwesterly.	3	5	8	1	02114	Leseur Road, H.P., Public way, from 281 Fairmount Avenue to approximately 175 feet southwesterly.	18	16	5	8	02136
*Legion Place, W.R., Private way, from 907 Canterbury Street to approximately 228 feet	3	5	0	1	02114	Lesher Street, W.R., Public way, from 576 South Street to 4011 Washington Street.	19	11	5	2	02131
northwest of 809 American Legion Highway. Leicester Street, Bri., Public way, from 385	18	7	5	2	02131	*Leslie Park, Rox., Private way, from 101 Walnut Avenue to northwesterly.	12	3	7	10	02119
Washington Street to approximately 613 feet northeast of 25 Arlington Street. 1 - 59, 2 - 80	22	3	9	4	02135	Leslie Street, Dor., Public way, from 356 Centre Street to 57 Dix Street. Odd	16	4	3	7	02122
63 - 125, 84 - 126	22	12	9	4	02135	Even	16	5	3	, 7	02122
Leighton Road, H.P., Public way, from 26 Alwin Street to 56 Dietz Road.	18	19	5	8	02136	*Lester Place, W.R., Private way, from 630 Centre Street to easterly.	19	6	6	2	02130
Leland Road, W.R., Public way, from a point approximately 86 feet southeast of 47 Crehore Road to the Boston and Brookline						*Lester Street, Rox., Private way, from opposite 15 Clifton Street to northeasterly.	8	6	7	3	02119
Boundary Line. *Leland Street, W.R., Private way, from 11	20	6	6	6	02167	Leston Street, Dor., Public way, from 749 Morton Street to 14 Woolson Street.	14	5	4	7	02126
Wachusett Street to approximately 194 feet northwesterly and from 10 Wachusett Street	10	7	6	2	02130	*Leterfine Terrace, Dor., Private way, from 116 Howard Avenue to southeasterly.	13	4	7	3	02125
to approximately 203 feet southeasterly. <b>Leman Place,</b> B.P., Private way, from 184 High Street to parthwarterly.	19 3	7	6	2	02130	Letitia Way, Bri., Public way, from 105 Brayton Road to 92 Nonantum Street.	22	4	9	4	02135
<ul><li>High Street to northwesterly.</li><li>*Lena Terrace, Dor., Private way, from a point approximately 155 feet southeast of 90</li></ul>	3	6	1	1	02110	Levant Street, Dor., Public way, from 324 Geneva Avenue to 31 Topliff Street. 1 - 37, 2 - 14	15	5	4	3	02122
Lorna Road to northwest of 85 West Selden Street.	18	1	4	7	02126	16 - 30 *Leverett Avenue, E.B., Private way, from	15	2	4	3	02122
Leniston Street, W.R., Public way, from 328 Beech Street to 165 Walworth Street at 266 Cornell Street.	20	9	5	6	02131	1229 Bennington Street to near 8 Lawn Avenue.	1	12	1	9	02128
Lennoco Road, W.R., Public way, from 74 Orchardhill Road to approximately 232 feet						Leverett Circle, B.P., at the junction of Charles Street, Charles River Dam, Martha Road and Nashua Street. Note; this circle, is under the care, control					
northeasterly. *Lennon Court, S.B., Private way, from	11	8	6	2	02130	and custody of the D.C.R.	3	5	8	1	02114
Columbia Road between Farragut Road and P Street to northerly.	6	9	2	5	02127	Leverett Street, E.B., Private way, from opposite 1229 Bennington Street to the M.B.T.A. Railroad.	1	12	1	9	02128
Lenox Street, B.P., Public way, from near 892 Tremont Street to 1855 Washington Street.	9	3	7	1	02118	Lewis Place, Rox., Public way, from 449 Dudley Street to approximately 177 feet	-				0.0110
Lenoxdale Avenue, Dor., Public way, from 525 Gallivan Boulevard to Hill Top Street between Granite Avenue and Myrtlebank						southwesterly. Lewis Street, B.P., Public way, from 210	8	5	7	10	02119
Avenue.	16	12	3	7	02124	Commercial Street to opposite 14 Moon Street.	3	1	1	1	02109

Street	Wd	Prec	Dist	PWI	D Zip	Street	Wd	Prec	Dist	PW	D Zip
<b>Lewis Street,</b> E.B., Public way, from 1 Marginal Street to approximately 455 feet southwesterly.	1	3	1	9	02128	*Lilac Terrace, W.R., Private way, from 115 Kittredge Street to approximately 204 feet northwesterly.	18	10	5	6	02131
Lewis Wharf, B.P., Private way, from 28 Atlantic Avenue to southeasterly.	3	1	1	1	02110	Lillian Street, E.B., Public way, from 144 Bayswater Street to 101 St. Andrew Road.	1	12	1	9	02128
Lewiston Street, H.P., Public way, from opposite 18 Frazer Street to 125 Safford Street.						Lillie Way, W.R., Private way, from 307 Veterans of Foreign Wars Parkway to northwesterly.	20	19	6	6	02167
1 - 39, 2 - 38 42 - 108, 43 - 109	18 18	8 15	5 5	8 8	02136 02136	*Lilly Street, S.B., Private way, from 191 Tudor Street to 182 West Seventh Street.	6	3	2	5	02127
*Lexington Avenue, Chsn., Private way, from 126 Bunker Hill Street to 7 Concord Avenue.	2	4	1	1	02129	<b>Lime Street,</b> B.P., Public way, from near 50 Brimmer Street to 44 River Street.	5	5	8	1	02108
*Lexington Avenue, E.B., Private way, from 37 Lexington Street to southeasterly.	1	7	1	9	02128	*Lincoln Place, Bri., Private way, from 74 Lincoln Street to northeasterly.	22	5	9	4	02135
<b>Lexington Avenue,</b> H.P., Public way, from 987 River Street to 89 Westminster Street.	18	15	5	8	02136	<b>Lincoln Place,</b> Chsn., Private way, from 25 Elm Street to northeasterly.	2	5	1	1	02129
*Lexington Place, E.B., Private way, from 53 Lexington Street to southeasterly.	1	7	1	9	02128	<b>Lincoln Plaza</b> , B.P., at the junction of Essex Street, Lincoln Street and Tufts Street.	3	8	2	1	02111
Lexington Square, E.B., at the junction of East Eagle Street, Lexington Street, Shelby Street.	1	9	1	9	02128	Lincoln Street, B.P., Public way, from Kneeland Street between Albany Street and Utica Street to 125 Summer Street at Church	2	0	2		00111
<b>Lexington Street,</b> Chsn., Public way, from opposite 113 Bunker Hill Street to 15 Monument Square and 2 Tremont Street.	2	4	1	1	02129	Green. Lincoln Street, Bri., Public way, from 259	3	8	2	1	02111
Lexington Street, E.B., from 265 Border Street to 325 East Eagle Street. Public way, from 325 East Eagle Street to 303						Cambridge Street to opposite 83 Leo M. Birmingham Parkway. 1 - 203, 2 - 130 140 - 360, 205 - 359	22 22	5 2	9 9	4 4	02135 02134
Meridian Street. *Private way, from 300 Meridian Street to 265 Border Street.						Lincoln Street, Dor., Public way, from 265 Adams Street to 1492 Dorchester Avenue.	16	1	3	7	02122
1 - 17 2 - 194, 19 - 131 135 - 317, 198 - 306	1 1 1	6 7 9	1 1 1	9 9 9	02128 02128 02128	Lincoln Street, H.P., Public way, from near 85 Harvard Street to 1093 River Street.	18	13	5	8	02136
Leyden Street, E.B., Public way, from 1144 Bennington Street to 115 Boardman Street.	1	13	1	9	02128	<b>Lincoln Triangle</b> , B.P., at the junction of Columbus Avenue and Eliot Street.	5	1	2	1	02116
Leyland Street, Dor., Public way, from Burgess Street to 11 East Cottage Street.	8	5	7	3	02120	Linda Lane, Dor., Private way, from 366 Savin Hill Avenue to southwesterly.	13	10	3	3	02125
<b>Libbey Street,</b> W.R., Public way, from opposite 14 Keith Street to 261 Vermont	0	U	,	5	02120	<b>Lindall Court,</b> B.P., Private way, from 83 Phillips Street to northerly.	5	4	8	1	02114
Street. *Liberty Drive, S.B., Private way, from	20	17	6	6	02132	*Lindall Place, B.P., Private way, from 326 Cambridge Street to southerly.	5	4	8	1	02114
Courthouse Way to Fan Pier Boulevard. Liberty Mall, B.P., from opposite 24 Beacon	6	1	2	5	02210	Lindall Street, W.R., Public way, from 44 Cummins Highway to opposite 48 Murray Hill Road.	19	13	5	2	02131
Street (the Massachusetts State House) at the Shaw Monument, passing thru the Boston Common to the La Fayette Mall.	5	3	8	1	02108	*Linden Avenue, H.P., Private way, from opposite 19 Tileston Street to southwesterly.	18	5	5	8	02126
Liberty Place, S.B., Public way, from 77 Preble Street to approximately 130 feet						*Linden Court, Dor., Private way, from 14 Linden Street to southwesterly.	15	6	3	3	02122
southeasterly. Liberty Square, B.P., at the junction of Batterymarch Street, Kilby Street and Water	7	6	2	5	02127	*Linden Road, W.R., Private way, from 2470 Centre Street to Dana Road near Walnut Road.	20	15	6	6	02132
Street. *Lieutenant Pamela Donovan Road, Bri., Private way, from opposite 170 Washington	3	6	1	1	02109	Linden Street, Bri., Public way, from 334 Cambridge Street to 1197 Commonwealth Avenue.			c		0010
Street to approximately 260 feet northeasterly.	21	11	9	4	02135	1 - 61, 2 - 62 71 - 109, 72 - 110	21 21	4 5	9 9	4 4	02134 02134
Life Street, Bri., Public way, from 77 Guest Street to 155 North Beacon Street.	22	5	9	4	02135	Linden Street, Dor., Public way, from near 79 Freeport Street to 48 Juliette Street. 1 - 19, 2 - 20	15	6	3	3	02122
Lila Road, W.R., Public way, from 19 Calvin Road to 73 Whitcomb Avenue.	19	2	6	2	02130	25 - 75, 26 - 74 From Adams Street to Juliette Street.	15 15	9 9	3 3	3 3	02122 02122 02122

Street	Wd	Prec	Dist	PWI	D Zip	Street	Wd	Prec	Dist	PW	D Zip
<b>Linden Street,</b> S.B., Public way, from opposite 502 East Fourth Street to 9 Thomas Park.	7	3	2	5	02127	<b>Liverpool Street,</b> E.B., Public way, from Central Square near 154 Meridian Street to 90 Sumner Street.	1	4	1	9	02128
Lindsay Square, B.P. Note; see John F. Lindsay Square.						<b>Livingstone Street,</b> Dor., Public way, from 1138 Blue Hill Avenue to 125 Lucerne Street.		12		-	00104
Lindsey Street, Dor., Public way, from 86 Greenbrier Street to 70 Waldeck Street.	17	2	4	3	02124	Odd Even	14 14	13 12	4 4	7 7	02124 02124
<b>Lingard Street,</b> Dor., Public way, from 32 Hartford Street to opposite 52 Magnolia Street.	13	4	7	3	02125	*Lochdale Road, W.R., Private way, from 3933 Washington Street to approximately 421 feet northwesterly at the M.B.T.A. Railroad. Odd	19	7	6	2	02131
<b>Linley Terrace,</b> S.B., Public way, from 507 East Third Street to approximately 185 feet southerly.	6	5	2	5	02127	Even Lochland Road, H.P., Public way, from 136 Milton Avenue to 24 Summit Street.	19 18	11 16	5 5	2 8	02131 02136
<b>Linnet Street,</b> W.R., Public way, from 145 Bellevue Street to 287 La Grange Street.	20	14	6	6	02132	<b>Lochstead Avenue,</b> W.R., Public way, from 515 Centre Street to 414 Jamaicaway.					
Linvale Terrace, Dor., Public way, from between 18 and 34 Gladeside Avenue to						Odd Even	19 19	3 5	6 6	2 2	02130 02130
opposite 15 Mamelon Circle. Odd Even	18 18	4 1	4 4	7 7	02126 02126	*Locke Place, S.B., Private way, from 592 East Fourth Street to northerly.	6	4	2	5	02127
Linwood Square, Rox., from 27 Linwood Street to opposite 41 Centre Street near						*Locksley Street, W.R., Private way, from 6 Parley Vale to 87 Robinwood Avenue.	19	5	6	2	02130
Highland Avenue. Public way, from 27 Linwood Street to approximately 218 feet northeasterly.						<b>Lockwood Street,</b> H.P., Public way, from 375 Huntington Avenue to 612 Metropolitan Avenue.	18	8	5	8	02136
*Private way, from the end of the public way to opposite 41 Centre Street near Highland Avenue.	9	5	7	10	02119	Locust Street, Dor., Public way, from 808 Dorchester Avenue to approximately 200 feet east of 135 Buttonwood Street and after an					
<b>Linwood Street</b> , H.P., Public way, from 58 Child Street to 1323 River Street.	18	12	5	8	02136	interval, from Von Hillern Street to approximately 195 feet easterly at the M.B.T.A. Railroad.	7	8	2	3	02125
Linwood Street, Rox., Public way, from opposite 75 Centre Street to opposite 64 Highland Street.	0	5	7	10	02110	Locust Street, H.P., Private way, from 51 Blake Street to 48 Tileston Street.				-	
Odd Even	9 11	5 1	7 7	$\begin{array}{c} 10\\ 10\end{array}$	02119 02119	Odd Even	18 18	5 6	5 5	8 8	02126 02126
Liszt Street, W.R., Public way, from 4615 Washington Street to the West Roxbury Parkway between Nikisch Avenue and						<ul> <li>Lodgehill Road, H.P., Public way, from 751 Beechmont Street to 267 West Street.</li> <li>Logan Street, Rox., Public way, from 80</li> </ul>	18	22	5	8	02136
Schubert Street. Litchfield Court, E.B., Private way, from 346	20	9	5	6	02131	Lambert Avenue to 33 Thornton Street.	9	5	7	10	02119
Sumner Street to northeasterly.	1	1	1	9	02128	Logan Way, S.B. Note; see General Lawrence J. Logan Way.					
<b>Litchfield Street,</b> Bri., Public way, from between 106 and 130 Lincoln Street to 408 Western Avenue.	22	5	9	4	02135	<b>Lomasney Way</b> , B.P., Public way, from Causeway Street at 150 Staniford Street to near 65 Martha Road.	3	5	8	1	02114
Lithgow Street, Dor., Public way, from 15 Wainwright Street to 630 Washington Street. 1 - 35, 2 - 64	17	6	4	7	02124	<b>Lombard Place,</b> B.P., Private way, from 84 Prince Street to 4 Thacher Street.	3	4	1	1	02113
43 - 61 Littledale Street, W.R., Public way, from 62	16	3	3	7	02124	<b>Lombard Street,</b> Dor., Public way, from 22 Bushnell Street to 13 Carruth Street.	16	8	3	7	02124
Dale Street to approximately 315 feet northeasterly.	18	9	5	8	02131	London Court, E.B., Private way, from 193 London Street to southeasterly.	1	6	1	9	02128
Livermore Street, Dor., from 568 Cummins Highway to Hebron Street between Currier Street and Messinger Street. Public way, from 568 Cummins Highway to approximately 100 feet northeast of 28						London Street, E.B., Public way, from 73 Bennington Street to 120 Sumner Street. 44 - 160, 45 - 161 165 - 235, 166 - 216	1 1	4 6	1 1	9 9	02128 02128
Stonecrest Road. *Private way, from the end of the public way to Hebron Street between Currier Street and						Long Avenue, Bri., Public way, from near 84 Allston Street to 1315 Commonwealth Avenue.	21	7	9	4	02134
Messinger Street. 1 - 25, 2 - 38 27 - 125 - 42 - 124	18	3	5	7	02126	Long Island, Boston Harbor.	1				
27 - 135, 42 - 124	18	21	5	7	02126	Long Island Head, Boston Harbor.	1				

Street	Wd	Prec	Dist	PW	D Zip	Street	Wd	Prec	Dist	PW	D Zip
Long Terrace, W.R., Private way, from 17 Heldun Street to southeasterly.	20	5	6	6	02132	Lotus Avenue, W.R., Private way, from 33 Lotus Street to northeasterly.	11	8	6	2	02130
<b>Long Wharf</b> , B.P., Private way, from 200 Atlantic Avenue to southeasterly.	3	1	1	1	02110	*Lotus Street, W.R., Private way, from 319 Forest Hills Street to northwest of Lotus	11	0	(	2	02120
<ul> <li>Longfellow Bridge, from Charles Street (in the City of Boston) to Main Street (in the City of Cambridge).</li> <li>Note; this bridge, is under the care, control and custody of the D.C.R.</li> </ul>	3	5	8	1	02114	Avenue. <b>Louder's Lane,</b> W.R., from 1011 Centre Street to northwesterly. Public way, from 1011 Centre Street to approximately 100 feet northwest of Calvin	11	8	6	2	02130
<ul><li>Longfellow Place, B.P., Private way, from 64 Staniford Street to northwesterly.</li><li>Note; this street, is not for public use.</li></ul>	3	5	8	1	02114	Road. *Private way, from the end of the public way to northwesterly.	19	2	6	2	02130
<b>Longfellow Street,</b> Dor., Public way, from 50 Draper Street to 74 Topliff Street.	15	7	3	3	02122	*Louis Terrace, Dor., Private way, from 382 Ashmont Street to northwesterly.	16	6	3	7	02124
Longmeadow Street, Dor., Public way, from near 28 Batchelder Street to 38 Clifton Street. Odd	8	5	7	3	02119	<b>Louisburg Square,</b> B.P., Private way, from opposite 88 Mt. Vernon Street to opposite 81 Pinckney Street.	5	3	8	1	02108
Even Longwood Avenue, Rox., Public way, from	8	6	7	3	02119	Louis D. Brown Way, Dor., Public way, from 49 Corona Street to 66 Westville Street.	15	5	4	3	02124
opposite 46 St. Alphonsus Street to the Boston and Brookline Boundary Line. 130 - 144, 135 - 139 153 - 349, 156 - 350	10 4	1 10	8	10 10	02115 02115	Louis Prang Street, Rox., Public way, from 230 Fenway to 499 Huntington Avenue. Odd Even	4 4	9 10	7 8	10 10	02115 02115
350 - 386, 351 - 385 <b>Lonsdale Street,</b> Dor., Public way, from 531 Adams Street to 1758 Dorchester Avenue.	4	10	8	10	02115	<b>Lourdes Avenue,</b> W.R., Public way, from 143 Forest Hills Street to 159 Forest Hills Street.	11	7	6	2	02130
Odd Even	16 16	6 4	3 3	7 7	02124 02124	<b>Lovejoy Wharf,</b> B.P., from opposite 239 Causeway Street to the D.C.R. Locks at the Charles River.					
Lorenzo Street, Dor., Public way, from 36 Walnut Street to opposite 11 Woodworth Street.	16	10	3	7	02122	<ul><li>Note; this Street, is under the care, control and custody of the D.C.R.</li><li>Lovell Street, E.B., Public way, from a point</li></ul>	3	4	1	1	02114
Lorette Street, W.R., from 2081 Centre Street to the M.B.T.A. Railroad. Public way, from 2081 Centre Street to opposite 15 Hillcrest Street.						approximately 300 feet southwest of Neptune Road to approximately 100 feet northeast of Neptune Road.	1	10	1	9	02128
*Private way, from 15 Hillcrest Street to the M.B.T.A. Railroad.	20	5	6	6	02132	Lovell's Island, Boston Harbor. Lovis Street, S.B., Public way, from opposite	1				
*Loring Place, H.P., Private way, from 47 Loring Street to northwesterly.	18	18	5	8	02136	188 Gold Street to opposite 197 West Fifth Street.	6	3	2	5	02127
<b>Loring Street,</b> H.P., Public way, from opposite 47 Tyler Street to 55 Williams Avenue.			_			<b>Lowell Court,</b> B.P., Private way, from Tamworth Street to southeasterly.	3	8	2	1	02116
Odd Even	18 18	18 17	5 5	8 8	02136 02136	*Lowland Place, E.B., Private way, from 103 Everett Street to southwesterly.	1	1	1	9	02128
Loring Street, S.B., Public way, from 174 West Eighth Street to 173 West Seventh Street.	6	2	2	5	02127	Lowney Lane, H.P., Note; see Irene Lowney Lane.					
<b>Lorna Road,</b> Dor., Public way, from 943 Morton Street to approximately 750 feet southwest of Lena Terrace.	18	1	4	7	02126	Lowney Way, Chsn., Public way, from 1 Bunker Hill Street to 15 Chestnut Street. Note; the portion of Lowney Way, from the junction of Adams Street and Mt. Vernon					
<b>Lorne Street</b> , W.R., Public way, from 337 Harvard Street to approximately 56 feet	14	9	4	7	02124	Street to 15 Chestnut Street, is under the care, control and custody of the M.D.O.T.	2	2	1	1	02129
northwest of Wilson Street. <b>Lorraine Street,</b> W.R., Public way, from 103 Colberg Avenue to 30 Iona Street.	20	8	4 5	6	02124	<b>Loyola Circle,</b> W.R., Public way, from 148 La Grange Street to approximately 530 feet southeasterly.	20	10	6	6	02132
<b>Lorraine Terrace,</b> Bri., Private way, from opposite 162 Kelton Street to southwesterly.	21	9	9	4	02134	Lubec Street, E.B., Public way, from 128 Gove Street to near 191 Porter Street.	1	2	1	9	02128
Lothian Road, Bri., Public way, from 146 Chiswick Road to 163 Strathmore Road.		15	9	4	02135	Lucerne Street, Dor., Public way, from 740 Morton Street to 53 Stratton Street.					
Lothrop Street, Bri., Public way, from 46 Leo M. Birmingham Parkway to 15 Portsmouth Street.	22	5	9	4	02135	1 - 127, 34 - 132 2 - 30 133 - 191, 138 - 192	14 14 14	12 10 13	4 4 4	7 7 7	02124 02124 02124

Street	Wd	Prec	Dist	PW	D Zip	Street	Wd	Prec	Dist	PW	D Zip
Ludlow Street, Chsn., Public way, from 16 Eden Street to near 25 Mead Street.	2	6	1	1	02129	Lyndeboro Street, Chsn., Public way, from opposite 14 Essex Street to opposite 11	2	6	1	1	02129
Lyall Street, W.R., Public way, from 58 Brook Farm Road to 47 Vermont Street.	20	17	6	6	02132	Middlesex Street. Lyndhurst Street, Dor., Public way, from	2	6	1	1	02129
*Lyall Terrace, W.R., Private way, from 92 Lyall Street to southwesterly.	20	17	6	6	02132	opposite 29 Allston Street to 554 Washington Street.	17	6	4	7	02124
Lydon Way, Dor. Note; see Monsignor Patrick J. Lydon Way.						Lyne Road, Bri., Public way, from opposite 95 Union Street to approximately 271 feet southwesterly.	21	13	9	4	02135
Lyford Street, Dor., Public way, from opposite 180 Stratton Street to opposite 112 Woodrow Avenue.	14	10	4	7	02124	Lynn Street, B.P., Public way, from 51 Cooper Street to 34 Thacher Street.	3	4	1	1	02113
<b>Lynde Street,</b> B.P., Public way, from 131 Cambridge Street to approximately 134 feet northerly.						*Lynnville Terrace, Dor., Private way, from opposite 202 Washington Street to the M.B.T.A. Railroad.	14	2	4	3	02121
Odd	3	6	1	1	02114	Lyon Street, Dor., Public way, from 80 Adams					
Even	3	5	8	1	02114	Street to 1287 Dorchester Avenue. Odd	15	4	3	3	02122
Lynde Street, Chsn., Public way, from Arrow						Even	15	9	3	3	02122
Street to New Rutherford Avenue between Austin Street and Rutherford Avenue.	2	1	1	1	02129						
						1					



Street	Wd	Prec	Dist	PWI	D Zip	Street	Wd	Prec	Dist	PW	D Zip
M Street, S.B., Public way, from 1730 Columbia Road to between 621 and 849 East First Street. 1 - 91, 2 - 66 72 - 160 101 - 163 166 - 232, 167 - 239	6 6 7	7 8 6 1	2 2 2 2	5 5 5 5	02127 02127 02127 02127 02127	Main Street, Chsn., Public way, from 8 City Square to the Boston and Somerville Boundary Line. 1 - 229, 2 - 258 233 - 399, 264 - 398 401 - 663, 402 - 626	2 2 2	1 6 7	1 1 1	1 1 1	02129 02129 02129
*M Street Place, S.B., Private way, from 131 M Street to westerly.	6	6	2	5	02127	Maitland Street, B.P., Public way, from near and opposite 806 Beacon Street to Overland Street at Yawkey Way.	21	1/2	8	1	02215
<b>MacDonald Street,</b> H.P., Public way, from 112 Bateman Street to 78 Hallron Street.	18	22	5	8	02136	Major Michael J. O'Connor Way, S.B., Public way, from 636 Dorchester Avenue to opposite 10 Kemp Street.					
Mackin Street, Bri., Public way, from 26 Waverly Street to 516 Western Avenue.	22	5	9	4	02135	Odd Even	7 7	8 7	2 2	5 5	02127 02127
<b>Macullar Road,</b> W.R., Public way, from 19 Ansonia Road to approximately 300 feet southeasterly.	20	16	6	6	02132	Malbert Road, Bri., from 461 Washington Street to approximately 114 feet southwest of 11 Egan Way.					
Madeline Street, Bri., Public way, from 148 Faneuil Street to 19 Harriet Street. 1 - 49, 2 - 36 40 - 50	22 22	12 11	9 9	4	02135 02135	Public way, from 461 Washington Street to opposite 11 Egan Way. *Private way, from 11 Egan Way to approximately 114 feet southwesterly.	22	10	9	4	02135
*Madison Street, H.P., Private way, from 1502 Hyde Park Avenue to the Neponset	10	10	_	0	00107	Malcolm Road, W.R., Public way, from 76 Whitcomb Avenue to 143 Whitcomb Avenue.	19	2	6	2	02130
River Reservation. <b>Madison Park Court,</b> Rox., Private way, from Dewitt Drive to Shawmut Avenue between	18	18	5	8	02136	Malcolm X Boulevard, Rox., Public way, from 1350 Tremont Street to 2387 Washington Street	12	5	7	10	02120
Marvin Street and Vernon Street. <b>Maffa Way</b> , Chsn., Public way, from near 33 Cambridge Street to the Boston and	9	5	7	10	02120	Malden Street, B.P., Public way, from 519 Albany Street to 618 Harrison Avenue at Wareham Street.	8	1	2	1	02118
Somerville Boundary Line. <b>Magazine Street,</b> Rox., Public way, from opposite 409 Dudley Street to 1003	2	7	1	1	02129	Malia Terrace, Bri., Public way, from 330 Reservoir Road to the Boston and Newton Boundary Line.	21	16	9	4	02167
Massachusetts Avenue. 1 - 55 2 - 24 30 - 68	8 8 8	5 7 3	7 7 7		02119 02119 02119	<b>Mallard Avenue,</b> Dor., Public way, from near 145 Millet Street near Talbot Avenue to 18 New England Avenue.	17	5	4	7	02124
57 - 149, 70 - 150 <b>Magdala Street,</b> Dor., Public way, from 352	8	6	7	1/10	02119	Mallet Street, Dor., Public way, from 555 Adams Street to 50 Florida Street.	16	6	3	7	02124
Gallivan Boulevard to 9 Van Winkle Street. Magee Street, H.P., Public way, from 154	16	11	3	7	02124	Mallon Road, Dor., Public way, from 32 Bowdoin Avenue to 91 Rosseter Street.	14	4	4	3	02121
Austin Street to 7 Lodgehill Road. *Magnolia Place, Dor., Private way, from 171	18	22	5	8	02136	Malta Street, Dor., Public way, from between 73 and 89 Edgewater Drive to 614 River	19	4	4	0	02126
Magnolia Street to northwesterly. Magnolia Square, Dor., Public way, from 111	13	4	7	3	02125	Street. Malvern Street, Bri., Public way, from	18	4	4	8	02120
Magnolia Street to approximately 270 feet northwesterly.	13	4	7	3	02125	opposite 74 Ashford Street to 1 Brighton Avenue at Commonwealth Avenue. 1 - 53, 2 - 24 30 - 54	21 21	3	9 9	4 4	02134 02134
<b>Magnolia Street,</b> Dor., Public way, from Dudley Street between Alexander Street and Folsom Street to opposite 141 Intervale Street.						Malverna Road, W.R., Public way, from 18 Ethel Street to 149 Metropolitan Avenue.		10	5	6	02131
1 - 39, 2 - 28 30 - 188, 43 - 187 190 - 270, 191 - 275	13 13 14	2 4 1	7 7 4	3 3 3	02125 02125 02121	Mamelon Circle, Dor., Public way, from 383 River Street to 397 River Street.	18	4	4	7	02126
Mahler Road, W.R., Public way, from 3947 Washington Street to approximately 441 feet	19	11	5	6	02131	Manchester Street, Dor., Public way, from opposite 44 Standard Street to 71 Temple Street. 1 - 233, 2 - 198	17	14	2	7	02126
northwesterly at the M.B.T.A. Railroad <b>Mahoney Square,</b> B.P., at the junction of Atlantia Avenue and Elect Street			5	6		236 - 256, 237 - 257	17 18	14 1	3 4	7 7	02126 02126
Atlantic Avenue and Fleet Street. <b>Maida Terrace,</b> H.P., Public way, from 968	3	1	1	1	02113						
River Street to approximately 200 feet southwesterly.	18	15	5	8	02136						

Street to 24 Norton Street.2127710Private way, from opposite 24 Norton Street to near 11 Bunker Street.18205802136141277100Odd Even18205802136141277100Manion Road, H.P., Public way, from 65 Safford Street to 140 Westminster Street.1885802136150260, 16325920206660Manley Street, Dor., Public way, from opposite 10 Newkirk Street to 34 Victory Road.1623702122186600Mann Street, W.R., Private way, from Street.162370212218660Manning Street, W.R., Public way, from Street.2036602132*Maple Leaf Drive, H.P., Private way, from 88 Turtle Pond Parkway to approximately 700 feet southwesterly.1819580Manor Street, Dor., Public way, from 24 Rosselerin Road to 42 Westglow Street.1673702122Mapleton Street, W.R., Public way, from between 294 and 310 Market Street to 44 Murdock Street.223940Mansen Court, H.P., Public way, from 10 Kovey Road to approximately 1851673702122Maplewood Street, W.R., Public way, from between 294 and 310 Market Street to 4422394	02121 02121 02132 02132
near 11 Bunker Street, Odd       18       20       5       8       02136         Even       18       19       5       8       02136       1 - 159, 2 - 142       20       18       6       6         Manion Road, H.P., Public way, from opposite 10 Newkirk Street to 140 Westminster Street.       18       8       5       8       02136       10 - 260, 163 - 259       20       20       6       6         Manion Road, H.P., Public way, from opposite 10 Newkirk Street to 34 Victory Road.       16       2       3       7       02122       Maple Street Footway, W.R., Public way, from 119 Maple Street to 630 Veterans of Foreign Wars Parkway.       20       20       6       6       6         *Mann Street, W.R., Private way, from 71 Running Brook Road to 5080 Washington Street.       16       2       3       7       02122       *Maple Icar Drive, H.P., Private way, from 119 Maple Street to 27 Mt. Calvary Road.       18       7       5       2       02131         Manor Street, Dor, Public way, from 16 Gilman Street, Dor, Public way, from 12       18       7       5       2       02131         Manee Street, Dor, Public way, from 10 Kovey Road to approximately 185 feet northwesterly.       18       19       5       8       02136         Masen Court, H.P., Public way, from 10 Kovey Road to approximately 185 feet north	
Safford Street to 140 Westminster Street.1885802136Maple Street Footway, W.R., Public way, from 245 Maple Street to 630 Veterans of Foreign Wars Parkway.20202066Manley Street, Dor, Public way, Road.1623702122*Maple Street W.R., Private way, from 119 Maple Street to 27 Mt. Calvary Road.2036602132Manney Street, W.R., Public way, from 5treet.2036602132*Maple Leaf Drive, H.P., Private way, from 88 Turtle Pond Parkway to approximately 700 feet southwesterly.18195802136Manney Street, Dor, Public way, from 24 Rosselerin Road to 42 Westglow Street.1875202131Maple torset, Bri., Public way, from between 294 and 310 Market Street to 44 Murdock Street.18195802136Mansen Court, H.P., Public way, from 10 Kovey Road to approximately 185 feet northwesterly.18195802136Mansen Court, H.P., Oublic way, from Lowey Road to approximately 185 feet northwesterly.18195802136Mansen Court, H.P., Public way, from Lowey Road to approximately 185 feet northwesterly.18195802136Maney Street, P.18195802136Maple wood Street, W.R., Public way, from 225 St. Theresa Avenue to 4873 Washington Street.201066	
Road.1623702122*Maple Terrace, W.R., Private way, from 119 Maple Street to approximately 326 feet northeasterly.*Mann Street, W.R., Private way, from 71 Running Brook Road to 5080 Washington Street.2036602132Manning Street, W.R., Public way, from 16 Gilman Street to 27 Mt. Calvary Road.1875202131Manor Street, Dor., Public way, from 24 Rosselerin Road to 42 Westglow Street.1875202131Mansen Court, H.P., Public way, from Kovey Road to approximately 185 feet northwesterly.18195802136Mansen Court, H.P., Public way, from Kovey Road to approximately 185 feet northwesterly.18195802136Mansen Court, H.P., Public way, from Kovey Road to approximately 185 feet northwesterly.18195802136Mansen Court, H.P., Public way, from Kovey Road to approximately 185 feet northwesterly.18195802136Mansen Court, H.P., Public way, from Kovey Road to approximately 185 feet northwesterly.18195802136	02132
Running Brook Road to 5080 Washington Street.2036602132*Maple Leaf Drive, H.P., Private way, from 88 Turtle Pond Parkway to approximately 700 feet southwesterly.181958Manor Street, Dor., Public way, from 24 Rosselerin Road to 42 Westglow Street.1875202131Mansen Court, H.P., Public way, from 10 Kovey Road to approximately 185 feet northwesterly.18195802136Mansen Court, H.P., Public way, from 10 Kovey Road to approximately 185 feet northwesterly.18195802136Mansen Court, H.P., Public way, from 10 Kovey Road to approximately 185 feet northwesterly.18195802136Mansen Court, H.P., Public way, from 10 Kovey Road to approximately 185 feet northwesterly.18195802136Mansen Court, H.P., Public way, from 10 Kovey Road to approximately 185 feet northwesterly.18195802136	02132
Gilman Street to 27 Mt. Calvary Road.1875202131Manor Street, Dor., Public way, from 24 Rosselerin Road to 42 Westglow Street.1673702122Mansen Court, H.P., Public way, from 10 Kovey Road to approximately 185 feet northwesterly.18195802136Mansen Court, H.P., Public way, from 10 Kovey Road to approximately 185 feet northwesterly.18195802136	
Rosselerin Road to 42 Westglow Štreet.       16       7       3       7       02122       Murdock Street.       22       3       9       4       0         Mansen Court, H.P., Public way, from 10 Kovey Road to approximately 185 feet northwesterly.       18       19       5       8       02136       Maplewood Street, W.R., Public way, from 225 St. Theresa Avenue to 4873 Washington Street.       20       10       6       6	02136
Kovey Road to approximately 185 feet northwesterly.225 St. Theresa Avenue to 4873 Washington Street.20 10 6 6	02135
Mansfield Street, Bri., Public way, from 76 Marbury Terrace. Rox., Public way, from	02132
Easton Street to near 350 Lincoln Street.       175 Amory Street to approximately 341 feet         1 - 41, 2 - 48       22       2       9       402134         45 - 57, 52 - 58       22       1       9       402134	02130
*Mansur Street, H.P., W.R., Private way, from near 115 Grew Avenue to 340 Metropolitan Avenue.Marcella Street, Rox., Public way, from opposite 153 Centre Street to 2849 Washington Street.11 2 7 10	02119
Manthorne Road, W.R., Public way, from         1739 Centre Street to 530 Veterans of Foreign         March Avenue, W.R., Public way, from 30	02119 02132
$\begin{array}{cccccccccccccccccccccccccccccccccccc$	02132
Walton Terrace, Dil., Fublic way, non 50	02132
Brainerd Road to the Boston and Brookline Boundary Line.21 5 9 4 02134Marcy Road, Dor., Public way, from 565 River Street to approximately 335 feet northerly.18 4 4 8	02126
51 Park Street to approximately 410 feet southeasterly. 16 2 3 7 02122 Marden Avenue, Dor., Public way, from opposite 50 Willowwood Street to	02124
opposite 77 Maple Street to southeasterly. 12 7 7 10 02121 Margaret Street, B.P., Public way, from Margaret Street, B.P., Public way, from	02124
Maple Lane, w.K., Thvac way, from 20 Maple Street to northeasterly. 20 18 6 6 02132 *Margaretta Drive, H.P., Private way, from	02115
16 Pine Street.         Public way, from near 16 Pine Street to 9         Johnny Court.    18 18 5 8 0	02136
Street. 3 8 2 1 02111 Marginal Road, B.P., Public way, from 152 Arlington Street to 249 Harrison Avenue 3 8 2 1	02111
Seaverns Avenue to southwesterly. 19 6 6 2 02130	
*Maple Road, W.R., Private way, from 2484 Centre Street to 9 Dana Road. 20 15 6 6 02132	
Maple Street, H.P., Public way, from 1220River Street to Walnut Street belowFairmount Avenue.18185802136	

Street	Wd	Prec	Dist	PWI	) Zip	Street	Wd	Prec	Dist	PW	D Zip
<b>Marginal Street</b> , E.B., from Lewis Street to approximately 470 feet southeast of 56 Jeffries Street.						Market Street, Bri., Public way, from 100 Leo M. Birmingham Parkway to 365 Washington Street					
Public way, from Lewis Street to approximately 380 feet southeasterly and after an interval, from near 9 Orleans Street to approximately 137 feet southeast of Ruth Street and after an interval, from a point						124 - 170 125 - 359 190 - 274 276 - 422, 363 - 439	22 22 22 22 22	5 12 6 3	9 9 9 9	4 4 4 4	02135 02135 02135 02135
approximately 250 feet northwest of 56 Jeffries Street to approximately 470 feet southeast of 56 Jeffries Street.						Marksdale Street, Rox., Public way, from 91 Harrishof Street to 171 Townsend Street.	12	2	7	10	02119
Private way, from a point approximately 137 feet southeast of Ruth Street to a point approximately 250 feet northwest of 56 Jeffries Street. 1 - 119, 2 - 118	1	3	1	9	02128	Marlborough Street, B.P., Rox., Public way, from 6 Arlington Street to 10 Charlesgate East. 1 - 99, 2 - 100 101 - 199, 102 - 198 200 - 324, 201 - 325	5 5 5	6 7 8	8 8 8	1 1 1	02116 02116 02116
120 - 338, 121 - 337	1	1	1	9	02128	334 - 470, 335 - 469	5	8 9			02110
<b>Margo Road,</b> Bri., Public way, from opposite 53 Brayton Road to the Boston and Newton Boundary Line.	22	4	9	4	02135	Marlin Road, W.R., from 360 Corey Street to Seymour Road. Public way, from 360 Corey Street to					
Maria Lane, W.R., Public way, from 146 Roslindale Avenue to approximately 490 feet southeasterly.	20	9	5	6	02131	approximately 333 feet southwesterly. Private way, from the end of the public way to Seymour Road.	20	17	6	6	02132
Marie Street, Dor., Public way, from 42 Mt. Ida Road to opposite 54 Percival Street.	15	9	3	3	02122	*Marlin Way, Dor., Private way, from 20 Fenton Street to 21 Orchardfield Street.	15	6	3	3	02122
*Marina Park Drive, S.B., Private way, from Bond Drive to near 60 Northern Avenue.	6	1	2	5	02210	*Marlou Terrace, W.R., Private way, from 307 Lamartine Street to northwesterly.	19	6	6	2	02130
Marine Road, S.B., Public way, from opposite 1520 Columbia Road near 208 I Street to						Marlowe Street, Dor., Public way, from 239 Park Street to 12 Vinson Street.	16	1	3	7	02124
1756 Columbia Road. 1 - 161, 102 - 188 2 - 96	7 7	1 2	2 2	5 5	02127 02127	Marmion Street, W.R., Public way, from 33 Cornwall Street to 8 Germania Street.	11	6	6	2	02130
Marion Court, E.B., Private way, from 197 Marion Street to southwesterly.	1	5	1	9	02128	Marotta Way, S.B. Note; see Orton-Marotta Way.					
Marion Place, E.B., Public way, from 43 Marion Street to approximately 164 feet		_				Marr Bridge, Dor. Note; see John T. Marr Bridge.					
southwesterly. Marion Street, E.B., Public way, from	1	7	1	6	02128	Marsh Lane, B.P., Public way, from Creek Square to 35 Union Street.	3	6	1	1	02108
between 220 and 236 Bremen Street to 417 Meridian Street.	1	Q	1	6	02128	<b>Marsh Street,</b> Dor., Public way, from 639 Gallivan Boulevard to Hallet-Davis Street.	16	12	3	7	02124
1 - 25, 2 - 30 27 - 111, 34 - 114 113 - 189, 116 - 188	1 1	7 6	1 1	6 6	02128 02128	*Marshall Block, Chsn., Private way, from 50 Chappie Street to northwesterly.	2	7	1	1	02129
191 - 255, 192 - 258 Marion Street, H.P., Private way, from 8	1	5	1	6	02128	Marshall Place, Chsn., Private way, from 40 Chappie Street to northwesterly.	2	7	1	1	02129
Ernest Avenue to the Boston and Dedham Boundary Line.	18	20	6	8	02136	Marshall Street, B.P., Public way, from 149 Hanover Street to 41 Union Street.	3	6	1	1	02108
*Marion Street, W.R., Private way, from 200 Florence Street to near 19 Harrison Street.	19	13	5	2	02131	Marshall Street, W.R., Private way, from 97 Spring Street to northwesterly.	20	5	6	6	02132
Mariposa Street, H.P., Public way, from 94 Blake Street to 114 Wood Avenue.	18	6	5	8	02126	Marshfield Street, Dor., Rox., Public way, from 28 Clifton Street to 279 Norfolk Avenue.	8	6	7	3	02119
Mark Street, Rox., Public way, from 124 Day Street to approximately 204 feet southeasterly.	10	9	6	10	02130	*Marston Street, H.P., Private way, from 175 Austin Street to the M.B.T.A. Railroad.	18	22	5	8	02136
Market Square, Bri., at the junction of Market Street and Washington Street.	22	3	9	4	02135	Martha Road, B.P., Public way, from Charles Street at Leverett Circle to Lomasney Way.	3	5	8	1	02114
Market Street, B.P., Public way, from 48 Canal Street to near 155 Friend Street.	3	6	1	1	02114	*Martha Williams Way, Rox., Private way, from 35 Edgewood Street to approximately 314 feet southeasterly.	12	4	7	10	02119
						Martin Street, W.R., Public way, from 157 La Grange Street to 355 Park Street.	20	10	6	6	02132

Street	Wd	Prec	Dist	PW	D Zip	Street	Wd	Prec	Dist	PW	D Zip
*Martin Luther Road, W.R., Private way, from Baker Street between Veterans of Foreign Wars Parkway (in the City of Boston) and Spiers Road (in the Town of Newton) to Gethsemane Cemetery.	20	17	6	6	02132	Massachusetts Avenue, B.P., Dor., Rox., Public way, from between 704 and 716 Columbia Road at Edward Everett Square to Harvard Bridge at the Charles River. Note; the portion of Massachusetts Avenue,					
Martin Luther King Jr. Boulevard, Rox., Public way, from 401 Warren Street to opposite 2805 Washington Street.	11	2	7	10	02119	from Boylston Street to Newbury Street, is under the care, control and custody of the M.D.O.T. 1 - 61, 2 - 128	5	9	8		02115
1 - 167 169 - 300	11 12	2 5	7 7	$10 \\ 10$	02119	83 - 127 134 - 152, 135 - 199	5 4	10 6	8 8	1/10 1/10	02115 02115
*Martinwood Road, W.R., Private way, from 28 Asticou Road to 316 South Street.	19	7	6	2	02130	156 - 284, 201 - 221 225 - 295 290 - 378	4 4 4	5 7 5	7 8 7	1/10 1/10	02115
Marvin Street, Rox., Public way, from Shawmut Avenue between Malcolm X Boulevard and Vernon Street to 2315 Washington Street.	9	5	7	10	02119	299 - 367 390 - 400 391 - 635 402 - 630	4 9 9 9	8 2 3 2	7 7 7 7	1/10 1/10 1/10 1/10	02115 02115 02115 02118
Maryanna Road, W.R., Private way, from 27 Grew Avenue to southwesterly.	18	9	5	8	02131	648 - 840, 649 - 841 842 - 1086, 851 - 1085 1087 - 1097	8 8 7	2 6 9	2	1/3/10 3	02118 02118 02118
Mary Boyle Way, S.B., Public way, from General Jozef Pilsudski Way to Joseph Agri Street.	7	6	2	5	02127	1088 - 1180 1101 - 1309, 1182 - 1310	7 7	8 9	2 2	3 3	02125 02125
Maryknoll Street, Dor., Public way, from 233 Manchester Street to between 1061 and 1082 Morton Street.		-				Massachusetts Turnpike, B.P., Bri., from near 75 Kneeland Street to the Boston and Brookline Boundary Line and after an interval, from the Boston and Brookline Boundary Line to the Boston and Newton					
Odd Even Maryknoll Terrace, Dor., Public way, from 27	18 17	1 14	4 3	7 7	02126 02126	Boundary Line. Note; this turnpike, is under the care, control and custody of the M.D.O.T.					
Maryknoll Street to approximately 180 feet northwesterly.	18	1	4	7	02126	Massasoit Street, H.P., Public way, from 706 River Street to the Neponset River					
Maryland Street, Dor., Public way, from near 34 Bay Street to between 77 and 87 Savin Hill Avenue.						Reservation. Matchett Street, Bri., from 20 Bellamy Street	18	5	5	8	02126
Odd Even	15 13	6 10	3 3	3 3	02125 02125	to 687 Washington Street. Public way, from 687 Washington Street to 95 Perthshire Road.					
Mascoma Street, Dor., Public way, from 76 Lawrence Avenue to 209 Quincy Street. 2 - 20, 15 - 21	14	1	4	3	02121	*Private way, from 95 Perthshire Road to 20 Bellamy Street.	22	13	9	4	02135
5 - 9	13	1	7	3	02121	*Mather Court, Dor., Private way, from 56 Mather Street to opposite 42 Sharp Street.	17	6	4	7	02124
Mascot Street, Dor., Public way, from opposite 15 Mountain Avenue to 339 Norfolk Street.	14	13	4	7	02124	Mather Street, Dor., Public way, from 29 Allston Street to 1635 Dorchester Avenue. 1 - 11, 2 - 36	16	3	3	7	02124
*Mason Court, Chsn., Private way, from 63 Sullivan Street to southeasterly.	2	5	1	1	02120	15 - 59, 38 - 60	17	6	4	7	02124
Mason Street, B.P., Public way, from Avery Street near Tremont Street to 30 West Street.	2	8	2	1	02129 02111	Matignon Road, Dor., Public way, from 47 Manor Street to 131 Train Street.	16	7	3	7	02122
Mason Street, H.P., Public way, from 1484 Hyde Park Avenue to the Neponset River						Mattakeeset Street, H.P., Public way, from between 99 and 123 Edgewater Drive to 644 River Street.		_	_		
Reservation.	18	18	5	8	02136	Odd Even	18 18	5 4	5 4	8 8	02126 02126
						Mattapan Square, Dor., at the junction of Blue Hill Avenue, Cummins Highway and River Street.	18	1/4/21	4/5	7/8	02126
						Mattapan Street, Dor., Public way, from 205 Almont Street to 1387 Blue Hill Avenue.	18	3	5	7	02126
						*Matthew Street, Dor., Private way, from opposite 278 Norfolk Street to northeasterly.	17	7	4	7	02124
						Matthews Street, B.P., Public way, from 209 Congress Street to between 100 and 150 Federal Street.	3	6	1	1	02110

Street	Wd	Prec	Dist	PWI	) Zip	Street	Wd	Prec	Dist	PW	D Zip
<b>Maurice J. Tobin Bridge,</b> Chsn., Chelsea, from Chelsea Street near Henley Street (in the City of Boston) over the Mystic River to Fourth Street (in the City of Chelsea).	2	2	1	1	02129	<b>McCraw Street,</b> W.R., Public way, from 329 Belgrade Avenue to approximately 125 feet northerly at the M.B.T.A. Railroad.	20	8	5	6	02131
Maverick Square, E.B., Public way, from between 127 and 147 Maverick Street to between 190 and 202 Sumner Street.	1	3	1	9	02129	McCraw Street Footway, W.R., Public way, from opposite 87 Guernsey Street to 2 McCraw Street.	20	8	5	6	02131
<b>Maverick Street,</b> E.B., Public way, from opposite 40 New Street to approximately 387	1	3	1	9	02128	*McDonald Avenue, Bri., Private way, from 305 Everett Street to opposite 15 Speedway Avenue.	22	1	9	4	02134
feet southeast of 2 Jeffries Street. 1 - 25, 2 - 118 41 - 177, 140 - 180 181 - 305, 184 - 306	1 1 1	4 3 2	1 1 1	9 9 9	02128 02128 02128	<ul> <li>*McDonough Court, H.P., Private way, from 87 Readville Street to northwesterly.</li> <li>McDonough Way, S.B.</li> </ul>	18	20	5	8	02136
307 - 409, 312 - 410 <b>Maxfield Street,</b> W.R., Public way, from 97 Polloung Street to 333 Le Grange Street	1 20	1 14	1	9	02128 02132	Note; see Colonel Michael J. McDonough Way.					
<ul><li>Bellevue Street to 333 La Grange Street.</li><li>Maxwell Street, Dor., Public way, from 93 Milton Avenue to 60 Nelson Street.</li></ul>	17	14	7	6 7	02132	McGovern Footbridge, Dor. Note; see Reverend James L. McGovern Footbridge.					
<b>May Street,</b> W.R., Public way, from 917 Centre Street to opposite 257 Pond Street.	19	2	6	2	02130	McGreevey Way, Rox., Public way, from 629 Parker Street to approximately 296 feet northwest of 21A Cornelia Street.					
Maybrook Street, Dor., Public way, from 132 Glenway Street to 83 Greenwood Street.	14	2	4	3	02121	Odd Even	10 10	1 2	8 8	10 10	02120 02120
Maybury Street, Rox., Public way, from 22 Holborn Street to 35 Quincy Street.	12	6	7	3	02121	McKay Place, E.B., Public way, from 212 Maverick Street to approximately 126 feet northeasterly.	1	2	1	9	02128
Mayfair Street, Rox., Public way, from opposite 45 Elmore Street to near 165 Martin Luther King Jr. Boulevard. Note; the portion of Mayfair Street at Martin						*McKenna Terrace, W.R., Private way, from 1940 Centre Street to the M.B.T.A. Railroad.	20	12	6	6	02132
Luther King Jr. Boulevard, is a set of stairs. <b>Mayfield Street,</b> Dor., Public way, from 40	12	3	7	10	02119	McKinley Square, B.P., Public square, the open space around the Custom House between 74 Central Street and 175 State					
Bakersfield Street to 1011 Dorchester Avenue. 1 - 41, 2 - 40	13	8	3	3	02125	Street. <b>McKone Street,</b> Dor., Public way, from 280 Neponset Avenue to 961 William T.	3	6	1	1	02109
64 - 80, 65 - 81 Mayhew Street, Dor., Public way, from 230	13	6	3	3	02125	Morrissey Boulevard. McLellan Street, Dor., Public way, from 682	16	10	3	7	02122
Boston Street to 70 Roseclair Street. <b>Maynard Street,</b> W.R., Public way, from 40 Dale Street to 402 Poplar Street.	7 18	9 9	2	3	02125 02131	Blue Hill Avenue to 27 Bradshaw Street. Odd Even	14 14	7 6	4 4	3 3	02121 02121
*Maywood Park, Rox., Private way, from 18 Maywood Street to northeasterly.	12	4	7	10	02119	McManus Court, Chsn., Private way, from 28 St. Martin Street to northwesterly.	2	7	1	1	02129
Maywood Street, Rox., Public way, from 249 Blue Hill Avenue to 368 Warren Street. Odd	12	6	7	10	02119	*McNulty Court, Chsn., Private way, from 118 Medford Street to O'Reilly Way between Monument Street and Tufts Street.	2	2	1	1	02129
Even <b>*Maywood Terrace,</b> Rox., Private way, from 12 Maywood Stratt to anythmetable	12 12	4	7	10	02119 02119	*Meacham Street, H.P., Private way, from American Legion Highway near Clare Avenue to southeast of 130 Bradlee Street.	18	0	5	0	02126
<ul><li>13 Maywood Street to southwesterly.</li><li>McArdle Bridge, E.B., Chelsea.</li><li>Note; see Andrew P. McArdle Bridge.</li></ul>	12	6	7	10	02119	*Mead Street, Bri., Private way, from 86 Raymond Street to northeasterly.	22	8	5 9	8	02136 02134
McBride Street, W.R., Public way, from 114 South Street to opposite 3520 Washington						Mead Street, Chsn., Public way, from 332 Bunker Hill Street to opposite 364 Main		2	,	•	02151
Street. 1 - 129 2 - 128 130 - 174, 130 - 175	11 11 11	10 9 8	6 6 6	2 2 2	02130 02130 02130	Street. Note; there is a portion of Mead Street, betweet Bunker Hill Street and Russell Street, that is a stairway.	2	6	1	1	02120
McClellan Highway, E.B. Note; see William F. McClellan Highway.						1 - 39, 2 - 58 41 - 61	2 2	6 5	1	1	02129 02129
McCormick Square, E.B., at the junction of Jeffries Street, Sumner Street and Webster						Mead Street Court, Chsn., Private way, from opposite 25 Mead Street to northwesterly.	2	6	1	1	02129
Street.	1	1	1	9	02128	Meadow Road, H.P., Public way, from 277 Neponset Valley Parkway to approximately 1,800 feet southwesterly.	18	20	5	8	02136

Street	Wd	Prec	Dist	PW	D Zip	Street	Wd	Prec	Dist	PW	D Zip
Meadowbank Avenue, Dor., from 240 River Street to southwesterly. Public way, from 240 River Street to approximately 27 feet southwest of 19						Melton Road, Bri., Public way, from opposite 48 Blenford Road and 4 Nottinghill Road to 57 Wallingford Road.	21	13	9	4	02135
*Private way, from the end of the public way to southwesterly.	18	1	4	7	02126	Melville Avenue, Dor., Public way, from 1607 Dorchester Avenue to 510 Washington Street. 1 - 107 2 - 114	17 17	6 3	4 4	7 7	02124 02124
Meadowview Road, H.P., Public way, from 59 Stanbro Street to approximately 250 feet southwest of 75 Millstone Road.	18	20	5	8	02136	115 - 131 118 - 128	16 16	3 1	3 3	7 7	02124 02124
Mechanic Street, B.P., Private way, from 221 Hanover Street to southeasterly.	3	3	1	1	02113	Melville Lane, Dor., Public way, from 1 Melville Avenue to approximately 167 feet southeasterly.	17	6	4	7	02124
Medallion Avenue, S.B., Public way, from Iron Street to West First Street between A Street and B Street.	6	1	2	5	02210	Melvin Avenue, Bri., Public way, from 301 Allston Street to 1546 Commonwealth Avenue.	21	10	9	4	02146
Medfield Street, B.P., Public way, from 452 Park Drive to 134 St. Mary's Street.	21	1	8	10	02215	Melvinside Terrace, Dor., from 1129 Dorchester Avenue to 100 Pleasant Street. Public way, from 1129 Dorchester Avenue to					
<b>Medford Street,</b> B.P., Public way, from 239 Causeway Street to 92 North Washington Street.	3	4	1	1	02114	22 Deer Street. *Private way, from opposite 22 Deer Street to 100 Pleasant Street.	15	4	3	3	02125
Medford Street, Chsn., Public way, from Chelsea Street between Thirteenth Street and Vine Street to 525 Main Street and near 443 Bunker Hill Street.						Memorial Circle, Rox., at the junction of Fenway, Westland Avenue and the Westland Avenue entrance to the Back Bay Fens. Note; this circle, is under the care, control					
1 - 281, 2 - 146 152 - 266	2 2	2 4	1 1	1 1	02129 02129	and custody of D.C.R.	4	7	8	10	02115
270 - 420 283 - 565, 424 - 566	2 2	5 7	1 1	1 1	02129 02129	Mendell Way, W.R., Public way, from 31 Dalrymple Street to 142 School Street.	11	4	6	2	02130
Medway Street, Dor., Public way, from 1190 Adams Street to 6 Ventura Street.	17	13	3	7	02124	Mendelssohn Street, W.R., from between 4555 and 4577 Washington Street to					
*Meehan Place, W.R., Private way, from 173 Green Street to southwesterly.	11	7	6	2	02130	northwest of 11 Nikisch Avenue. Public way, from between 4555 and 4577 Washington Street to opposite 11 Nikisch Avenue.					
Meehan Street, W.R., Public way, from 16 Rossmore Road to Williams Street at the rear of 3492 Washington Street.	11	8	6	2	02130	*Private way, from opposite 11 Nikisch Avenue to northwesterly.	20	9	5	6	02131
Melba Way, H.P., Public way, from 98 Safford Street to 52 Tacoma Street.	18	8	5	8	02136	Mendum Street, W.R., Public way, from opposite 57 Fairview Street to 129 Walter Street.	20	4	5	6	02131
<ul><li>Melbourne Street, Dor., Public way, from 147 Centre Street to 112 Welles Avenue.</li><li>Melcher Street, S.B., Public way, from</li></ul>	16	3	3	7	02124	Menlo Street, Bri., Public way, from 23 Henshaw Street to opposite 19 Sparhawk	22	2	9	4	02125
opposite 319 A Street to 253 Summer Street.	6	1	2	5	02210	Street. Menton Street, Dor., Public way, from 48	22	3	9	4	02135
Mellen Street, Dor., Public way, from opposite 11 Montague Street to 32 Ocean Street.	17	9	4	7	02124	Groveland Street to 25 Standard Street. *Mercedes View Street, W.R., Private way,	18	1	4	7	02126
*Mellish Road, Dor., Private way, from 1044 Adams Street to southeasterly. North side.	16	11	3	7	02124	from Beechland Circle to Beram Avenue. Mercer Street, H.P., Public way, from 41	18	11	5	6	02131
South side. Melnea Cass Boulevard, B.P., Rox., Public	17	13	3	7	02124	Tileston Street to approximately 214 feet northeasterly.	18	5	5	8	02126
way, from Columbus Avenue near St. Cyprian's Place to 811 Massachusetts Avenue.			_			Mercer Street, S.B., Public way, from Columbia Road between James O'Neill Street and Old Harbor Street to 172 Dorchester Street.					
At Massachusette Avenue. From Albany Street to Massachusetts	8	2	7	10	02119	1 - 85 2 - 52	7 7	5 4	2	5 5	02127 02127
Avenue. From Albany Street to Washington	8	3	7	10	02120	68 - 134, 89 - 133	7	4 6	2 2	5	02127
Street. From Columbus Avenue to Washington	8	4	7	10	02120	Merchants Row, B.P., Public way, from Chatham Street to between 84 and 92 State					
Street.	9	4	7	10	02120	Street. 1 - 35, 2 - 54	3	6	1	1	02109
Melrose Street, B.P., Public way, from 138 Arlington Street to 99 Broadway.	5	1	2	1	02116	37 - 45	3	1	1	1	02109
						Mercier Avenue, Dor., Public way, from 76 Alicia Road to 1989 Dorchester Avenue.	17	4	3	7	02124

Street	Wd	Prec	Dist	PW	D Zip	Street	Wd	Prec	Dist	PWI	D Zip
<b>Meredith Street,</b> W.R., Public way, from opposite 93 Clement Avenue to 55 Kenneth Street.	20	11	6	6	02132	Metropolitan Avenue, H.P., W.R., from a point approximately 425 feet northwest of 4407 Washington Street to 121 Pierce Street and after an interval, from 490 Truman					
<b>Meridian Street,</b> E.B., Public way, from the Andrew P. McArdle Bridge to between 127 and 144 Maverick Street near 46 Maverick Square.						Parkway to the Boston and Milton Boundary Line. Public Way, from a point approximately 425					
1 - 167, 2 - 156	1	4	1	9	02128	feet northwest of 4407 Washington Street to 121 Pierce Street and after an interval, from a					
230 - 300, 235 - 271 273 - 375, 306 - 408	1	6 7	1	9 9	02128 02128	point approximately 138 feet southeast of 490 Truman Parkway to 3 Edith Street and after					
379 - 501, 412 - 480 Merlin Street, Dor., Public way, from 8	1	8	1	9	02128	an interval, from opposite 110 Beacon Street to the Boston and Milton Boundary Line.					
Athelwold Street to 537 Park Street.	17	1	4	3	02124	*Private way, from 490 Truman Parkway to approximately 138 feet southeasterly and					
Merola Park, Dor., Public way, from opposite 23 Cookson Terrace to 31 Crossman Street.	18	2	4	7	02126	after an interval, from 4 Edith Street to 110 Beacon Street. 1 - 23, 2 - 26	20	0	5	6	02131
<b>Merriam Street,</b> W.R., Public way, from 29 Brookside Avenue to 5 Minton Street.						34 - 112, 39 - 265	18	9 10	5 5 5	6/8	02131
<b>Note;</b> there is a branch to Merriam Street, from 16 Merriam Street to approximately 87						116 - 434, 273 - 431 439 - 631	18 18	9 14	5 5	6/8 8	02131 02136
feet northwesterly.	11	6	6	2	02130	442 - 640 641 - 769, 646 - 768	18 18	8 15	5 5	8 8	02136 02136
Merrill Street, Dor., Public way, from 31 Erie						840 - 982, 841 - 983	18	16	5	8	02136
Street to 22 Glenarm Street. Odd Even	14 14	4 6	4 4	3 3	02121 02121	Metropolitan Circle, H.P., Public way, from 230 Metropolitan Avenue to approximately 163 feet northeasterly.	18	9	5	8	02131
<b>Merrimac Street,</b> B.P., Public way, from opposite 150 Staniford Street to 50 Sudbury Street.	3	6	1	1	02114	<b>Meyer Court,</b> W.R., Public way, from 43 Meyer Street to approximately 140 feet southwesterly.	19	12	6	6	02131
<b>Merritt Street,</b> W.R., Private way, from 32 Custer Street to southeasterly.	11	9	6	2	02130	Meyer Street, W.R., Public way, from 6 Organ Park Street to approximately 220 feet					
*Merton Place, Rox., Private way, from 137 Centre Street to northwesterly.	11	1	7	10	02119	northwest of opposite 34 Catherine Street. Miami Avenue, W.R., from 43 Cass Street to	19	12	6	6	02131
Meshaka Street, W.R., from 5316 Washington Street to the Boston and Dedham Boundary Line.						64 Johnson Street. Public way, from 43 Cass Street to approximately 95 feet southwest of Earnshaw					
Public way, from 5316 Washington Street to approximately 322 feet southeasterly, northeasterly and southwesterly.						Street. *Private way, from the end of the public way to 64 Johnson Street.	20	16	6	6	02132
*Private way, from the end of the public way to the Boston and Dedham Boundary Line.	20	15	6	6	02132	*Miami Terrace, W.R., Private way, from 15 Miami Avenue to Powell Street.	20	16	6	6	02132
Messinger Street, Dor., from 41 Livermore Street to 67 Woodhaven Street. Public way, from 38 Brockton Street to 158 Colorado Street.						<b>Michael Road,</b> Bri., Public way, from opposite the rear of 21 Rushmore Street to approximately 210 feet northwesterly.	22	9	9	4	02135
*Private way, from 67 Woodhaven Street to 37 Brockton Street and after an interval, from 159 Colorado Street to 146 Alabama Street and after an interval, from 83 Hebron Street						<b>Michaelangelo Street,</b> B.P., Public way, from 48 Charter Street to approximately 124 feet southwesterly.	3	2	1	1	02113
to 41 Livermore Street. Odd Even	18 18	3 21	5 5	7 7	02126 02126	Michigan Avenue, Dor., Public way, from 21 Columbia Road to opposite 102 Erie Street. Odd Even	14 14	3	4	3 3	02121 02121
<b>Metcalf Street,</b> W.R., Public way, from 94 Durnell Avenue to 66 Penfield Street.	20	2	5	6	02131	Middle Street, S.B., Public way, from 480 Dorchester Avenue to 339 Dorchester Street.	7	5	2	5	02127
						Middlesex Street, Chsn., Public way, from 25 Lyndeboro Street to 398 Main Street. Odd	2	7	1	1	02129
						Even Middleton Street, Dor., Public way, from 393	2	6	1	1	02129
						Norfolk Street, Dol, Fuble way, Holl 555 Norfolk Street to 4 Theodore Street. Odd Even	14 14	13 5	4 4	7 7	02124 02124

Midland Street, Dor., Public way, from opposite 65 Bay Street to 95 Savin Hill Avenue. 13 10 3 3 02125

Street	Wd	Prec	Dist	PWI	) Zip	Street	Wd	Prec	Dist	PWI	) Zip
Midvale Road, W.R., Public way, from 177 Corey Street to 116 Maple Street.	20	18	6	6	02132	Milton Street, Dor., Public way, from near 31 Hallet-Davis Street to approximately 80 feet					
Mildred Avenue, Dor., Public way, from 26 Babson Street to 566 Norfolk Street.	18	2	4	7	02126	southwest of 4 Rangeley Street at the M.B.T.A. Railroad near Fellsway Street. 1 - 111, 2 - 110	16	11	3	7	02124
Miles Street, Rox., Public way, from between 82 and 92 Bragdon Street to 89 West Walnut Park.	11	4	6	10	02119	113 - 209, 114 - 192 Milton Street, H.P., Public way, from 1725 Hude Park Average to Surgey Street at Wat	16	12	3	7	02124
<b>Milford Street,</b> B.P., Public way, from 251 Shawmut Avenue to 532 Tremont Street.	3	7	2	1	02118	Hyde Park Avenue to Sprague Street at West Milton Street. Note: the portion of Milton Street, from 1725					
Milk Street, B.P., Public way, from 70 East India Row to 310 Washington Street. 1 - 23	2	6	1	1	02109	Hyde Park Avenue to the Neponset Valley Parkway, is under the care, control and custody of the D.C.R. 55-59	18	20	3	8	02136
2 - 22	3 3	6 6	1	1	02109	33-39	18	19	3	8	02136
Mill Street, Dor., Public way, from 317 Freeport Street to 96 Victory Road.	16	2	3	7	02122	*Milton Terrace, H.P., Private way, from 44 Milton Avenue to approximately 345 feet	18	18	3	8	02136
*Millburn Place, B.P., Private way, from Reed Street between East Lenox Street and Newcomb Street to northwesterly.	9	3	7	10	02118	<ul><li>Millwood Street, Dor., Public way, from 461</li></ul>	18	16	3	8	02136
*Miller Park, Rox., Private way, from 473 Dudley Street to southwesterly.	8	5	, 7	3	02110	Gallivan Boulevard to between 42 and 64 Milton Street.	16	11	3	7	02124
<b>Millet Street,</b> Dor., Public way, from 96 Harvard Street to 79 Southern Avenue.						*Milwood Terrace, Dor., Private way, from 64 Milton Street to 36 Milwood Street.	16	11	3	7	02124
1 - 55, 2 - 54 64 - 100, 65 - 99 104 - 152, 107 - 153	17 17 17	1 3 5	4 4 4	3 7 7	02124 02124 02124	Minden Street, Rox., Public way, from 34 Day Street to near 33 Walden Street.	10	6	6	2	02130
Millicent Way, B.P., Public way, from East Berkeley Street between Castle Court and Village Court to opposite 136 Shawmut	17	5	7	,	02121	<b>Mindoro Street,</b> Rox., Public way, from Prentiss Street between Halleck Street and the M.B.T.A. Railroad to Station Street between Halleck Street and the M.B.T.A. Railroad.	9	4	7	10	02120
Avenue. Note; this way, is a public footway only. Millmont Street, Rox., Public way, from 44	5	1	2	1	02118	<b>Miner Street,</b> B.P., Public way, from 843 Beacon Street to approximately 311 feet southeasterly at the M.B.T.A. Railroad.					
Highland Street to opposite 46 Lambert Avenue.	9	5	7	10	02119	Odd Even	21 21	1 2	8 8	1 1	02215 02215
Mills Street, Rox., Public way, from 25 Dale Street to 14 Rockland Street.	12	3	7	10	02119	*Minnie Court, S.B., Private way, from 108 I Street to easterly.	6	6	2	5	02127
Millstone Road, H.P., from opposite 42 Meadowview Road to 66 Prescott Street. Public way, from opposite 42 Meadowview						*Minot Park, Dor., Private way, from 245 Minot Street to northwesterly.	16	8	3	7	02124
Road to 1916 Hyde Park Avenue. *Private way, from 1916 Hyde Park Avenue to 66 Prescott Street.	18	20	5	8	02136	Minot Street, Dor., Public way, from 40 Carruth Street to 397 Neponset Avenue. 1 - 45, 2 - 42	16	10	3	7	02122
Milton Avenue, Dor., Public way, from 78 Gallivan Boulevard to near 8 Woodrow			-	-		49 - 207, 50 - 206 209 - 303 220 - 304	16 16 16	9 8 11	3 3 3	7 7 7	02122 02124 02124
Avenue. 1 - 83, 2 - 50 64 - 86	17 17	7 8	3 3	7 7	02124 02124	Minton Street, W.R., Public way, from 53 Brookside Avenue to 324 Amory Street and					
85 - 125, 90 - 118 120 - 196 127 - 187	17 17	10 4 12	4 3 4	, 7 7 7	02124 02124 02124 02124	after an interval, from opposite 288 Amory Street to opposite 243 Lamartine Street.	11	6	6	2	02130
Milton Avenue, H.P., from the Neponset River to southeast of Prospect Street.	17	12	4	/	02124	<b>Mishawum Street,</b> Chsn., Public way, from opposite 525 Main Street to between 547 and 572 Rutherford Avenue.	2	7	1	1	02129
Public way, from 53 Beacon Street to near 8 Prospect Street. Private way, from the Neponset River to 6 Pleasant Street and from near 8 Prospect						Mission Street, Rox., Public way, from 782 Huntington Avenue to 16 Stockwell Street. Odd Even	10 10	3	8 8	10 10	02115 02115
Street to southeasterly.	18	16	5	8	02136	Mission Park Drive, Rox., Private way, from	-			-	-
*Milton Place, B.P., Private way, from Federal Court to opposite 160 Federal Street.	3	6	1	1	02110	opposite 830 Huntington Avenue to opposite 24 St. Albans Road.	10	4	8	10	02115
						Mitchell Street, S.B., Public way, from 232 Old Colony Avenue to 217 West Ninth Street.	7	5	2	5	02127
						Mitchell Bridge, Dor. Note; see Francis J. Mitchell Bridge.					

Note; see Francis J. Mitchell Bridge.

Street	Wd	Prec	Dist	PWI	) Zip	Street	Wd	Prec	Dist	PWI	D Zip
Mohawk Street, S.B., Public way, from 32 General William H. Devine Way to opposite 26 Preble Street.	7	6	2	5	02127	Montclair Avenue, W.R., Public way, from 1569 Centre Street to 20 Colby Road. 1 - 81, 2 - 152 83 - 151	20 20	6	6	6	02131 02131
*Moloney Street, W.R., Private way, from 14 Moville Street to Webster Street between Moville Street and Spring Street.	20	5	6	6	02132	Montebello Road, W.R., Public way, from 46 Brookside Avenue to 475 Walnut Avenue.		-	-		
Monadnock Street, Dor., Public way, from opposite 52 Bird Street to 725 Dudley Street.	13	5	7	3	02125	1 - 31, 2 - 30 32 - 112, 35 - 113	11 11	6 5	6 7	2 2	02130 02130
<b>Monastery Path</b> , Bri., Public way, from 55 Warren Street to approximately 874 feet southwesterly.	21	9	9	4	02135	Montello Street, Dor., Public way, from 7 Arcadia Street to between 3 and 32 Robinson Street.	15	9	3	3	02122
Monastery Road, Bri., Public way, from 71 Colborne Road to 160 Washington Street.	21	11	9	4	02135	Monterey Avenue, Dor., from opposite 45 Almont Street to southwest of 119 Alabama Street.					
Monks Street, S.B., Public way, from 686 East Seventh Street to 695 East Sixth Street.	6	8	2	5	02127	Public way, from 5 Orlando Street to opposite 67 Savannah Avenue.					
<b>Monmouth Square,</b> E.B., at the junction of Brooks Street, Monmouth Street and White Street.	1	8	1	9	02128	*Private way, from opposite 45 Almont Street to 10 Orlando Street and after an interval, from 67 Savannah Avenue to southwest of 119 Alabama Street.	18	3	5	7	02126
Monmouth Street, E.B., Public way, from 200 Brooks Street at 53 White Street to 379						Montfern Avenue, Bri., Public way, from 340 Faneuil Street to 569 Washington Street.	22	7	9	4	02135
Meridian Street. Odd Even	1 1	7 8	1 1	9 9	02128 02128	<b>Montgomery Park</b> , B.P., bounded by Dartmouth Street, Montgomery Street, Tremont Street and West Canton Street.	4	1	2	1	02116
<b>Monponset Street,</b> H.P., Public way, from 670 River Street to the Neponset River Reservation.	18	5	5	8	02126	<b>Montgomery Square,</b> B.P., at the junction of Clarendon Street, Montgomery Street and Tremont Street.	4	1	2	1	02116
Monsignor Albert A. Jacobbe Road, E.B., Public way, from Clipper Ship Lane to approximately 173 feet southeasterly.	1	3	1	9	02128	<b>Montgomery Street,</b> B.P., Public way, from 539 Tremont Street to 155 West Canton Street.	4	1	2	1	02116
Monsignor Dennis F. O'Callaghan Way, S.B., Public way, from near 28 General Lawrence J. Logan Way to near 391 Old Colony Avenue.	7	7	2	5	02127	Montmorenci Avenue, E.B., Public way, from Beachview Road at Drumlin Road to 225 Orient Avenue.	1	14	1	9	02128
Monsignor John J. O'Donnell Square, Dor., at the junction of Freeport Street and			_			Montrose Street, Rox., Public way, from 67 Moreland Street to 216 Warren Street.	12	1	7	10	02119
Neponset Avenue. <b>Monsignor Patrick J. Lydon Way</b> , Dor., Public way, from 581 Adams Street to 1848	16	10	3	7	02122	Montvale Street, W.R., Public way, from 85 Colberg Avenue to approximately 210 feet northwest of 11 Iona Street.	20	8	5	6	02131
Dorchester Avenue. Monsignor Reynolds Court, B.P., Private	16	6	3	7	02124	Montview Street, W.R., Public way, from 152 Corey Street to 137 Mt. Vernon Street. 1 - 89, 30 - 94	20	12	6	6	02132
<ul><li>way, from Monsignor Reynolds Way to southwesterly.</li><li>Note; this way, is under the care, control and custody of the B.H.A.</li></ul>	8	1	2	1	02118	2 - 26 Monument Avenue, Chsn., Public way, from	20	18	6	6	02132
Monsignor Reynolds Way, B.P., Public way, from 595 Harrison Avenue to opposite 1421						71 Main Street to 43 Monument Square. 1 - 11, 2 - 13 15 - 67, 18 - 60	2 2	1 3	1 1	1 1	02129 02129
Washington Street. <b>Monsignor William J. Casey Highway,</b> W.R., from Arborway to the Forest Hills Rotary at	8	1	2	1	02118	<b>Monument Court,</b> Chsn., Public way, from 50 Winthrop Street to approximately 252 feet southwesterly.	2	3	1	1	02129
113 Morton Street. <b>Note;</b> this highway, is under the care, control and custody of the D.C.R.	11/19	8/10	5/6	2	02130	<b>Monument Court,</b> S.B., Private way, from 160 H Street to easterly.	7	2	7	5	02127
Monson Street, Dor., Public way, from 29 Sturbridge Street to 20 Temple Street.	17	14	3	7	02126	Monument Square, Chsn., Public way, at and around the Bunker Hill Monument Grounds. 1 - 14, 31 - 50	2	3	1	1	02129
Montague Street, Dor., Public way, from 10 Ashmont Street to 19 Roslin Street.	17	9	4	7	02124	15 - 29, 16 - 28 Monument Square, W.R., at the junction of	2	4	1	1	02129
Montana Street, Rox., Public way, from 71 Cheney Street to 76 Georgia Street.	12	2	7	10	02121	Centre Street and South Street. Monument Street, Chsn., Public way, from	19	8/9	6	2	02130
<b>Montcalm Avenue,</b> Bri., Public way, from 52 Dustin Street to 62 Glencoe Street.	22	6	9	4	02135	<ul><li>170 Medford Street to 21 Monument Square.</li><li>Moody Street, Dor., Public way, from 9 Dunbar Avenue to 14 Torrey Street.</li></ul>	2 17	4	1	1 7	02129 02124
						Junual Avenue to 14 Torrey Street.	1/	0	+	/	02124

Street	Wd	Prec	Dist	PWI	D Zip	Street	Wd	Prec	Dist	PWI	D Zip
<ul><li>Moon Street, B.P., Public way, from 29 Fleet Street to 1 North Square.</li><li>Moore Street, E.B., Public way, from 94</li></ul>	3	1	1	1	02113	Morton Street, Dor.,W.R., Public way, from 445 Arborway to 1085 Washington Street. Note; the portion of Morton Street, from Forest Hills Street to Gallivan Boulevard, is					
Cowper Street to near 119 William F. McClellan Highway.	1	11	1	9	02128	under the care, control and custody of the D.C.R.				_	
*Moore Street, Rox., Private way, from opposite 70 South Bay Avenue to opposite 225 Southampton Street.	8	2	2	1	02118	1 - 141, 2 - 156 149 - 421 164 - 454 429 - 593	11 19 12 14	8 7 7 8	6 6 7 4	7 7 7 7	02130 02130 02130 02124
<b>Mora Street,</b> Dor., Public way, from 110 Milton Avenue to 839 Washington Street.	17	10	4	7	02124	462 - 652, 595 - 619 623 - 705, 660 - 704 700 - 855 760 - 864	14 14	11 14 5	4 4 4	7 7 7	02126 02126 02126
<b>Moraine Street</b> , W.R., Public way, from 461 Centre Street at 435 South Huntington Avenue to 350 Jamaicaway.	19	3	6	2	02130	709 - 855, 760 - 864 712 - 864 869 - 915 870 - 970	14 14 18 17	3 13 2 10	4 4 4 4	7 7 7 7	02126 02126 02126 02126
Moreland Street, Dor., Rox., Public way, from 25 Brook Avenue to 136 Warren Street. 1 - 73, 2 - 64	12	1	7	10	02119	939 - 1069 972 - 1184 1071 - 1229	18 17 17	1 12 14	4 3 3	7 7 7	02126 02126 02126
75 - 103 68 - 128, 107 - 133	12 8	4 7	7 7	$\frac{10}{3/10}$	02119 02119	1188 - 1232From Canterbury Street to Cemetery	17	13	3	7	02126
130 - 146, 135 - 145	8	5	, 7	10	02119	Road, westerly side only.	19	11	5	7	02131
Morey Road, W.R., Public way, from 53 Vincent Road to 183 Weld Street.	20	6	6	6	02131	*Morton Village Drive, Dor., Private way, from opposite 900 Morton Street to the M.B.T.A. Railroad	18	2	4	7	02126
<b>Morley Street,</b> Rox., Public way, from 35 Highland Street to approximately 239 feet northwesterly.	9	5	7	10	02119	<b>Moseley Street,</b> Dor., Public way, from 26 Crescent Avenue to approximately 50 feet southeast of Sydney Street at the State					
<b>Morrell Street,</b> W.R., from 23 Belle Avenue to 226 Spring Street.						Highway.	13	7	3	3	02125
Public way, from 23 Belle Avenue to 111 Laurie Avenue. *Private way, from 116 Laurie Avenue to 226						Mosgrove Avenue, W.R., Public way, from 594 South Street to 4025 Washington Street.	19	11	5	6	02131
Spring Street, Dor., Public way, from	20	16	6	6	02132	Mossbank Footway, W.R., Public way, from 73 Louder's Lane to opposite 169 Moss Hill Road.	19	2	6	2	02130
opposite 45 Bakersfield Street to 35 Pleasant Street.	13	6	3	3	02125	Mossdale Road, W.R., Public way, from opposite 200 Moss Hill Road to 247 Moss Hill Road.	19	2	6	2	02130
<b>Morris Street,</b> E.B., Public way, from 218 Marion Street to 167 Putnam Street.	1	5	1	9	02128	Moss Hill Road, W.R., Public way, from	19	2	0	2	02130
*Morrison Street, W.R., Private way, from 35 Coniston Road to 10 Weld Street.	20	4	5	6	02131	opposite 363 Pond Street at 85 May Street to 400 Pond Street at 2 Woodland Road.	19	2	6	2	02130
Morrissey Boulevard, Dor. Note; see William T. Morrissey Boulevard.						Mother Julia Road, Dor., Public way, from opposite 30 Avondale Street to 2223 Dorchester Avenue.	17	13	3	7	02124
<b>Morrow Road,</b> Bri., Public way, from opposite 60 Glencoe Street to 256 Market Street.	22	6	9	4	02135	Moulton Street, Chsn., Public way, from Bunker Hill Street between Hunter Street and Vine Street to Moulton Way.	2	2	1	1	02129
Morse Street, Dor., Public way, from Ronald Street between Brinsley Street and the M.B.T.A. Railroad to 156 Washington Street.	14	4	4	3	02121	*Moulton Way, Chsn., Private way, from 25 Moulton Street to Pine Street at 50 Decatur Street.	2	2	1	1	02129
<b>Morton Place,</b> E.B., Private way, from 24 Saratoga Street to northeasterly.	1	6	1	9	02128	Moultrie Street, Dor., Public way, from 12 Allston Street to 592 Washington Street.	17	6	4	7	02129
*Morton Place, Rox., Private way, from 1430 Tremont Street to southwesterly.	10	5	8	10	02120	Mountain Avenue, Dor., Public way, from opposite 156 Ballou Avenue to 160 Woodrow	17	0	·	,	02121
Morton Street, B.P., Public way, from 59 Endicott Street to 54 Salem Street.	3	3	1	1	02113	Avenue.	14	13	4	7	02124
Endeou Succi to 54 Salein Succi.	5	5	I	1	02115	<b>Mountfair Terrace,</b> H.P., Public way, from 746 Truman Parkway to approximately 280 feet southeasterly.	18	18	5	8	02136
						<b>Mountfort Street,</b> B.P., Public way, from 806 Beacon Street to opposite 37 St. Mary's Street at the Boston and Brookline Boundary Line.					
						1 - 121, 2 - 100 112 - 120	21 21	2 1	8 8	1 1	02215 02215
						<b>Moville Street</b> , W.R., Public way, from 203 Spring Street to Webster Street.	20	5	6	6	02132

Street	Wd	Prec	Dist	PW	D Zip	Street	Wd	Prec	Dist	PW	D Zip
Mozart Street, Rox., Public way, from 322 Centre Street to 109 Lamartine Street. 1 - 81 2 - 96 85 - 95	10 10 19	9 7 4	6 6 6	2 2 2	02130 02130 02130	<ul> <li>Mt. Vernon Street, Chsn., Public way, from Adams Street and Lowney Way to approximately 115 feet north of Mt. Vernon Avenue.</li> <li>Mt. Vernon Street, Dor., Public way, from</li> </ul>	2	3	1	1	02129
<ul><li>Mt. Ash Road, H.P., Public way, from 61 Cleveland Street to approximately 455 feet northeasterly.</li><li>Mt. Bowdoin Green, Dor., Public way, from</li></ul>	18	12	5	8	02136	196 Boston Street to Columbia Road at the Southeast Expressway (General Casimir Pulaski Skyway section) and after an interval, from Old Colony Avenue under Columbia					
opposite 8 Bowdoin Avenue to opposite 19 Bowdoin Avenue. <b>Note;</b> the green space, within the Laying Out of Bowdoin Avenue.	14	4	4	2	02121	Road to approximately 3,700 feet southeasterly at the Calf Pasture Pumping Station. <b>Note;</b> the portion of Mt. Vernon Street, from Old Colony Avenue under Columbia Road to					
<b>Mt. Bowdoin Terrace,</b> Dor., Public way, from 29 Eldon Street to 19 Mallon Road.	14	4	4	3	02121	William T. Morrissey Boulevard, is under the care, control and custody of the D.C.R. 1 - 39, 2 -38	7	9	2	3	02125
Mt. Calvary Road, W.R., Public way, from 846 Canterbury Street to 366 Cummins Highway.	18	7	5	2	02131	44 - 122, 51 - 59 260 - 400, 263 - 385	7 13	8 3	2 3	33	02125 02125
<b>Mt. Cushing Terrace,</b> Dor., Public way, from 20 Cushing Avenue to 40 Upham Avenue.	13	6	3	3	02125	<b>Mt. Vernon Street,</b> W.R., Public way, from 1977 Centre Street to 100 Vermont Street. 1 - 211, 48 - 210 2 - 8	20 20	12 5	6 6	6 6	02132 02132
<b>Mt. Everett Street,</b> Dor., Public way, from 30 Hamilton Street to 327 Quincy Street.	15	1	3	3	02125	16 - 42	20 20	13	6	6	02132
Mt. Hood Road, Bri., Public way, from 1642 Commonwealth Avenue to 96 Corey Road.	21	12	9	4	02146	Mt. Washington Place, S.B., Private way, from 413 East Eighth Street to southerly.	7	3	2	5	02127
Mt. Hope Street, W.R., Public way, from 454 Hyde Park Avenue to approximately 550 feet southwest of 836 Canterbury Street at Mt.	10	-	-		00101	*Mt. Washington Way, S.B., Private way, from A Street between Binford Street and Iron Street to Channel Center Street.	6	1	2	5	02210
Hope Cemetery. Mt. Ida Road, Dor., Public way, from 281	18	7	5	2	02131	Mugar Way, B.P. Note; see David G. Mugar Way.					
Bowdoin Street to 43 Robinson Street. 1 - 79 2 - 34	15 15	7 3	3 3	3 3	02122 02122	Mullins Way, B.P. Note; see William E. Mullins Way.					
36 - 42, 83 - 115 At Ronan Park.	15 15 15	9 9	3 3	3 3	02122 02122 02122	Mulvey Street, Dor., Public way, from opposite 90 Mattapan Street to 641 Walk Hill Street.	18	3	5	7	02126
Mt. Pleasant Avenue, Rox., Public way, from 251 Dudley Street to 409 Dudley Street. 1 - 89	8	4	7	10	02119	<b>Mulvey Terrace,</b> Rox., Private way, from 79 Marcella Street to 24 Thwing Street.	11	1	7	10	02119
2 - 76 80 - 146, 95 - 149	8 8	3 7	7 7	10 10	02119 02119	Munroe Street, Rox., Public way, from 67 Humboldt Avenue to opposite 215 Walnut					
*Mt. Pleasant Place, Rox., Private way, from 291 Dudley Street to southwesterly.	8	3	7	10	02119	Avenue. 1 - 90 65 - 97	12 12	2 5	7 7	10 10	02119 02119
Mt. Pleasant Street, H.P., Public way, from 26 Pond Street to 119 Summit Street.	18	16	5	2	02136	92 - 116 99 - 115	12 12 12	8 3	, 7 7	10 10 10	02119 02119 02119
<b>*Mt. Pleasant Terrace,</b> Rox., Private way, from 39 Mt. Pleasant Avenue to approximately 150 feet southwesterly.	8	4	7	10	02119	*Munson Street, B.P., Private way, from 829 Beacon to the M.B.T.A. Railroad.	21	2	8	1	02215
<ul> <li>Mt. Vernon Avenue, Chsn., Public way, from 63 Chestnut Street to 1 Mt. Vernon Street.</li> </ul>	2	3	1	1	02129	Murdock Street, Bri., Public way, from 731 Cambridge Street to opposite 145 North Beacon Street.					
*Mt. Vernon Place, B.P., Private way, from opposite 5 Joy Street to approximately 90 feet	_		_			1 - 15, 2 - 68 17 - 157, 72 - 156	22 22	3 6	9 9	4 4	02135 02135
northeasterly. *Mt. Vernon Square, B.P., Private way, from	5	3	8	1	02108	*Murdock Terrace, Bri., Private way, from opposite 68 Murdock Street to southeasterly.	22	6	9	4	02135
Public Alley No. 301 at the rear of 94 Pinckney Street to Public Alley No. 301 at 70 River Street.	5	5	8	1	02108	Murphy Court, B.P., Private way, from 328 Commercial Street to 351 North Street.	3	1	1	1	02113
<b>Mt. Vernon Street,</b> B.P., Public way, from David G. Mugar Way to near 75 Hancock Street.						Murphy Footway, Bri. Note; see Reverend James J. Murphy Footway.					
16 - 104, 31 - 95 97 - 167, 106 - 168	5 5	3 5	8 8	1 1	02108 02108	*Murray Avenue, Rox., Private way, from 95 Blue Hill Avenue to northwesterly.	12	4	7	3	02119
<b>Mt. Vernon Street,</b> Bri., Public way, from 75 Academy Hill Road to 98 Foster Street.	22	9	9	4	02135						

Street	Wd	Prec	Dist	PW	D Zip	Street	Wd	Prec	Dist	PW	D Zip
<ul> <li>Murray Court, E.B., from 31 Orleans Street to southeasterly.</li> <li>Public way, from 31 Orleans Street to approximately 232 feet southeasterly.</li> <li>Private way, from the end of the public way to southeasterly.</li> </ul>	1	3	1	9	02128	Myrtle Street, B.P., Public way, from 57 Hancock Street to 86 Revere Street. 1 - 45 2 - 92 49 57 - 135, 98 - 136	3 5 3 5	6 3 5 4	1 8 8 8	1 1 1 1	02114 02114 02114 02114
Murray Way, S.B. Note; see Francis J. Murray Way.						Myrtle Street, W.R., Public way, from 655 Centre Street to 28 Pond Street.	19	5	6	2	02130
<b>Murray Hill Road,</b> W.R., Public way, from 98 Florence Street to 4174 Washington Street.	19	13	5	2	02131	Myrtlebank Avenue, Dor., Public way, from 539 Gallivan Boulevard to Hill Top Street					
<b>Museum Road,</b> Rox., Public way, from 230 Fenway to 465 Huntington Avenue.	4	9	7	10	02115	between Lenoxdale Avenue and Rockne Avenue.	16	12	3	7	02124
<b>Museum Square,</b> Rox., at the junction of Forsyth Way, Hemenway Street, Huntington Avenue and Parker Street.	4	9	7	10	02115	Mystic Avenue, Chsn., Public way, from Main Street at Dorrance Street to the Boston and Somerville Boundary Line.	2	7	1	1	02129
Music Hall Place, B.P., Private way, from 15 Winter Street to northeasterly.	3	6	1	1	02108	*Mystic Place, Chsn., Private way, from 36 Cook Street to northwesterly.	2	5	1	1	02129
Myles Standish Road, W.R., Public way, from 222 La Grange Street to St. Theresa Avenue						<b>Mystic Street</b> , B.P., Public way, from 1478 Washington Street to 1514 Washington Street.	8	1	2	1	02118
between Brier Road and John Alden Road.	20	5	6	6	02132	Mystic Street, Chsn., Public way, from 223 Bunker Hill Street to opposite 281 Medford					
<b>Myopia Road,</b> H.P., Public way, from 102 Austin Street to 252 West Street.	18	12	5	8	02136	Street. Odd	2	4	1	1	02129
<b>Myrick Street,</b> Bri., Public way, from 53 Coolidge Road to 121 Franklin Street.	22	1	9	4	02134	Even Mystic River Bridge, Chsn., Chelsea. Note; see Maurice J. Tobin Bridge.	2	2	I	I	02129



Street	Wd	Prec	Dist	PWI	) Zip	Street	Wd	Prec	Dist	PWI	) Zip
<b>N Street,</b> S.B., Public way, from 1764 Columbia Road to near 815 East Second Street.		_				Nearen Row, Chsn., Public way, from opposite 85 Ferrin Street to 12 Tremont Street.	2	4	1	1	02129
39 - 75, 40 - 76 80 - 160, 85 - 163 168 - 226, 179 - 225	6 6 7	7 8 1	2 2 2	5 5 5	02127 02127 02127	*Necco Court, S.B., Private way, from 300 A Street to approximately 280 feet northwest of Necco Street.	6	1	2	5	02210
Nahant Avenue, Dor., Public way, from 656 Adams Street to 27 Newhall Street.	16	9	3	7	02122	*Necco Street, S.B., Private way, from 37 Melcher Street to approximately 340 feet				_	
Nancia Street, E.B., Public way, from 127 St. Andrew Road to 174 Bayswater Street.	1	12	1	9	02128	southwest of Necco Court. Needham Road, H.P., Public way, from	6	1	2	5	02210
*Nantasket Avenue, Bri., Private way, from between 27 and 39 Union Street to 198 Washington Street. Odd	22	3	9	4	02135	Wakefield Avenue and 168 Washington Street to Cranmore Road and Garfield Avenue at the Boston and Milton Boundary Line.	18	17	5	8	02136
Even	21	11	9	4	02135	Neillian Crescent, W.R., Public way, from 331 Pond Street to 411 Pond Street.	19	2	6	2	02131
<b>Napier Park</b> , Dor., Public way, from 422 Savin Hill Avenue to approximately 200 feet southeasterly.	13	10	3	3	02125	Nelson Street, Dor., Public way, from 306 Norfolk Street at 2 Corbet Street to opposite 120 Selden Street.	17	10	4	7	02124
Naples Road, Bri., Public way, from 1066 Commonwealth Avenue to the Boston and Brookline Boundary Line.	21	3	9	4	02146	Neponset Avenue, Dor., Public way, from 354 Adams Street at Parkman Street to the Boston and Quincy Boundary Line (within the					
Narragansett Street, Dor., Public way, from 30 Chickatawbut Street to 45 Minot Street. Odd Even	16 16	9 10	3 3	7 7	02122 02122	Neponset River). Note; the portion of Neponset Avenue, from Gallivan Boulevard at Neponset Circle to the Boston and Quincy Boundary Line (within					
Nashua Street, B.P., from Charles Street at Leverett Circle to Lomasney Way. Note; this street, is under the care, control and custody of the D.C.R.	3	5	8	1	02114	the Neponset River), is under the care, control and custody of the D.C.R. 1 - 45, 2 - 58 53 - 161, 64 - 172 163 - 263, 174 - 262	16 16 16	2 5 7	3 3 3	7 7 7	02122 02122 02122
Nason Place, Chsn., Private way, from 66 Tremont Street to northeasterly and southeasterly.	2	2	1	1	02129	264 - 500, 265 - 429 457 - 499	16 16	10 12	3 3	7 7	02122 02122
Nassau Street, B.P., Public way, from Ash Street to opposite 200 Harrison Avenue.	3	8	2	1	02111	Neponset Avenue, H.P., from 28 Brush Hill Terrace to opposite 763 Truman Parkway. Public way, from opposite 763 Truman					
National Street, S.B., Public way, from 469 East Fourth Street opposite 124 Dorchester	U	Ũ	-		02111	Parkway to approximately 589 feet southeast of 160 Summit Street and 6 Washington Street.					
Street to 26 Thomas Park. *Navarre Place, H.P., Private way, from 83	7	4	2	5	02127	Private way, from the end of the public way to 28 Brush Hill Terrace. 3 - 47, 4 - 42	18	18	5	8	02136
Navarre Street to northwesterly. Navarre Street, H.P., W.R., from opposite 965	18	8	5	8	02136	54 - 128, 55 - 119	18	17	5	8	02136
Canterbury Street at 2 Clare Avenue to Meacham Street. Public way, from opposite 965 Canterbury						Neponset Avenue, W.R., Public way, from Bourne Street opposite 628 Canterbury Street to 410 Hyde Park Avenue.	10	7	E	2	02121
Street at 2 Clare Avenue to approximately 580 feet southwest of 39 Ramsdell Avenue.						Odd Even	18 19	7 12	5 6	2 2	02131 02131
*Private way, from the end of the public way to Meacham. 1 - 82	18	8	5	8	02131	*Neponset Court, W.R., Private way, from 76 Neponset Avenue to northeasterly.	19	12	6	2	02131
83 - 150 Navillus Terrace, Dor., Public way, from 411 Bowdoin Street and 6 Winter Street to	18	8	5	8	02136	<b>Neponset Field Lane,</b> H.P., Public way, from Poydras Street between Belnel Road and Tchapitoulas Street to approximately 593 feet southeasterly.	18	5	5	8	02126
approximately 241 feet southeasterly.	15	4	3	3	02122	Neponset Valley Parkway, H.P., from 1724	10	5	5	0	02120
*Nay Street, E.B., Private way, from 477 Meridian Street to approximately 528 feet southeasterly.	1	8	1	9	02128	River Street to Milton Street and after an interval, from 1820 Hyde Park Avenue to the Boston and Milton Boundary Line.					
<b>Nazing Court,</b> Rox., Private way, from opposite 106 Maple Street to northwesterly.	12	7	7	3	02121	Note; this parkway, is under the care, control and custody of the D.C.R. 1 - 301, 54 - 90, 196 - 300	18	20	5	8	02136
Nazing Street, Rox., Public way, from 549 Blue Hill Avenue to 108 Maple Street.	12	7	7	3	02121	2 - 50 94 - 190	18 18	19 19	5 5	8 8	02136 02136
<b>Neal Court,</b> Chsn., Private way, from Short Street to southeasterly.	2	7	1	1	02129	Neptune Circle, E.B., Public way, from 11 Horace Street to 17 Horace Street.	1	11	1	9	02128


Street	Wd	Prec	Dist	PWI	) Zip	Street	Wd	Prec	Dist	PWI	) Zip
<b>Neptune Court,</b> E.B., Public way, from opposite 67 Neptune Road to approximately 100 feet northeasterly.	1	10	1	9	02128	<b>Newcomb Street,</b> B.P., Public way, from Harrison Avenue between East Lenox Street and Thorndike Street to 1904 Washington Street.	8	3	7	1	02118
<b>Neptune Road,</b> E.B., Public way, from 491 Saratoga Street to the M.B.T.A. Railroad at Frankfort Street and from the M.B.T.A. Railroad at Frankfort Street to Logan International Airport.	1	10	1	9	02128	<b>Newcroft Circle,</b> Dor., Public way, from opposite 296 River Street to opposite 308 River Street.	18	4	4	7	02126
<b>Nessle Way,</b> Rox., Private way, from between 375 and 477 Longwood Avenue to near 210						<b>New Cypher Street,</b> S.B., Public way, from D Street between Summer Street and West First Street to the South Boston Haul Road.	6	1	2	5	02127
Riverway. <b>Netherlands Road,</b> Rox., from opposite 334 Riverway and 110 Francis Street to the	4	10	8	10	02215	<b>New England Avenue,</b> Dor., Public way, from 129 Norfolk Street at Woodrow Avenue to 215 Talbot Avenue.	17	5	4	7	02124
Boston and Brookline Boundary Line. <b>Note;</b> this road, is under the care, control and custody of the D.C.R.	4	10	8	10	02146	Newfield Street, W.R., from 14 Addington Road to 911 La Grange Street. Public way, from 14 Addington Road to 9					
Nevada Street, Dor., Public way, from 56 Fairmount Street to 130 Gallivan Boulevard.	17	4	3	7	02124	Furbush Road and after an interval, from a point approximately 260 feet northeast of 911 La Grange Street to 911 La Grange Street.					
<b>Nevins Street,</b> Bri., Public way, from 25 Warren Street to approximately 428 feet southwesterly.	21	9	9	4	02135	*Private way, from 10 Furbush Road to a point approximately 260 feet northeast of 911 La Grange Street.	20	17	6	6	02132
New Street, E.B., Public way, from 1 Maverick Street to 20 Sumner Street.	1	4	1	9	02128	*Newhall Place, Dor., Private way, from 64 Nahant Avenue to northwesterly.	16	9	3	7	02122
<ul><li>Newacre Road, H.P., Public way, from 112 Garfield Avenue to 48 Washington Street.</li><li>New Bedford Street, H.P., from 131 Beacon</li></ul>	18	17	5	8	02136	Newhall Street, Dor., Public way, from 549 Ashmont Street to 80 Pierce Avenue. Odd	16	9	3	7	02122
Street to the Boston and Milton Boundary Line and after an interval, from the Boston and Milton Boundary Line to opposite 975						Even <b>New Haven Street,</b> W.R., Public way, from 70 Northdale Road to 215 Stimson Street.	16 20	10 15	3	7 6	02122 02132
Metropolitan Avenue. Public way, from 131 Beacon Street to approximately 550 feet southeasterly. *Private way, from end of public way to the Boston and Milton Boundary Line and after an interval, from the Boston and Milton Boundary Line to opposite 975 Metropolitan						New Heath Street, Rox., Public way, from 147 Centre Street to Columbus Avenue between Cedar Street and Heath Street and after an interval, from 166 Terrace Street to Parker Street at General Heath Square. 1 - 29, 2 - 28	11	_	6	10	02132
Avenue.	18	16	5	8	02136	31 - 65 32 - 66	10 10	1 5 7	8 6	10 10 10	02130 02130 02130
<ul> <li>Newbern Street, W.R., Public way, from 140 Carolina Avenue to 36 Elm Street.</li> <li>Newburg Street, W.R., Public way, from 172</li> </ul>	19	4	6	2	02130	Newhill Place, S.B., Public way, from 603 East Third Street to approximately 150 feet	ć	-		_	
Belgrade Avenue to 724 West Roxbury Parkway. 1 - 49, 2 - 52	20	2	5	6	02131	southerly. Newkirk Street, Dor., Public way, from 30	6	5	2	5	02127
60 - 168, 61 - 171	20 20	2 8	5 5	6 6	02131	Neponset Avenue to approximately 64 feet northeast of 21 Manley Street.	16	2	3	7	02122
Newbury Street, B.P., Rox., Public way, from 15 Arlington Street to Charlesgate East and after an interval, from 20 Charlesgate West to opposite 1 Brookline Avenue. 1 - 107, 2 - 106	5	6	8	1	02116	<b>Newland Place,</b> B.P., Private way, from Newland Street between 32 Rutland Street and opposite 104 West Concord Street to Private Alley No. 707 between 80 Rutland Street and 157 West Concord Street.	9	2	7	1	02118
108 - 198, 109 - 199 200 - 282, 201 - 279	5 5	7 8	8 8	1	02116 02116	Newland Street, B.P., from 1 San Juan Street	,	-	,	1	02110
200 - 282, 201 - 279 281 - 361, 284 - 370 371 - 649, 374 - 560	5 5 5	8 9 10	8	1 1 1/10	02116 02115 02115	to 105 West Springfield Street. Public way, from 1 San Juan Street to 27					
<b>Newcastle Court,</b> B.P., Private way, from 599 Columbus Avenue to northwesterly.	9	3	7	1	02118	Rutland Street and after an interval, from 104 West Concord Street to 105 West Springfield Street.					
<b>Newcastle Road,</b> Bri., Public way, from 221 Faneuil Street to 35 Hobson Street.	22	10	9	4	02135	Private way, from 32 Rutland Street to opposite 104 West Concord Street. 1 - 77, 2 - 80	9	1	2	1	02118
<b>Newcastle Street,</b> Dor., Private way, from 52 Hallowell Street to 160 Savannah Avenue.	18	21	5	7	02126	79 - 115, 82 - 116 *Newman Place, Rox., Private way, from 349	9	2	7	1	02118
New Chardon Street, B.P., Public way, from 115 Cambridge Street to the John F.						Dudley Street to southwesterly.	8	7	7	10	02119
Fitzgerald Expressway Surface Road.	3	6	1	1	02114						

Street	Wd	Prec	Dist	PWE	) Zip	Street	Wd	Prec	Dist	PW	D Zip
Newmarket Square, Rox., Public way, from 1024 Massachusetts Avenue to 225 Southampton Street. Note; there is a branch to Newmarket Square, from a point approximately 800 feet northeast						<ul> <li>Nonantum Road, Bri., from Brooks Street near North Beacon Street to the Boston and Newton Boundary Line.</li> <li>Note; this is a park road, is under the care, control and custody of the D.C.R.</li> </ul>	22	7	9	4	02135
of 1024 Massachusetts Avenue and from a point approximately 416 feet southwest of 225 Southampton Street to Theodore A. Glynn Way.	8	6	7	1	02118	<b>Nonantum Street,</b> Bri., Public way, from 2 Tremont Street and 618 Washington Street to the Boston and Newton Boundary Line.	22	4	9	4	02135
<b>New Park Avenue,</b> W.R., Public way, from 163 Beech Street to 674 West Roxbury Parkway.	20	8	5	6	02131	<b>Nonquit Street,</b> Dor., Public way, from 713 Dudley Street to approximately 369 feet southwesterly.	13	5	7	3	02125
<b>Newport Street,</b> Dor., Public way, from 53 Crescent Avenue to opposite 47 Harbor View Street.	13	7	3	3	02125	Norcross Place, S.B., Public way, from 616 East Eighth Street to approximately 125 feet northerly.	7	2	2	5	02127
<b>New Rutherford Avenue,</b> Chsn., Public way, from City Square to Rutherford Avenue near 43 Essex Street.	2	1/6	1	1	02129	Norfolk Avenue, Dor., Rox., Public way, from 98 East Cottage Street to opposite 121 Hampden Street. 1 - 73, 2 - 76	8	3	7	3	02119
Newsome Park, W.R., Public way, from 35 Eliot Street to approximately 260 feet northeasterly.	19	8	6	2	02130	77 - 123 80 - 278, 127 - 279 280 - 284, 281 - 283 285 - 351	8 8 8 7	5 6 6 10	, 7 7 7 7	3 3 3 3	02119 02119 02119 02125 02125
<b>Newton Street,</b> Bri., Public way, from 47 Brooks Street to approximately 730 feet southwest of 14 Charlesview Street.	22	11	9	4	02135	286 - 352 <b>*Norfolk Court,</b> Dor., Private way, from 573 Norfolk Street to northwesterly.	7 18	9 2	2	3 7	02125 02126
<b>New Whitney Street,</b> Rox., Private way, from Mission Park Drive to Mission Park Drive.	10	4	8	10	02115	Norfolk Street, Dor., Public way, from 1410 Blue Hill Avenue to 605 Washington Street.	10	-		,	02120
Nightingale Street, Dor., Public way, from near 23 Bernard Street to 26 Talbot Avenue. 1 - 71 2 - 110, 73 - 111	14 14	2 7	4 4	3 3	02124 02124	1 - 137 2 - 144 139 - 317, 146 - 250 260 - 320	17 17 17 17	5 8 7 10	4 4 4 4	7 7 7 7	02124 02124 02124 02124
<b>Nikisch Avenue,</b> W.R., Public way, from 277 Beech Street to the West Roxbury Parkway between Liszt Street and Roslindale Avenue.	20	9	6	6	02131	337 - 393 342 - 472, 401 - 481 480 - 612, 529 - 601 487 - 523	14 14 18 14	13 5 2 14	4 4 4 4	7 7 7 7	02124 02124 02126 02126
<b>Niles Street,</b> Bri., Public way, from 143 Parsons Street to approximately 260 feet northeasterly.	22	12	9	4	02135	620 - 628 Norfolk Street, Rox., Public way, from	18	3	5	7	02126
Nims Square, B.P., at the junction of Cambridge Street and South Russell Street.	3	5	8	1	02114	opposite 25 Highland Street to 19 Lambert Avenue.	9	5	7	3	02119
Ninth Street, Chsn., from Fourth Avenue to approximately 627 feet southeast of First Avenue. Public way, from Fourth Avenue to First						Normandy Street, Dor., from 26 Columbia Road to 35 Washington Street and after an interval, from opposite 41 Geneva Avenue to 45 Lawrence Avenue. 1 - 187, 2 - 184	14	1	4	3	02121
Avenue. Private way, from First Avenue to approximately 627 feet southeasterly.	2	2	1	1	02129	190 - 280, 191 - 279 Norris Road, H.P., Public way, from 921 Metropolitan Avenue to approximately 391	14	3	4	3	02121
Nira Avenue, Rox., from 63 Day Street to Grotto Glen Road.						feet southwesterly. North Avenue, Dor., Public way, from 32	18	16	5	8	02136
Public way, from 63 Day Street to approximately 476 feet northwesterly. *Private way, from the end of the public way to Grotto Glen Road.	10	8	8	2	02130	Brook Ave to 527 Dudley Street. North Square, B.P., at the junction of Garden Court, Moon Street, North Street, Prince	8	5	7	3	02119
Nixon Street, Dor., Public way, from opposite 185 Centre Street to 36 Mather Street. Odd	17	6	4	7	02124	Street and Sun Court Street. 1 - 3, 2 - 26 3A - 37	3 3	1 3	1 1	1 1	02113 02113
Even *Noah Street, H.P., Private way, from opposite 86 Roanoke Road to 83 Wood	16	3	3	7	02124	North Street, B.P., Public way, from 350 Commercial Street to Congress Street and Union Street at Dock Square.	2	6	1	1	02109
Avenue. *Noble Court, E.B., Private way, from 369	18	6	5	8	02126	1 - 27, 2 - 56 31 - 173 60 - 174 105 - 260 - 202	3 3 3	6 1 3	1	1 1 1	02109 02109
Sumner Street to southwesterly.	1	1	1	9	02128	175 - 369, 200 - 382 176 - 192	3 3	1 3	1 1	1 1	02113 02113

Street	Wd	Prec	Dist	PWI	D Zip	Street	Wd	Prec	Dist	PW	D Zip
*Northam Park, Dor., Private way, from 1831 Dorchester Avenue to approximately 276 feet northwesterly at the M.B.T.A. Railroad.	16	3	3	7	02124	Northern Avenue, B.P., S.B., from 408 Atlantic Avenue to Seaport Boulevard and after an interval, from D Street to Tide Street. Public way, from 408 Atlantic Avenue to Seaport Boulevard and after an interval, from					
Northampton Street, B.P., Rox., Public way, from near 817 Albany Street to approximately 275 feet northwest of 599 Columbus Avenue. 1 - 27 2 - 28 29 - 125 30 - 124 130 - 400, 133 - 399	8 8 8 9	2 3 2 3 3	2 7 2 7 7	10 10 10 10 10	02119 02119 02118 02118 02118	D Street to approximately 875 feet southeasterly. Private way, from a point approximately 875 feet southeast of D Street to Tide Street. <b>Note:</b> the portion of Northern Avenue, from D Street to approximately 875 feet southeasterly, is under the care, control and custody of the M.P.A.					
North Anderson Street, B.P., Public way, from 275 Cambridge Street to Parkman Street.	3	5	8	1	02114	1 - 17, 2 - 16 24 - 370, 25 - 371	3 6	6 1	1 2	5 5	02210 02210
North Beacon Street, Bri., Public way, from	5	5	0	1	02114	North Grove Street, B.P., Public way, from 275 Cambridge Street to Fruit Street.	3	5	8	1	02114
489 Cambridge Street to the Charles River. <b>Note;</b> the portion of North Beacon Street, from the Massachusetts Turnpike to the						*North Hanover Court, B.P., Private way, from 226 Hanover Street to northwesterly.	3	3	1	1	02113
Charles River, is under the care, control and custody of the D.C.R. 1 - 31	22 21	2	9 9	4	02134 02134	North Harvard Street, Bri., Public way, from 219 Cambridge Street to the Boston and Cambridge Boundary Line within the Charles Biure					
2 - 116 37 - 215 120 - 212 218 - 290, 219 - 431 296 - 460	21 22 22 22 22 22	5 6 12 11	9 9 9 9	4 4 4 4 4	02134 02134 02135 02135 02135	River. 1 - 205, 2 - 372 209 - 225 231 - 371	22 22 22	1 2 1	9 9 9	4 4 4	02134 02134 02134
<b>North Bennet Court,</b> B.P., Private way, from 34 North Bennet Street to southwesterly.	3	3	1	1	02133	North Hudson Street, B.P., Public way, from 59 Hull Street to 54 Snow Hill Street.	3	2	1	1	02113
North Bennet Place, B.P., Private way, from 8 North Bennet Street to southwesterly.	3	3	1	1	02113	North Margin Street, B.P., Public way, from La Fayette Avenue and from near 175 Endicott Street to 19 Stillman Street.	3	4	1	1	02113
North Bennet Street, B.P., Public way, from 332 Hanover Street to 167 Salem Street. 1 - 27, 2 - 48 31 - 39	3	32	1	1	02113 02113	North Margin Street Court, B.P., Private way, from 95 North Margin Street to northeasterly.	3	4	1	1	02113
Northbourne Road, W.R., Public way, from 39 Bourne Street to 300 Hyde Park Avenue. 1 - 67, 22 - 78	19	12	6	2	02110	North Mead Street, Chsn., Public way, from 325 Bunker Hill Street to 426 Medford Street. Odd Even	2 2	5 7	1 1	1 1	02129 02129
2 - 20 <b>North Charlame Court,</b> Rox., Public way, from Charlame Street to approximately 120	19	7	6	2	02130	North Mead Street Court, Chsn., Private way, from 6 North Mead Street to northwesterly.	2	7	1	1	02129
feet northerly. North Charlame Terrace, Rox., Public way,	12	5	7	10	02119	North Munroe Terrace, Dor., Public way, from 161 Neponset Avenue to 104 Train					
from Charlame Street to approximately 120 feet northerly. North Crescent Circuit, Bri., Public way,	12	5	7	10	02119	Street. Odd Even	16 16	5 7	3 3	7 7	02122 02122
from 26 Breck Avenue to approximately 340 feet southeast of Regal Street. Odd	22	4	0	4	02135	North Point Drive, Dor., Private way, from Harbor Point Boulevard to South Point Drive.	13	3	3	3	02125
Even Northdale Road, W.R., Public way, from 2423	22 22	4 7	9 9	4	02135	North Washington Street, B.P., Chsn., Public way, from City Square to New Chardon Street.					
Centre Street to 75 Gould Street. 1 - 135, 84 - 130 2 - 80	20 20	16 15	6 6	6 6	02132 02132	1 - 181, 2 - 146 150 - 180 201 - 221	3 3 3	4 5 2	1 8 1	1 1 1	02114 02114 02114
<b>Northdale Terrace,</b> W.R., Public way, from 80 Northdale Road to approximately 170 feet southwasterly.	20	16	6	6	02132	<b>Northwood Street,</b> E.B., Public way, from 94 Gladstone Street to 196 Leyden Street.	1	13	1	9	02128
southwesterly.	20	16	6	6	02132	Norton Street, Dor., Public way, from 56 Richfield Street to 34 Speedwell Street. 1 - 67, 2 - 68 69 - 89, 70 - 90 92 - 120, 99 - 119	15 15 15	2 2 7	4 4 3	3 3 3	02125 02122 02122

I


Wd	Prec	Dist	PW	D Zip	Street	Wd	Prec	Dist	PW	D Zip
			_		Notre Dame Street, Rox., Public way, from 15 Bragdon Street to 30 Dimock Street.	11	4	6	10	02119
18	20 19	5 5	8 8	02136 02136	*Nott Street, H.P., Private way, from opposite 87 Fairmount Avenue to northeasterly.	18	13	5	8	02136
18	16	5	8	02136	<b>Nottingham Path</b> , Bri., Public way, from 7 Learnington Road to 57 Nottinghill Road.					
	ſ	0	10	02115	Easterly side. Westerly side.	21 21	11 13	9 9	4 4	02135 02135
4	6	8	10	02115	Nottingham Street, Dor., Public way, from 68 Bowdoin Avenue near Rosseter Street to opposite 37 Bullard Street.	14	4	4	3	02121
14 17 17 17	2 1 3 5	4 4 4 4	3 3 7 7	02121 02124 02124 02124	<b>Nottinghill Road,</b> Bri., Public way, from the junction of opposite 52 Blenford Road, 120 Colborne Road and 17 Melton Road to the junction of opposite 52 Blenford Road, 120 Colborne Road and 17 Melton Road					
					1 - 59 63 - 145, 2 - 104	21 21	13 11	9 9	4 4	02135 02135
16	10	3	7	02122	<b>Noyes Place,</b> B.P., Private way, from 130 Salem Street to northwesterly.	3	4	1	1	02113
	18 18 18 4 14 17 17 17	$ \begin{array}{cccccccccccccccccccccccccccccccccccc$	$ \begin{array}{cccccccccccccccccccccccccccccccccccc$	$ \begin{array}{cccccccccccccccccccccccccccccccccccc$	$\begin{array}{cccccccccccccccccccccccccccccccccccc$	<ul> <li>Notre Dame Street, Rox., Public way, from 15 Bragdon Street to 30 Dimock Street.</li> <li>Notre Dame Street, Rox., Public way, from 15 Bragdon Street to 30 Dimock Street.</li> <li>Notre Dame Street, Rox., Public way, from 15 Bragdon Street to 30 Dimock Street.</li> <li>Notringham Path, Bri., Public way, from 7 Leamington Road to 57 Nottinghill Road. Easterly side.</li> <li>Nottingham Street, Dor., Public way, from 68 Bowdoin Avenue near Rosseter Street to opposite 37 Bullard Street.</li> <li>Nottinghill Road, Bri., Public way, from the junction of opposite 52 Blenford Road, 120 Colborne Road and 17 Melton Road.</li> <li>14 2 4 7 02124</li> <li>5 4 7 02124</li> <li>7 5 4 7 02124</li> <li>7 63 - 145, 2 - 104</li> <li>*Noyes Place, B.P., Private way, from 130 Salem Street to northwesterly.</li> </ul>	18205802136Notre Dame Street, Rox., Public way, from 15 Bragdon Street to 30 Dimock Street.1118165802136*Nott Street, H.P., Private way, from opposite $87$ Fairmount Avenue to northeasterly.1818165802136Nottingham Path, Bri., Public way, from 7 Leamington Road to 57 Nottinghill Road. Easterly side.214681002115Nottingham Street, Dor., Public way, from 68 Bowdoin Avenue near Rosseter Street to opposite 37 Bullard Street.211424302124021241417347021240212414175470212402124171754702124021241418Nottinghill Road, Bri., Public way, from 68 Bowdoin Avenue near Rosseter Street to opposite 52 Blenford Road, 120 Colborne Road and 17 Melton Road. $1 - 59$ $63 - 145, 2 - 104$ 21*Noyes Place, B.P., Private way, from 130 Salem Street to northwesterly.3	18       20       5       8       02136       Notre Dame Street, Rox., Public way, from 15 Bragdon Street to 30 Dimock Street.       11       4         18       19       5       8       02136       *Nott Street, H.P., Private way, from opposite 87 Fairmount Avenue to northeasterly.       18       13         18       16       5       8       02136       Nottingham Path, Bri., Public way, from 7 Learnington Road to 57 Nottinghill Road. Easterly side.       21       11       4         4       6       8       10       02115       Nottingham Street, Dor., Public way, from 68 Bowdoin Avenue near Rosseter Street to opposite 37 Bullard Street.       14       4         14       2       4       3       02124       Nottinghill Road, Bri., Public way, from 68 Bowdoin Avenue near Rosseter Street to opposite 37 Bullard Street.       14       4         14       2       4       7       02124       Nottinghill Road, Bri., Public way, from the junction of opposite 52 Blenford Road, 120 Colborne Road and 17 Melton Road.       12       13         15       63 - 145, 2 - 104       21       11       *Noyes Place, B.P., Private way, from 130 Salem Street to northwesterly.       3       4	Notre Dame Street, Rox., Public way, from 15 Bragdon Street to 30 Dimock Street.114618195802136*Nott Street, H.P., Private way, from opposite $87$ Fairmount Avenue to northeasterly.1813518165802136Nottingham Path, Bri., Public way, from 7 Learnington Road to 57 Nottinghill Road. Easterly side.211194681002115Nottingham Street, Dor., Public way, from 68 Bowdoin Avenue near Rosseter Street to opposite 37 Bullard Street.14441424302121 17Nottinghill Road, Bri., Public way, from 68 Bowdoin Avenue near Rosseter Street to opposite 52 Blenford Road, 120 Colborne Road and 17 Melton Road. $1 - 59$ 21139*Noyes Place, B.P., Private way, from 130 Salem Street to northwesterly.341	Notre Dame Street, Rox., Public way, from 15 Bragdon Street to 30 Dimock Street.11461018195802136*Nott Street, H.P., Private way, from opposite 87 Fairmount Avenue to northeasterly.18135818165802136Nottingham Path, Bri., Public way, from 7 Leamington Road to 57 Nottinghill Road. Easterly side.2111944681002115Nottingham Street, Dor., Public way, from 68 Bowdoin Avenue near Rosseter Street to opposite 37 Bullard Street.144431424302124 1734702124144431754702124 17Nottinghill Road, Bri., Public way, from the junction of opposite 52 Blenford Road, 120 Colborne Road and 17 Melton Road. 1 - 59211394*Noyes Place, B.P., Private way, from 130 Salem Street to northwesterly.3411



Street	Wd	Prec	Dist	PW	D Zip	Street	Wd	Prec	Dist	PW	D Zip
<b>O Street,</b> S.B., Public way, from 1794 Columbia Road to between 861 and 881 East						<b>Oak Street,</b> H.P., Public way, from 1280 Hyde Park Avenue to near 74 Maple Street.	18	18	5	8	02136
First Street. 1 - 73, 2 - 74 75 - 167 76 - 168 169 - 175, 170 - 176	6 6 7	7 8 9 1	2 2 2 2	5 5 5 5	02127 02127 02127 02127	<ul> <li>Oak Street West, B.P., Public way, from Tremont Street at Shawmut Avenue to opposite 860 Washington Street.</li> <li>Oakcrest Road, H.P., Public way, from 60</li> </ul>	3	8	2	1	02116
<b>*O Street Place,</b> S.B., Private way, from 151 O Street to westerly.	6	8	2	5	02127	Ralston Road at 126 Taunton Avenue to near 797 River Street at 4 Tileston Street.	18	5	7	8	02126
<b>*O'Brien Court,</b> Chsn., Private way, from Medford Street between Corey Street and Decatur Street to southwesterly.	2	2	1	1	02129	<b>Oakdale Street,</b> W.R., Public way, from 282 Lamartine Street to approximately 587 feet southwest of Lawndale Terrace.	19	6	6	2	02130
O'Callaghan Way, S.B. Note; see Monsignor Dennis F. O'Callaghan						<b>*Oakdale Terrace,</b> W.R., Private way, from 19 Oakdale Street to northwesterly.	19	6	6	2	02130
Way. O'Connell Road, Dor., Public way, from 15 Valley Road to 992 Washington Street.	17	4	3	7	02124	*Oak Hill Avenue, Dor., Private way, from 197 West Selden Street to approximately 111 feet northwesterly.	18	2	4	7	02126
O'Connell Way, B.P. Note; see William Cardinal O'Connell Way.			-			<b>Oakhurst Street,</b> Dor., Public way, from 18 Boyden Street to opposite 6 Lyford Street.	14	10	4	7	02124
O'Connor Way, S.B. Note; see Major Michael J. O'Connor Way.						*Oakland Court, Dor., Private way, from 926 Cummins Highway to northwesterly.	18	21	5	8	02126
O'Donnell Square, Dor. Note; see Monsignor John J. O'Donnell						*Oakland Park, Rox., Private way, from 16 Oakland Street to southwesterly.	11	2	7	10	02119
Square. O'Donnell Terrace, Dor., Public way, from						<b>*Oakland Place,</b> Bri., Private way, from 47 Oakland Street to northeasterly.	22	10	9	4	02135
opposite 321 Centre Street to approximately 230 feet northwesterly. O'Higgins Circle, Bri.	16	4	3	7	02122	<b>Oakland Street,</b> Bri., Public way, from opposite 251 Faneuil Street to 445 Washington Street.	22	10	9	4	02135
Note; see Bernardo O'Higgins Circle. *O'Leary Way, W.R., Private way, from						<b>Oakland Street,</b> Rox., Public way, from opposite 91 Thornton Street to 2691					
Morton Street between Arborway and Forest Hills Street to northeasterly.	11	8	6	2	02130	Washington Street. Odd Even	9 11	5 2	7 7	10 10	02119 02119
<b>*O'Meara Court,</b> Chsn., Private way, from 162 Medford Street to O'Reilly Way between Monument Street and Tufts Street.						<b>Oakley Street,</b> Dor., Public way, from 69 Bowdoin Street to 359 Geneva Avenue.	15	5	4	3	02124
Odd Even	2 2	2 4	1 1	1 1	02129 02129	Oakman Street, Dor., Public way, from near and opposite 21 Taylor Street to 41 Walnut	16	10	2	7	02122
<b>O'Neil Place,</b> Bri., Private way, from 44 Winship Street to southeasterly.	22	3	9	4	02135	Street. Oakmere Street, W.R., from 84 Northdale	16	10	3	7	02122
O'Neill Street, S.B. Note; see James O'Neill Street.						Road to 320 Spring Street at 1436 Veterans of Foreign Wars Parkway. Public way, from 320 Spring Street at 1436					
<b>*O'Reilly Way</b> , Chsn., Private way, from 17 Polk Street to 10 Tufts Street. <b>Note;</b> there is a branch to O'Reilly Way, from O'reilly Way Courts to 153 Bunker Hill						Veterans of Foreign Wars Parkway to opposite 95 Eastwood Circuit. *Private way, from 95 Eastwood Circuit to 84 Northdale Road.	20	16	6	6	02132
Street. 1 - 47, 2 - 48 57 - 127, 58 - 128	2 2	2 4	1 1	1 1	02129 02129	<b>Oakridge Street,</b> Dor., Public way, from 81 Gallivan Boulevard to 1130 Morton Street.	17	12	3	7	02126
<b>*Oak Place,</b> H.P., Private way, from 57 Business Street to northwesterly.	18	19	5	8	02129	<b>Oakton Avenue,</b> Dor., Public way, from 676 Adams Street to opposite 29 Plain Street.	16	9	3	7	02122
*Oak Road, W.R., Private way, from near and opposite 50 Birch Road to 145 Cottage Road.		15	6	6	02132	<b>*Oakview Avenue,</b> Rox., Private way, from 127 Marcella Street to northeasterly.	11	1	7	10	02119
<b>Oak Square,</b> Bri., at the junction of Bigelow Street, Faneuil Street and Washington Street.	22 4	4/7/13	9	4	02135	<b>Oakview Terrace,</b> W.R., Public way, from 424 Centre Street to approximately 488 feet southeast of 11 Belmore Terrace.	19	1	6	2	02130
<b>Oak Square Avenue,</b> Bri., Public way, from 324 Faneuil Street to 555 Washington Street.	22	7	9	4	02135	<b>Oakville Avenue,</b> Rox., Private way, from 61 St. James Street to northeasterly.	12	1	7	10	02119
<b>Oak Street,</b> B.P., Public way, from Tyler Street to 860 Washington Street.	3	8	2	1	02111	Oakwood Street, Dor., Public way, from 60 Norfolk Street to 43 Torrey Street.	12	8	, 4	7	02119
<b>Oak Street,</b> Chsn., Public way, from 383 Main Street to opposite 107 Russell Street.	2	6	1	1	02129	*Oakwood Street, H.P., Private way, from 15 Pinewood Street to 140 Wood Avenue.	18	6	5	8	02126

Street	Wd	Prec	Dist	PW	D Zip	Street	Wd	Prec	Dist	PW	D Zip
<b>Ocean Street,</b> Dor., Public way, from opposite 121 Ashmont Street to 55 Welles Avenue.	17	9	4	7	02124	<b>*Olive Street</b> , Bri., Private way, from 23 Brock Street to approximately 263 feet northeasterly.	22	10	9	4	02135
<b>Ocean View Drive,</b> Dor., Private way, from Harbor Point Boulevard to South Point Drive.	13	3	3	5	02125	Oliver Street, B.P., Public way, from Milk	22	10	,	-	02155
<b>Ogden Street,</b> Dor., Public way, from 16 Fairmount Street and opposite 882 Washington Street to approximately 18 feet southeast of 179 Wilmington Avenue.	17	4	3	7	02124	Street between Batterymarch Street and Pearl Street at Liberty Square to 55 Purchase Street. 1 - 49 2 - 10 12 - 131	3 3 3	6 6 6	1 1 1	1 1 1	02110 02109 02110
<b>Old Road,</b> Dor., Public way, from 4 Glenway Street to near 21 Columbia Road at Michigan Avenue.	14	3	4	3	02121	<b>Olmstead Street,</b> W.R., Public way, from 14 Forest Hills Street to 44 Peter Parley Road.	11	5	7	2	02130
Old Atlantic Avenue, B.P., Public way, from Milk Street to 237 State Street. Note; this is a remaining portion of Atlantic Avenue, at its original location, before Atlantic Avenue was relocated, in "1971".	3	6	1	1	02109	Olney Street, Dor., Public way, from 200 Bowdoin Street to 42 Rosseter Street. 1 - 63, 2 - 100 67 - 109 111 - 133, 112 - 128	15 14 14	2 1 4	1 4 4	3 3 3	02121 02121 02121
<b>Old Colony Avenue</b> , Dor., S.B., Public way, from opposite 285 Dorchester Avenue to Mt.						<b>Onslow Terrace,</b> S.B., Private way, from 705 East Fifth Street to southerly.	6	8	2	5	02127
Vernon Street under Columbia Road. <b>Note;</b> the portion of Old Colony Avenue, from a point approximately 175 feet north of						<b>Opera Place,</b> Rox., Public way, from 337 Huntington Avenue to 122 St. Stephen Street.	4	8	7	10	02115
Preble Street to Mt. Vernon Street under Columbia Road, is under the care, control and custody of the D.C.R.						<b>Ophir Street,</b> W.R., Public way, from 98 Brookside Avenue to 3283 Washington Street.	11	6	6	6	02130
1 - 267, 96 - 240 2 - 48 54 - 90 242 - 290, 279 - 289 291 - 515	7 6 6 7 7	5 1 2 6 7	2 2 2 2 2 2	5 5 5 5 5	02127 02127 02127 02127 02127 02127	Orange Street, W.R., Public way, from 59 Walworth Street to 778 West Roxbury Parkway. 1 - 39, 2 - 40 72 - 196, 75 - 191	20 20	2 9	5 5	6 6	02131 02131
Old Colony Terrace, Dor., Public way, from 279 Savin Hill Avenue to near 285 William T. Morrissey Boulevard.	, 7	4	2	3	02127	*Orchard Avenue, W.R., Private way, from between 1 Lennoco Road and 75 Orchardhill Road to approximately 178 feet southeasterly.	11	8	6	2	02130
<b>Oldfields Road,</b> Dor., Public way, from 180 Columbia Road to Normandy Street between Geneva Avenue and Stanwood Street.	14	1	4	3	02121	<b>Orchard Road,</b> Bri., Public way, from 121 Corey Road to the Boston and Brookline Boundary Line.	21	12	9	4	02146
<b>Old Harbor Street,</b> S.B., Public way, from 1306 Columbia Road to 142 Dorchester		-		-		*Orchard Street, H.P., Private way, from 49 Taunton Avenue to near 15 Trelawney Street.	18	6	5	8	02126
Street. Old Ironsides Way, Chsn., Public way, from opposite 110 Medford Street to opposite 170	7	4	2	5	02127	Orchard Street, W.R., Public way, from 891 Centre Street to 122 Pond Street. Odd Even	19 19	8 9	6 6	2 2	02130 02130
Medford Street. Old Landing Way, Chsn., Public way, from	2	2	1	1	02129	<b>*Orchardale Street,</b> Dor., Private way, from 58 Westville Street to northwesterly.	15	5	4	3	02124
opposite 74 Medford Street to 87 Medford Street. Old Morton Street, Dor., Public way, from	2	2	1	1	02129	Orchardfield Street, Dor., Public way, from 1386 Dorchester Avenue to 117 Freeport					
1193 Morton Street, S.B., Public way, from Old Sleeper Street, S.B., Public way, from	17	14	3	7	02126	Street. Orchardhill Road, W.R., Public way, from	15	6	3	3	02122
Northern Avenue to below Seaport Boulevard. <b>Note;</b> this is a remaining portion of Sleeper						Arborway at Morton Street to 1 Lennoco Road.	11	8	6	2	02130
Street, at its original location, before Sleeper Street was relocated in "2012".	6	1	2	5	02210	Orchard Park Street, Rox., Public way, from 25 Ambrose Street to 140 Eustis Street.	8	3	7	10	02119
<b>Old Trail Road,</b> W.R., from Playstead Road to the Seaver Street entrance to Franklin Park. <b>Note;</b> this is a park road, within Franklin						Ordway Place, B.P., Private way, from Province Court to 347 Washington Street.	3	6	1	1	02108
Park, this road, is under the care, control and custody of the City of Boston Parks and Recreation Department.	12	7	7	2	02125	<b>Organ Park Street,</b> W.R., Public way, from 12 Catherine Street to approximately 95 feet southeast of 67 Meyer Street.	19	12	6	10	02131
<b>Oleander Street,</b> Dor., Public way, from 77 Alexander Street to 72 Magnolia Street.	13	4	7	3	02125	<b>Orient Avenue,</b> E.B., Public way, from Faywood Avenue near 255 Orient Avenue to 10 Walley Street.					
<b>Oliva Road,</b> Bri., Public way, from 28 Brooks Street to 18 Ranelegh Road.	22	11	9	4	02135	Odd Even	1 1	14 13	1 1	9 9	02128 02128

Street	Wd	Prec	Dist	PW	D Zip	Street	Wd	Prec	Dist	PW	D Zip
*Oriole Drive, W.R., Private way, from Falcon Lane to approximately 115 feet easterly.	14	9	4	7	02124	<b>*Osgood Court,</b> Rox., Private way, from 2641 Washington Street to northwesterly.	9	5	7	10	02119
Oriole Street, W.R., Public way, from opposite 19 Emmonsdale Road to 267 Park Street. 1 - 29	20	11	6	6	02132	*Osprey Way, W.R., Private way, from Kingbird Road to approximately 146 feet southeast of Sandpiper Lane.	14	9	4	7	02124
2 - 78, 37 - 77 <b>Orkney Road,</b> Bri., Public way, from 42 Strathmore Road to 7 Sutherland Road.	20 21	14 14	6 9	6 4	02132 02146	Oswald Street, Rox., from 91 Calumet Street to 152 Parker Hill Avenue. Public way, from 91 Calumet Street to 99 Hillside Street.					
<b>Orlando Street,</b> Dor., from 114 Almont Street to southwest of Newcastle Street. Public way, from 114 Almont Street to approximately 617 feet southwesterly and						Private way, from 108 Hillside Street to 152 Parker Hill Avenue. 1 - 13, 2 - 14 17 - Up, 18 - Up.	10 10	3 5	8 8	10 10	02120 02120
after an interval, from a point approximately 491 feet northeast of 49 Messinger Street to approximately 130 feet southwest of 54 Messinger Street.						*Otis Place, B.P., Private way, from 49 Brimmer Street to opposite 165 Mt. Vernon Street.	5	5	8	1	02108
Private way, from a point approximately 617 feet southwest of 114 Almont Street to a point						*Otis Place, W.R., Private way, from 15 Rosecliff Street to southwesterly.	18	10	5	6	02131
approximately 491 feet northeast of 49 Messinger Street and after an interval, from a point approximately 130 feet southwest of 54 Messinger Street to southwest of Newcastle						<b>Otis Street,</b> B.P., Public way, from 64 Summer Street to 20 Winthrop Square at Winthrop Lane opposite 220 Devonshire Street.	3	6	1	1	02110
Street. 1 - 119, 2 - 120 121 - 163, 130 - 170	18 18	3 21	5 5	7 7	02126 02126	Otisfield Street, Rox., Public way, from opposite 360 Blue Hill Avenue to 29 Gaston Street. Odd	12	2	7	10	02121
Orleans Street, E.B., Public way, from 68 Marginal Street to Porter Street between						Even	12 12	2 6	7 7	10 10	02121 02121
Bremen Street and Frankfort Street. 1 - 75, 2 - 184 81 - 183	1 1	3 2	1 1	9 9	02128 02128	<b>Outlook Road,</b> Dor., Public way, from 1 Duke Street and 52 Ormond Street to opposite 48 Hillsboro Road.	14	14	4	7	02126
<b>Ormond Street,</b> Dor., Public way, from 25 Wellington Hill Street to 115 Wellington Hill Street.						<b>Overland Street</b> , B.P., Public way, from 99 Brookline Avenue to Maitland Street at Yawkey Way.	21	1	8	1	02215
1 - 165, 50 - 132 2 - 38	14 14	14 8	4 4	7 7	02126 02126	*Overlook Road, W.R., Private way, from 180 Cottage Road to 47 Stimson Street.	20	15	6	6	02132
*Orne Street, Dor., Private way, from 596 Adams Street to 10 Auriga Street.	16	7	3	7	02122	<b>Owen Street,</b> Dor., Public way, from 969 Morton Street to opposite 29 Tiverton Road.	18	1	4	7	02126
<b>*Orton-Marotta Way</b> , S.B., Private way, from opposite 30 B Street to 174 D Street.						Owencroft Road, Dor., Public way, from 11		1	-		
6 - 55, 66 - 90 114 - 139, 162 - 187	6 6	1 2	2 2	5 5	02127 02127	Croftland Avenue to 252 Gallivan Boulevard. *Oxford Place, B.P., Private way, from 28	17	4	3	7	02124
<b>Oscar Street,</b> Rox., Public way, from 738 Parker Street to Terrace Street between Alleghany Street and Gore Street.	10	5	8	10	02120	Harrison Avenue to opposite 24 Oxford Street.	3	8	2	1	02111
Osceola Street, H.P., Public way, from 746	10	5	0	10	02120	<b>Oxford Street,</b> B.P., Public way, from 58 Beach Street to 73 Essex Street.	3	8	2	1	02111
River Street to approximately 80 feet southeast of 137 Belnel Road at the Neponset River Reservation.	18	5	5	8	02126	<b>Oyster Bay Road,</b> Dor., Private way, from Ocean View Drive to Ocean View Drive.	13	3	3	3	02125



Street	Wd	Prec	Dist	PWE	) Zip	Street	Wd	Prec	Dist	PWI	) Zip
P Street, S.B., Public way, from near 1836 Columbia Road to near 891 East First Street. 1 - 69 2 - 142, 73 - 157	6 6	7 9	2 2	5 5	02127 02127	<ul> <li>Park Drive, B.P., Public way, from opposite 1209 Boylston Street to between 100 and 120 Mountfort Street.</li> <li>Note; the portion of Park Drive, from 879 Beacon Street to opposite 1209 Boylston</li> </ul>					
Pacific Street, S.B., Public way, from 491 East Fourth Street to 14 Thomas Park. Odd Even	7 7	4 3	2 2	5 5	02127 02127	Street, is under the care, control and custody of the D.C.R. 1 - 51 161 - 169, 440 - 522	5 21	2	8	1	02215 02215
<b>Packard Avenue,</b> Dor., Public way, from near and opposite 81 Pleasant Hill Avenue to 70 St. Gregory Street.	17	4	3	7	02124	497 - 519 <b>*Park Front Road,</b> W.R., Private way, from Peak Hill Road at 392 West Roxbury	21	2	8	1	02215
Page Street, Dor., Public way, from 105 Glenway Street to 80 McLellan Street.	14	6	4	3	02121	Parkway to Weld Street at 368 West Roxbury Parkway.	20	6	6	6	02132
*Page Terrace, Dor., Private way, from between 2 and 18 Page Street to approximately 180 feet southeasterly.	14	6	4	3	02121	<ul><li>Park Lane, S.B., from D Street to Harborview Lane.</li><li>Note; this lane, is under the care, control and custody of the M.P.A.</li></ul>	6	1	2	5	02210
<b>Page's Court,</b> S.B., Private way, from 255 Athens Street to southwesterly.	6	3	2	5	02127	Park Lane, W.R., Public way, from Park Lane Footway to 489 Walnut Avenue.	11	5	- 7	2	02130
Paine Street, W.R., Public way, from near 688 Canterbury Street to 347 Walk Hill Street.	18	7	5	2	02131	Park Lane Drive, W.R., Private way, from 502 Baker Street to southwesterly.	20	17	6	2	02130
<b>Paisley Park</b> , Dor., Public way, from near 27 Bourneside Street to 17 Upland Avenue.	16	1	3	7	02124	Park Lane Footway, W.R., Public way, from 18 Park Lane to 28 Olmstead Street.	11	5	7	2	02132
Palace Road, Rox., Public way, from 280 Fenway to 177 Longwood Avenue.	4	10	8	10	02115	*Park Place, W.R., Private way, from 8 Myrtle Street to southwesterly.	19	5	6	6	02130
<b>*Palermo Street,</b> E.B., Private way, from Austin Avenue at the rear of 1181 Bennington Street to 2 Lawn Avenue.	1	12	1	9	02128	<b>Park Plaice,</b> B.P., Public way, from Eliot Street to 201 Stuart Street.	5	1	2	1	02116
<b>*Palfrey Street,</b> W.R., Private way, from 165 Brown Avenue to 6 Rowe Street.	19	10	5	2	02131	<b>Park Plaza,</b> B.P., Public way, from 50 Arlington Street to 1 Charles Street South Street.	5	1	2	1	02116
Palmer Street, Rox., Public way, from 1127Harrison Avenue to opposite 2235Washington Street at 2 Warren Street.	8	4	7	10	02119	Park Street, B.P., Public way, from near 22 Beacon Street to 119 Tremont Street. 1 - 11, 2 - 8	3	6	1	1	02108
*Pama Gardens, Bri., Private way, from 224 Foster Street to approximately 225 feet southeasterly.	22	9	9	4	02135	The Boston Common. Park Street, Chsn., Public way, from 10 City	5	3	8	1	02111
<ul> <li>Pappas Way, S.B., from 426 East First Street to 655 Summer Street.</li> <li>Note; this way, is under the care, control and custody of the M.P.A.</li> </ul>	6	4	2	5	02127	Square to 12 Common Street. <b>Park Street,</b> Dor., Public way, from 255 Freeport Street to approximately 55 feet southwest of 33 Norwell Street at the M.B.T.A. Railroad.	2	1	1	1	02129
<b>Paragon Road,</b> W.R., Public way, from 18 Glenhaven Road to 39 Northdale Road.	20	16	6	6	02132	1 - 101, 2 - 96 98 - 198, 103 - 199	16 16	2 1	3 3	7 7	02122 02122
<ul> <li>*Paris Place, E.B., Private way, from 137 Paris Street to southeasterly</li> <li>Paris Street, E.B., Public way, from 187</li> </ul>	1	4	1	9	02128	200 - 258, 201 - 265 293 - 297 272 - 428, 331 - 411 413 - 615	16 17 17 17	1 2 3 1	3 3 3 3	7 7 7 7	02124 02124 02124 02124
Bennington Street, E.B., Fublic Way, Itoli 187 Bennington Street near 150 Putnam Street to George R. Visconti Road and after an interval, from near 97 Porter Street to 176 Sumner Street.						494 - 616 <b>Park Street,</b> H.P., Public way, from 117 Arlington Street to 41 Westminster Street.	17	3 14	3	7 8	02124 02136
1 - 39, 2 - 40 41 - 153, 42 - 150 161 - 337, 166 - 322	1 1 1	3 4 5	1 1 1	9 9 9	02128 02128 02128	<b>Park Street,</b> W.R., Public way, from 60 Montview Street to 70 Robin Street. 1 - 125, 2 - 120	20	12	6	6	02132
Parish Street, Dor., Public way, from Winter Street between Adams Street, East Street and Church Street to approximately 208 feet						133 - 259, 140 - 334 267 - 329 340 - 396, 349 - 397	20 20 20	11 14 10	6 6 6	6 6 6	02132 02132 02132
southeasterly.	15	4	3	3	02122	<b>Park Street Place,</b> B.P., Private way, from 8 Park Street to northeasterly.	3	6	1	1	02108
						<b>Park Terrace,</b> W.R., Public way, from 230 Park Street to approximately 195 feet northeasterly.	20	11	6	6	02132
						<b>Parker Street,</b> Chsn., Public way, from 103 Cambridge Street to near 64 Perkins Street.	2	7	1	1	02129

Street	Wd	Prec	Dist	PWI	D Zip	Street	Wd	Prec	Dist	PW	D Zip
<b>*Parker Street,</b> H.P., Private way, from opposite 46 Oakwood Street to 186 Wood Avenue.	18	6	5	8	02136	<b>*Parrott Street,</b> H.P., Private way, from 41 Austin Street to 52 Summer Street.	18	12	5	8	02136
Parker Street, Rox., Public way, from 90 Bickford Street to 450 Huntington Avenue.	10	0	5	0	02150	<b>Parsons Street</b> , Bri., Public way, from 372 North Beacon Street to 419 Washington Street.					
419 - 579, 420 - 580 586 - 692	4 9	9 4	7 7	10 10	02115 02120	1 - 65, 2 - 30 36 - 52	22 22	3 10	9 9	4 4	02135 02135
601 - 619	10	1	8	10	02120	56 - 146, 73 - 159	22	12	9	4	02135
631 - 765 698 - 890, 767 - 841	$     10 \\     10 $	2 5	8 8	10 10	02120 02120	154 - 278, 175 - 277	22	11	9	4	02135
892 - 964, 921 - 925 <b>Parker Hill Avenue,</b> Rox., Public way, from	10	7	6	10	02130	<b>*Partridge Place,</b> Rox., Private way, from 433 Dudley Street to southwesterly.	8	5	7	3	02119
834 Huntington Avenue to 813 Parker Street.	10	0	0	10	02120	<b>Partridge Street</b> , W.R., Public way, from 64 La Grange Street to opposite 38 Maplewood					
1 - 81 2 - 126	10 10	8 4	8 8	10 10	02120 02120	Street.	20	19	6	6	02132
85 - 279, 130 - 280 <b>Parker Hill Terrace,</b> Rox., Public way, from	10	5	8	10	02120	<b>Pasadena Road,</b> Dor., Public way, from 534 Blue Hill Avenue to 72 Columbia Road.	14	3	4	3	02121
43 Parker Hill Avenue to approximately 174	10	5	6	10	02120	Patten Street, W.R., Public way, from 15					
feet northwesterly.	10	5	6	10	02120	Bourne Street to 176 Hyde Park Avenue. 1 - 71, 2 - 80	19	7	6	2	02130
Parklawn Road, W.R., Public way, from between 123 and 137 Church Street to 350						75 - 81	19	12	6	2	02130
Veterans of Foreign Wars Parkway.	20	19	6	6	02132	Patterson Street, Dor., Public way, from near					
Parkman Drive, W.R. Note; see Francis W. Parkman Drive.						309 Gallivan Boulevard to approximately 214 feet southeast of 10 Brookvale Street.	16	11	3	7	02124
<b>*Parkman Place,</b> Dor., Private way, from 34 Parkman Street to northwesterly.	16	1	3	7	02122	Patterson Way, S.B., Public way, from opposite 244 East Eighth Street to opposite	_	-		_	
<b>Parkman Street,</b> B.P., Public way, from 18 Blossom Street to North Grove Street.	3	5	8	1	02114	287 Old Colony Avenue. Paul Place, B.P., Public way, from 120 Herald	7	5	2	5	02127
Parkman Street, Dor., Public way, from 1590	5	5	0	1	02114	Street to Millicent Way and to opposite 112 Shawmut Avenue.	5	1	2	1	02118
Dorchester Avenue to 44 Sturtevant Street. 1 - 51, 2 - 54	16	1	3	7	02122	Paula Road, Dor., from 45 Clearwater Drive					
65 - 81, 70 - 84	16	2	3	7	02122	to approximately 370 feet northeasterly. Public way, from 45 Clearwater Drive to					
*Parkside Drive, W.R., Private way, from 30						approximately 200 feet northeasterly.					
Avon Street to approximately 180 feet northeast of 11 Furnival Road.	19	2	6	6	02130	*Private way, from the end of the public way to approximately 170 feet northeasterly.	17	14	3	7	02126
Parkson Street, H.P., Public way, from 41						Paulding Street, Rox., Public way, from 74					
Clifford Street to opposite 1881 Hyde Park Avenue.	18	20	5	8	02136	Dale Street to approximately 189 feet southwesterly.	12	3	7	10	02119
Parkton Road, W.R., Public way, from 79	10	20	5	0	02150	Paul Gore Street, W.R., Public way, from 416	12	5	/	10	02117
Perkins Street to 89 Perkins Street.	10	9	6	2	02130	Centre Street to 155 Lamartine Street.	10	1	6	•	00100
Park Vale Avenue, Bri., Public way, from 174	21	5	0	4	02124	1 - 117, 2 - 114 120 - 152, 127 - 153	19 19	1 4	6 6	2 2	02130 02130
Brighton Avenue to 15 Glenville Avenue. Park View Street, Rox., Public way, from 112	21	5	9	4	02134	*Paul Gore Terrace, W.R., Private way, from 80 Paul Gore Street to northeasterly.	19	1	6	2	02130
Hutchings Street to 84 Seaver Street. Odd	12	9	7	10	02121	Paulman Circle, W.R., Public way, from 35	19	1	0	Z	02130
Even	12	9 7	7 7	10	02121	Church Street to approximately 270 feet					
*Parkway, W.R., Private way, from 64				_		northeasterly.	20	6	6	6	02132
American Legion Highway to southeasterly.	14	9	4	7	02124	Paul Revere Mall, B.P., bounded by Charter Street, Hanover Street, Tileston Street and					
<b>Parkwood Terrace,</b> W.R., Public way, from 244 Jamaicaway to 55 Parkton Road.	10	9	6	2	02130	Unity Street.	3	1	1	1	02113
*Parley Avenue, W.R., Private way, from 584 Centre Street to opposite 68 Rockview Street.	19	5	6	2	02130	Paul Sullivan Way, B.P., Public way, from 363 Albany Street to 450 Harrison Avenue.	3	7	2	1	02118
*Parley Vale, W.R., Private way, from	17	0	Ū	-	02150	Paxton Street, Dor., Public way, from 939					
opposite 19 Parley Avenue to 46 Parley	10	~	(	2	02120	Blue Hill Avenue to near 332 Harvard Street. Odd	14	9	4	7	02124
Avenue.	19	5	6	2	02130	Even	14	11	4	7	02124
Parmelee Street, B.P., Public way, from 655 Massachusetts Avenue to 115 Northampton						*Payne Street, Dor., Private way, from 54 Houghton Street to easterly.	16	5	3	7	02122
Street.	8	2	2	1	02118	Payson Avenue, Dor., Public way, from 25	10	2	5	,	
<b>Parmenter Street,</b> B.P., Public way, from 266 Hanover Street to 105 Salem Street.	3	3	1	1	02113	Glendale Street to 33 Hancock Street.	15	1	3	3	02125
						1					

Street	Wd	Prec	Dist	PW	D Zip	Street	Wd	Prec	Dist	PW	D Zip
<b>*Payson Place,</b> Chsn., Private way, from 9 Elm. Street to southeasterly.	2	5	1	1	02129	<b>Penhallow Street,</b> Dor., Public way, from 11 Mather Street to 115 Melville Avenue.	17	6	4	7	02124
Payson Road, W.R., Public way, from 61 Hackensack Road to the Boston and	•	ŕ	ŕ	ć	001/7	Odd Even	17 16	6 3	4 3	7 7	02124 02124
Brookline Boundary Line. Peabody Circle, W.R.	20	6	6	6	02167	<b>Peninsula Place,</b> Dor., Private way, from Harbor Point Boulevard to North Point Drive.	13	3	3	3	02125
Note; see Robert S. Peabody Circle. *Peabody Place, W.R., Private way, from 217						<b>Penniman Street,</b> Bri., Public way, from 90 Braintree Street to 100 Hano Street.	22	2	9	4	02146
Lamartine Street to northwesterly. Peabody Square, Dor., at the junction of	19	4	6	2	02130	<b>Peoples Baptist Place,</b> B.P., Public way, from 830 Tremont Street to approximately 90 feet					
Ashmont Street, Dorchester Avenue and Talbot Avenue.	17	9	4	7	02124	southeasterly. Pequot Street, Rox., Public way, from 41	9	3	7	1	02118
<b>Peaceable Street,</b> Bri., Public way, from 24 Academy Hill Road to 29 Winship Street.	22	3	9	4	02135	Calumet Street to opposite 19 Wait Street. Odd Even	$10 \\ 10$	4	8 8	10 10	02120 02120
<b>Peacevale Road,</b> Dor., Public way, from 116 Norfolk Street to approximately 793 feet southeasterly.	17	8	4	7	02124	*Perabo Terrace, W.R., Private way, from 205 Park Street to southwesterly.	20	11	6	6	02132
Peak Hill Road, W.R., Public way, from	1,	0	·	,	02121	<b>Percival Place,</b> E.B., Private way, from 106 Orleans Street to northwesterly.	1	3	1	9	02128
opposite 58 Cerdan Avenue to 392 West Roxbury Parkway at Park Front Road.	20	6	6	6	02131	<b>Percival Street,</b> Dor., Public way, from near 309 Bowdoin Street to approximately 251					
<b>Pearl Street,</b> B.P., Public way, from opposite 100 Milk Street to near 125 Purchase Street.	3	6	1	1	02110	feet southeast of 14 Marie Street at Ronan Park. 1 - 39, 2 - 44	15	2	2	2	02122
Pearl Street, Chsn., Public way, from 105 High Street to 296 Medford Street. 1 - 105, 22 - 104	2	5	1	1	02129	41 - 49, 46 - 68	15 15	3 9	3 3	3 3	02122
2 - 18	2 2	6	1	1	02129	<b>Perham Street,</b> W.R., Public way, from 914 Veterans of Foreign Wars Parkway to approximately 323 feet southeast of 24 Ivory					
Pearl Street, Dor., Public way, from 1051 Dorchester Avenue to 48 Pleasant Street. Odd	13	8	3	3	02125	Street at the M.B.T.A. Railroad. 1 - 199, 2 - 198	20	13	6	6	02132
Even Pearl Street Place, Chsn., Private way, from	13	9	3	3	02125	200 - 320, 201 - 325 <b>Perkins Avenue,</b> H.P., Public way, from	20	17	6	6	02132
90 Pearl Street to northwesterly.	2	5	1	1	02129	opposite 87 Child Street to 1369 River Street. <b>Perkins Street,</b> Chsn., Public way, from	18	12	5	8	02136
<b>Peirson Street,</b> Rox., Public way, from Allerton Street between Pompeii Street and Rusfield Street to 953 Massachusetts Avenue.	8	6	7	10	02119	Clinton Place at the M.B.T.A. Railroad to the Boston and Somerville Boundary Line.	2	7	1	1	02129
<b>Pelham Street,</b> B.P., Public way, from 342 Shawmut Avenue to 1421 Washington Street.	2	7	2	1	02119	<b>Perkins Street,</b> Rox., W.R., Public way, from between 397 and 401 Centre Street to the Boston and Brookline Boundary Line.					
Odd Even	3 9	1	2 2	1	02118 02118	<b>Note;</b> the portion of Perkins Street, from Francis Parkman Drive to the Jamaicaway, is					
<b>*Pelham Terrace,</b> B.P., Private way, from Pelham Street to northeasterly.	3	7	2	1	02118	under the care, control and custody of the D.C.R. 1 - 199	10	9	6	2	02130
Pelton Street, W.R., Public way, from 258 Park Street to 651 West Roxbury Parkway.	20	11	6	6	02122	2 - 320, 205 - 399 330 - 400	10 19 19	3 2	6 6	2 2 2	02130 02130 02130
1 - 17, 2 - 44 21 - 43	20 20	11 10	6 6	6 6	02132 02132	<b>Perrin Street,</b> Rox., Public way, from 93 Moreland Street to opposite 37 Waverly					
<b>Pembroke Street,</b> B.P., Public way, from 2 Columbus Square at Warren Avenue to 669 Tremont Street.						Street. Perry Street, B.P., Public way, from opposite	12	4	7	10	02119
82 -130, 85 - 133 135 - 141	4 4	3 4	2 2	1 1	02118 02118	490 Harrison Avenue to 1226 Washington Street.	3	7	2	1	02118
<b>Pender Street,</b> W.R., Public way, from opposite 110 Dent Street to 548 La Grange Street.						<b>Pershing Road,</b> W.R., Public way, from 475 Centre Street to opposite 35 Pond View Avenue.	19	3	6	2	02130
Odd Even	20 20	12 13	6 6	6 6	02132 02132	<b>Perth Street,</b> Dor., Public way, from 60 Fayston Street to 173 Quincy Street.	13	1	7	3	02121
Penfield Street, W.R., Public way, from opposite 119 Belgrade Avenue to 75 Birch						Perthshire Road, Bri., Public way, from 52	1.5	1	,	5	02121
Street.	20	2	5	6	02131	Dunboy Street to 53 Matchett Street. 1 - 47, 2 - 48 51 - 95, 54 - 96	22 22	7 13	9 9	4 4	02135 02135
						1					

Street	Wd	Prec	Dist	PW	D Zip	Street	Wd	Prec	Dist	PW	D Zip
<b>Peterborough Street,</b> B.P., Public way, from opposite 15 Park Drive to 235 Park Drive. 1 - 99, 2 - 100 105 - 137, 106 - 134	5 21	2 1	8 9	1 1	02215 02215	Pierce Street, H.P., Public way, from 28 Arlington Street to 60 Fairmount Avenue. 1 - 49, 2 - 96 61 - 127, 100 - 130	18 18	13 15	5 5	8 8	02136 02136
<b>Peter Parley Road,</b> W.R., Public way, from 495 Walnut Avenue to 3252 Washington Street.		_		_		<b>Pier 4 Boulevard,</b> S.B., Public way, from Pier 4 Place at Northern Avenue to Seaport Boulevard.	6	1	2	5	02210
Odd Even	11 11	5	6 7	2 2	02130 02130	*Pier 4 Place, S.B., Private way, from Pier 4 Boulevard to approximately 250 feet					
<b>Peters Street,</b> S.B., Public way, from 712 East Seventh Street to 713 East Sixth Street.	6	8	2	5	02127	northeasterly. <b>Pier Pont Road,</b> W.R., from Playstead Road to	6	1	2	5	02210
*Petrel Street, W.R., Private way, from 100 Maplewood Street to approximately 261 feet southwesterly.	20	3	6	6	02132	the Walnut entrance to Franklin Park. <b>Note;</b> this is a park road, within Franklin Park, this road, is under the care, control and custody of the City of Boston Parks and					
*Pevear Place, Rox., Private way, from 195 Dudley Street to southwest of 23 Warren Place.	12	1	7	10	02119	Recreation Department. Pierpont Road, W.R., Public way, from 100	12	7	7	6	02132
<b>Peverell Street,</b> Dor., Public way, from 32 Salcombe Street to 31 Sawyer Avenue.	13	9	3	3	02125	Church Street to opposite 78 Manthorne Road. 1 - 89, 2 - 26	20	19	6	6	02132
Pheasant Street, W.R., Public way, from 4770 Washington Street to approximately 100 feet						32 - 80 <b>*Pilgrim Place,</b> Dor., Private way, from 20	20	7	6	6	02132
northwest of 27 Bobolink Street. <b>Philbrick Street,</b> W.R., Public way, from	20	10	6	6	02132	Richfield Street to northeasterly.	15	1	3	3	02125
opposite 54 Jewett Street to 7 Neponset Avenue.	18	7	5	6	02131	<b>Pilgrim Road,</b> Rox., Public way, from 259 Brookline Avenue at the rear of 100 Riverway to Short Street and after an interval, from 380 Longwood Avenue to 1 Deaconess Road.	4	10	8	10	02215
*Philip Street, Dor., Private way, from 21 Taylor Street to southeasterly.	16	10	3	7	02122	Pilsudski Way, S.B.		10	0	10	02210
*Phillips Court, B.P., Private way, from 70 Phillips Street to southeasterly.	5	4	8	1	02114	Note; see General Jozef Pilsudski Way. Pinckney Street, B.P., Public way, from					
*Phillips Place, Dor., Private way, from 748 Dudley Street to northeasterly.	7	10	7	3	02125	Embankment Road between Mt. Vernon Street and Revere Street to 10 Joy Street. 1 - 65, 2 - 86	5	3	8	1	02114
<b>Phillips Square,</b> B.P., at the junction of Chauncy Street, Essex Street and Harrison Avenue.	3	8	2	1	02111	67 - 109 88 - 120, 111 - 145	5 5	4 5	8 8	1 1	02114 02114
<b>Phillips Street,</b> B.P., Public way, from 23 Irving Street to 79 West Cedar Street.	5	4	8	1	02114	*Pine Avenue, H.P., Private way, from 34 Como Road to 72 West Milton Street.	18	20	5	8	02136
<b>Phipps Street,</b> Chsn., Public way, from 238 Main Street to the Phipps Street Burial	-		-	-		*Pine Road, W.R., Private way, from 19 Cedar Road to opposite 141 Dana Road.	20	15	6	6	02167
Ground opposite 79 Lawrence Street. Pickering Avenue, Rox., Public way, from 90	2	1	1	1	02129	<b>Pine Street,</b> B.P., Public way, from 237 Harrison Avenue to 900 Washington Street.	3	8	2	1	02111
Walnut Avenue to approximately 234 feet southeasterly.	12	3	7	10	02119	*Pine Street, Chsn., Private way, from Moulton Way to opposite 20 Vine Street.	2	2	1	1	02129
*Pie Alley, B.P., Private way, from Court Square at 20 City Hall Avenue to near 227	2	ſ			02100	<b>Pine Street,</b> H.P., Public way, from 1286 Hyde Park Avenue to 53 Maple Street.	18	18	5	8	02136
Washington Street. <b>Piedmont Street,</b> B.P., Public way, from 100 Arlington Street to 79 Broadway.	3	6	1	1	02108 02116	*Pinecliff Road, W.R., Private way, from 5051 Washington Street to approximately 578 feet northwesterly.	20	3	6	6	02132
<ul> <li>Pierce Avenue, Dor., from 664 Adams Street to approximately 260 feet northeast of 45 Plain Street.</li> <li>Public way, from 664 Adams Street to 44 Plain Street.</li> </ul>	5	I	2	I	02110	<ul> <li>Pinedale Road, W.R., from 1048 Canterbury Street to 46 Grew Avenue.</li> <li>Public way, from 1048 Canterbury Street to approximately 650 feet southwesterly.</li> <li>*Private way, from the end of the public way</li> </ul>	10	0	-	0	
*Private way, from 45 Plain Street to approximately 260 feet northeasterly. 1 - 105, 2 - 70	16	9	3	7	02122	to 46 Grew Avenue. <b>Pinefield Lane,</b> H.P., Public way, from 14 Pinefield Road to 64 West Milton Street.	18 18	8 20	5 5	8	02131 02136
80 - 120, 109 - 119 <b>Pierce Square,</b> Dor., at the junction of Adams		10	3	7	02122	<b>Pinefield Road,</b> H.P., Public way, from near 28 Pine Avenue to approximately 190 feet	-	-			
Street, Dorchester Avenue and Washington Street.	17	13/14	3	7	02124	northwest of Pinefield Lane.	18	20	5	8	02136
						1					

Street	Wd	Prec	Dist	PWI	D Zip	Street	Wd	Prec	Dist	PW	D Zip
<b>Pinehurst Street,</b> W.R., Public way, from 82 Belgrade Avenue to 132 Durnell Avenue.						Pleasant Street, H.P., Public way, from 50 Beacon Street to 855 Metropolitan Avenue.	18	16	5	3	02136
Odd Even	20 20	3 2	6 5	6 6	02131 02131	*Pleasant Street Court, Chsn., Private way, from opposite 42 Pleasant Street to					
<b>Pine Lodge Road,</b> W.R., Public way, from 40 St. Theresa Avenue to approximately 388 feet	20	1.4			00100	southeasterly. Pleasantdale Road, W.R., Public way, from	2	3	1	1	02129
northeasterly. Pine Ridge Road, Dor., Public way, from 53	20	14	6	6	02132	2664 Centre Street to 116 Stimson Street.	20	15	6	6	02132
Gallivan Boulevard to 1060 Morton Street. *Pine Tree Lane, H.P., Private way, from 7	17	12	3	7	02126	<b>Pleasant Hill Avenue,</b> Dor., Public way, from 119 Gallivan Boulevard to 1184 Morton Street.					
Maple Leaf Drive to approximately 180 feet northeasterly.	18	19	5	8	02136	Odd Even	17 17	12 4	3 3	7 7	02126 02126
<b>Pinewood Street,</b> H.P., Public way, from 79 Birchcroft Road to 43 Taunton Avenue.	18	6	5	8	02126	<b>Pleasant Hill Terrace,</b> Dor., Public way, from 56 Pleasant Hill Avenue to approximately 100			_		
*Ping On Street, B.P., Private way, from 68 Beach Street to 83 Essex Street.	3	8	2	1	02111	feet northeasterly. Pleasanton Street, Rox., Public way, from 152	17	4	3	7	02126
<b>Pingree Street,</b> H.P., Public way, from 6 Dana Avenue to 1283 Hyde Park Avenue.	18	18	5	8	02136	Homestead Street to 173 Ruthven Street. Pleasant Valley Circle, W.R., Public way,	12	9	7	10	02121
<b>Pitsmoor Road,</b> W.R., Public way, from 54 Wyvern Street to approximately 212 feet						from 434 West Roxbury Parkway to approximately 450 feet southeasterly.	20	6	6	6	02132
northeasterly at the Stony Brook.	19	12	6	2	02131	Pleasantview Street, H.P., W.R., from 499 Cummins Highway to southwest of 104					
<b>Plain Street,</b> Dor., Public way, from 47 Chickatawbut Street to opposite 106 Pierce Avenue.						Roanoke Road. Public way, from 499 Cummins Highway to opposite 104 Roanoke Road.					
Odd Even	16 16	10 9	3 3	7 7	02122 02122	Private way, from 104 Roanoke Road to southwesterly.					
<b>Plainfield Street,</b> W.R., Public way, from 111 Williams Street to approximately 207 feet southwest of 55 Brookley Road.	11	8	6	2	02130	1 - 131, 124 - 130 2 - 120	18 18	8 6	5 5	8 8	02131 02131
Planet Street, W.R., Private way, from 11	18	9	5	8	02130	*Plover Street, W.R., Private way, from 193 St. Theresa Avenue to approximately 325 feet southwesterly.					
Grew Avenue to southwesterly. *Plant Court, Rox., Private way, from						Odd Even	20 20	5 10	6 6	6 6	02132 02132
Bickford Street to Horan Way. *Platt Road, Bri., Private way, from opposite	10	6	6	10	02130	*Plummer Place, S.B., Private way, from opposite 30 Middle Street to northwesterly.	7	5	2	5	02127
53 Mt. Vernon Street to approximately 181 feet southwesterly.	22	9	9	4	02135	<b>Plympton Street,</b> B.P., Public way, from near 535 Albany Street to 650 Harrison Avenue.	8	1	2	1	02118
<b>Playstead Road,</b> Dor., Public way, from 155 Savin Hill Avenue to near 44 Springdale Street.	13	10	3	3	02125	<b>Polk Street,</b> Chsn., Public way, from 191 Bunker Hill Street to 240 Medford Street.	2	4	1	1	02129
<b>Playstead Road,</b> W.R., from Pierpont Road to the Walnut entrance to Franklin Park.						<b>Pomeroy Street,</b> Bri., from 15 Gordon Street to northwest of 44 Saunders Street.					
<b>Note;</b> this is a park road, within Franklin Park, this road, is under the care, control and with the first of the City of Parties and						Public way, from 15 Gordon Street to 45 Saunders Street. *Private way, from 44 Saunders Street to					
custody of the City of Boston Parks and Recreation Department.	12	7	7	3	02130	northwesterly. <b>Pomfret Street,</b> W.R., Public way, from 199	21	6	9	4	02134
<b>*Pleasant Avenue,</b> W.R., Private way, from 12 Westmount Avenue to southeasterly.	20	13	6	6	02132	Corey Street to 142 Maple Street. Odd	20	20	6	6	02132
<b>Pleasant Street,</b> Chsn., Public way, from 24 High Street and 37 Monument Square to between 89 and 102 Main Street.						Even Pomona Avenue, W.R., Public way, from 29	20	18	6	6	02132
1 - 17, 2 - 14 18 - 60, 21 - 53	2 2	1 3	1 1	1 1	02129 02129	Chesbrough Road to 60 Sanborn Avenue. Odd	20	13	6	6	02132
Pleasant Street, Dor., Public way, from opposite 252 East Cottage Street to 218						Even <b>Pompeii Street,</b> Rox., Public way, from 32 Allerton Street to 931 Massachusetts Avenue.	20 8	5	6 7	6 10	02132 02119
Hancock Street. 1 - 57 2 - 8	13 13	6 7	3 3	3 3	02125 02125	Ponce Way, Rox., Public way, from 39					
10 - 50 52 - 82, 65 - 129	13 13	8 9	3 3	3 3	02125 02125	McGreevey Way to 126 Ward Street. <b>Pond Circle,</b> W.R., Public way, from opposite	10	1	8	10	02120
86 - 166 137 - 161	13 13	4 6	3 3	3 3	02125 02125	230 Pond Street to 233 Pond Street.	19	2	6	2	02130

Street	Wd	Prec	Dist	PW	D Zip	Street	Wd	Prec	Dist	PWI	D Zip
<b>*Pond Road,</b> W.R., Private way, from Cedar Road at the rear of 51 Chestnut Road to opposite 26 Oak Road.	20	15	6	2	02132	<b>Portina Road,</b> Bri., Public way, from 1 Chiswick Terrace to opposite 37 Wiltshire Road.	22	9	9	4	02135
<b>Pond Street,</b> Dor., Public way, from 755 Columbia Road to 252 East Cottage Street. 1 - 21, 2 - 10 24 - 34	7 13	9 7	23	3	02125 02125	<b>Portland Street,</b> B.P., Public way, from 89 Causeway Street to Merrimac Street opposite 24 New Chardon Street.	3	6	1	1	02114
Pond Street, H.P., Public way, from 17	15	/	3	3	02125	<b>Port Norfolk Street,</b> Dor., Public way, from 17 Ericsson Street to 66 Redfield Street.	16	10	3	7	02122
Highland Street to 66 Williams Avenue. Odd Even	18 18	17 16	4 5	8 8	02136 02136	<b>Portsmouth Street,</b> Bri., Public way, from 58 Lincoln Street to 27 Waverly Street.	22	5	9	4	02135
<b>Pond Street,</b> W.R., Public way, from 605 Centre Street to the Boston and Brookline Boundary Line.	10	~	(	2	02120	<b>Post Office Square,</b> B.P., at the junction of Congress Street, Milk Street, Pearl Street and Water Street.	3	6	1	1	02109
1 - 61, 2 - 100 110 - 122 150 - 200 215 - 479, 230 - 500	19 19 19 19	5 8 9 2	6 6 6	2 2 2 2	02130 02130 02130 02130	<b>Potomac Street</b> , W.R., Public way, from 234 Vermont Street to approximately 222 feet southeast of 11 Jennett Avenue.	20	12	6	6	02132
<b>Pond Street Place,</b> B.P., Private way, from 113 Endicott Street to northeasterly.	3	4	1	1	02113	<b>Potosi Street,</b> Dor., Public way, from 18 Mt. Ida Road to 25 Percival Street.	15	3	3	3	02122
<b>Pond View Avenue,</b> W.R., Public way, from 116 Perkins Street to 66 Pershing Road.	19	3	6	2	02130	<b>Powell Street</b> , W.R., from 34 Miami Terrace to 3 Summer Street. Public way, from 3 Summer Street to opposite					
Pontiac Street, Rox., Public way, from 67 Hillside Street to 1542 Tremont Street. 1 - 75, 2 - 32 36 - 58	10 10	3	8 8	10 10	02120 02120	29 Cass Street. *Private way, from 29 Cass Street to 34 Miami Terrace.	20	5	6	6	02132
<b>Pope's Hill Street,</b> Dor., Public way, from 172 Neponset Avenue to opposite 855 William T.	10	5	0	10	02120	<b>Powellton Road,</b> Dor., Public way, from 93 Columbia Road to opposite 14 Glenarm Street.	14	6	4	3	02121
Morrissey Boulevard. Odd Even	16 16	7 5	3 3	7 7	02122 02122	*Power House Street, S.B., Private way, from 1 K Street to 779 Summer Street.	6	5	2	5	02127
<b>Poplar Street,</b> W.R., Public way, from 732 South Street to 411 West Street. 1 - 43, 2 - 28	20	2	5	6	02131	<ul> <li>Power's Court, B.P., Public way, from between 14 and 20 Hanover Avenue to 378 North Street.</li> <li>Note; this street, is a public footway only.</li> </ul>	3	1	1	1	02109
63 - 177, 425 - 503 76 - 360 181 - 423, 370 - 478 480 - 660 505 - 659	18 19 18 18 18	10 10 9 22 11	5 5 5 5 5	6 6 6 6	02131 02131 02131 02131 02131	<ul> <li>Poydras Street, H.P., from near 750 River Street at 2 Belnel Road to southwesterly.</li> <li>Public way, from near 750 River Street at 2 Belnel Road to approximately 114 feet</li> </ul>	5	1	1	1	02109
<b>Port Lane,</b> S.B., from Congress Street to Silver Lane Way. <b>Note;</b> this lane, is under the care, control and custody of the M.P.A.	6	1	2	5	02210	<ul><li>southwest of Neponset Field Lane.</li><li>Private way, from the end of the public way to southwesterly.</li><li>Prairie Street, Dor., from 234 Almont Street</li></ul>	18	5	5	8	02126
<b>Porter Street,</b> E.B., from opposite 6 Bennington Street at Central Square to the Logan International Airport.	Ū	1	2	5	02210	to Elene Street. Public way, from 234 Almont Street to 18 Wabash Street. *Private way, from 18 Wabash Street to Elene					
Public way, from opposite 6 Bennington Street at Central Square to approximately 210 feet southeast of 167 Cottage Street.						Street.  Prang Street, Rox. Note; see Louis Prang Street.	18	3	5	7	02126
Private way, from a point approximately 210 feet southeast of 167 Cottage Street to the Logan International Airport. <b>Note;</b> the portion of Porter Street, from Havre						Pratt Street, Bri., Public way, from 40 Ashford Street to 24 Linden Street.	21	4	9	4	02134
Street to London Street, is under the care, control and custody of the M.D.O.T. 1 - 119 2 - 64	1 1	4 6	1 1	9 9	02128 02128	<b>Preble Street,</b> S.B., Public way, from 598 Dorchester Avenue and near 390 Dorchester Street at Andrew Square to 313 Old Colony Avenue at Vinton Street.	7	6	2	5	02127
70 - 244 151 - 243 From Orleans Street to Logan	1 1	5 2	1	9 9	02128 02128	Prentiss Street, Rox., Public way, from opposite 619 Parker Street to near 1199					
International Airport. <b>Porter Street,</b> W.R., Public way, from 234	1	1	1	9	02128	Tremont Street. *Presby Place, Rox., Private way, from 120	9	4	7	10	02120
Amory Street to 13 Bismarck Street. *Porter Terrace, W.R., Private way, from	11	6	6	2	02130	Winthrop Street to northeasterly. *Prescott Court, E.B., Private way, from 93	8	7	7	10	02119
opposite 108 Mt. Vernon Street to approximately 267 feet northeasterly.	20	12	6	6	02132	Prescott Street to southwesterly.	1	10	1	9	02128

Street	Wd	Prec	Dist	PW	D Zip	Street	Wd	Prec	Dist	PWI	) Zip
<b>*Prescott Place,</b> Bri., Private way, from 5 Appian Way to northwesterly.	22	2	9	4	02134	<b>Priscilla Road,</b> Bri., from 76 Chestnut Hill Avenue to 33 Blenford Road and 75					
<b>Prescott Street,</b> Chsn., Public way, from the junction of Devens Street and Harvard Street to 5 Washington Street.	2	1	1	1	02129	<ul> <li>Wallingford Road.</li> <li>Public way, from 76 Chestnut Hill Avenue to approximately 487 feet southeasterly.</li> <li>*Private way, from 33 Blenford Road to 75 Wallingford Road.</li> </ul>	21	13	9	4	02135
<b>Prescott Street,</b> E.B., Public way, from between 350 and 364 Bremen Street to opposite 256 East Eagle Street. 1 - 37, 2 - 38 39 - 279, 40 - 284	1	9 10	1	9 9	02128 02128	Proctor Street, Rox., Public way, from 1033 Massachusetts Avenue to opposite 155 Norfolk Avenue.	8	6	7	3	02119
<b>Prescott Street,</b> H.P., from near 175 Wolcott Square to southwest of 17 Millstone Road.						<b>Prospect Avenue,</b> W.R., Public way, from 138 Brown Avenue to 131 Sycamore Street.	19	10	5	2	02131
Public way, from near 175 Wolcott Square to opposite 17 Millstone Road. *Private way, from opposite 17 Millstone Road to southwesterly.	18	20	5	8	02136	Prospect Circle, H.P., Public way, from 34 Prospect Street to approximately 185 feet southeasterly.	18	16	5	8	02136
<b>Prescott Street,</b> Rox., Public way, from 11 Dubois Street to 198 Eustis Street.	8	3	7	10	02119	*Prospect Park, H.P., Private way, from 124 Warren Avenue to approximately 325 feet northeasterly.	18	16	5	8	02136
<b>Prescott Street Avenue,</b> Chsn., Private way, from 21 Prescott Street to 67 Rutherford Avenue.	2	1	1	1	02129	<b>Prospect Street,</b> Chsn., Public way, from Lowney Way between Mt. Vernon Street and Tremont Street to 19 Tremont Street.					
<b>Presentation Road,</b> Bri., Public way, from 703 Washington Street to approximately 163 feet northeast of Bellamy Street.	22	13	9	4	02135	1 - 21 2 - 42 23 - 31	2 2 2	2 3 4	1 1 1	1 1 1	02129 02129 02129
President Road, W.R., Public way, from 84 Buchanan Road to 141 Weld Street.	20	6	6	6	02133	<b>Prospect Street,</b> H.P., Public way, from 149 Milton Avenue to opposite 133 Williams Avenue.	18	16	5	8	02136
<b>*President Terrace,</b> Bri., Private way, from between 41 and 47 Gardner Street to approximately 80 feet southeasterly.	21	4	9	4	02134	*Prospect Terrace, Chsn., Private way, from 11 Prospect Street to northeasterly.	2	2	1	1	02129
<b>Preston Road,</b> W.R., Public way, from 20 Chapin Avenue to 26 Westmount Avenue.	20	13	6	6	02132	<b>Providence Street,</b> B.P., Public way, from Arlington Street between Boylston Street and St. James Avenue to 211 Berkeley Street.	5	1	2	1	02116
<b>Price Road,</b> Bri., Public way, from 83 Glenville Avenue to 27 Long Avenue.	21	7	9	4	02134	<b>Providence Street,</b> H.P., from 1249 Hyde Park Avenue to 445 Metropolitan Avenue.					
Priesing Street, Rox., Public way, from 17 Chestnut Avenue to 30 Mozart Street.	10	7	6	2	02130	Public way, from 5 Westminster Street to approximately 410 feet southwest of 158 Arlington Street.					
<ul><li>Primrose Street, W.R., Public way, from 38 Fairview Street to 95 Walter Street.</li><li>Primus Avenue, B.P., Private way, from 82</li></ul>	20	4	5	6	02131	*Private way, from 1249 Hyde Park Avenue to a point approximately 410 feet southwest of 158 Arlington Street and after an interval, for the source of the so					
Phillips Street to southeasterly. <b>Prince Street,</b> B.P., Public way, from 289	5	4	8	1	02114	from 2 Westminster Street to 445 Metropolitan Avenue. 1 - 49, 2 - 48 56 - 350, 57 - 249	18 18	13 14	5 5	8 8	02136 02136
Causeway Street and 600 Commercial Street to 1 Garden Court Street and 5 North Square. 1 - 167, 2 - 68 72 - 166	3 3	3 4	1 1	1 1	02113 02113	<ul> <li>Province Court, B.P., Public way, from Ordway Place near 347 Washington Street to 26 Province Street.</li> </ul>	3	6	1	0	02108
Prince Street, W.R., Public way, from 891 Centre Street at Arborway to opposite 333						Province Street, B.P., Public way, from 29 Bromfield Street to 30 School Street.	3	6	1	1	02108
Perkins Street. 1 - 99, 2 - 100 114 - 270, 115 - 265	19 19	9 2	6 6	2 2	02130 02130	Public Alley No. 101, B.P., Public way, from Cross Street between Commercial Street and					
<b>Princeton Place,</b> E.B., Private way, from 233 Princeton Street to southeasterly.	1	10	1	9	02128	Fulton Street to Richmond Street between Commercial Street and Fulton Street.	3	1	1	1	02113
<b>Princeton Street,</b> E.B., Public way, from 2 Eagle Square between near 434 Chelsea Street and 370 East Eagle Street to 269						<b>Public Alley No. 102,</b> B.P., Public way, from Creek Square at the rear of 88 Blackstone Street to Marshall Street.	3	6	1	1	02108
Meridian Street. 1 - 189 2 - 132	1 1	6 7	1 1	9 9	02128 02128	<b>Public Alley No. 301,</b> B.P., Public way, from 92 Pinckney Street to 70 River Street.	5	5	8	1	02114
142 - 376 201 - 375	1	9 10	1	9 9	02128 02128 02128	<b>Public Alley No. 303,</b> B.P., Public way, from 46 Pinckney Street to approximately 65 feet southeasterly, 72 feet northeasterly and 74 feet southwesterly.	5	3	8	1	02114

Street	Wd	Prec	Dist	PWI	D Zip	Street	Wd	Prec	Dist	PW	D Zip
Public Alley No. 401, B.P., Public way, from 8 Garrison Street to St. Botolph Street at						<b>Public Alley No. 433,</b> B.P., Public way, from 25 Exeter Street to 30 Fairfield Street.	5	8	8	1	02116
Harcourt Street. <b>Public Alley No. 402,</b> B.P., Public way, from	4	2	2	1	02116	<b>Public Alley No. 434,</b> B.P., Public way, from 290 Dartmouth Street to 26 Exeter Street.	5	7	8	1	02116
13 Garrison Street to 261 West Newton Street.	4	2	2	1	02116	Public Alley No. 435, B.P., Public way, from 236 Clarendon Street to 283 Dartmouth					
Public Alley No. 403, B.P., Public way, from 10 Cumberland Street to 258 West Newton Street.	4	5	7	1	02116	Street. Public Alley No. 436, B.P., Public way, from	5	7	8	1	02116
Public Alley No. 404, B.P., Public way, from 1 Cumberland Street to Public Alley No. 405.	4	5	, 7	1	02116	260 Berkeley Street to 233 Clarendon Street. <b>Public Alley No. 437, B.P.</b> , Public way, from	5	6	8	1	02116
Public Alley No. 405, B.P., Public way, from	4	5	,	1	02110	15 Arlington Street to 255 Berkeley Street. <b>Public Alley No. 438,</b> B.P., Public way, from	5	6	8	1	02116
238 Huntington Avenue to 203 St. Botolph Street.	4	5	7	1	02115	19 Arlington Street to 229 Berkeley Street. <b>Public Alley No. 439,</b> B.P., Public way, from	5	6	8	1	02116
Public Alley No. 414, B.P., Public way, from           11         Hereford Street to opposite 27           Massachusetts Avenue.	5	9	8	1	02115	220 Clarendon Street to 265 Dartmouth Street.	5	7	8	1	02116
<b>Public Alley No. 415,</b> B.P., Public way, from 4 Gloucester Street to 14 Hereford Street.	5	9	8	1	02115	<b>Public Alley No. 440,</b> B.P., Public way, from 270 Dartmouth Street to 28 Exeter Street.	5	7	8	1	02116
<b>Public Alley No. 416,</b> B.P., Public way, from 1 Fairfield Street to 3 Gloucester Street.	5	8	8	1	02115	<b>Public Alley No. 441,</b> B.P., Public way, from 33 Exeter Street to opposite 41 Fairfield Street.	5	8	8	1	02116
<b>Public Alley No. 417,</b> B.P., Public way, from 5 Exeter Street to 8 Fairfield Street.	5	8	8	1	02116	<b>Public Alley No. 442,</b> B.P., Public way, from 41 Fairfield Street to 49 Gloucester Street.	5	8	8	1	02116
<b>Public Alley No. 418,</b> B.P., Public way, from 328 Dartmouth Street to opposite 5 Exeter Street.	5	8	8	1	02116	<b>Public Alley No. 443,</b> B.P., Public way, from 46 Gloucester Street to 66 Hereford Street.	5	9	8	1	02115
<b>Public Alley No. 419,</b> B.P., Public way, from 274 Clarendon Street to 321 Dartmouth Street.	5	7	8	1	02116	<b>Public Alley No. 444,</b> B.P., Public way, from Hereford Street between Boylston Street and Newbury Street to approximately 370 feet southwesterly.	5	9	8	1	02115
<b>Public Alley No. 420,</b> B.P., Public way, from 304 Berkeley Street to 279 Clarendon Street.	5	6	8	1	02116	<b>Public Alley No. 502,</b> B.P., Public way, from Private Alley No. 501 to Public Alley No.					
<b>Public Alley No. 421,</b> B.P., Public way, from 3 Arlington Street to 301 Berkeley Street.	5	6	8	1	02116	<ul><li>Note; this alley, runs parallel with and between Concord Square and Rutland Square.</li></ul>	4	4	7	1	02118
<b>Public Alley No. 422,</b> B.P., Public way, from 11 Arlington Street to 299 Berkeley Street.	5	6	8	1	02116	Public Alley No. 503, B.P., Public way, from	4	4	, 7	1	02118
<b>Public Alley No. 423,</b> B.P., Public way, from 282 Berkeley Street to 263 Clarendon Street.	5	6	8	1	02116	<ul><li>43 Concord Square to 52 Rutland Square.</li><li>Public Alley No. 539, B.P., Public way, from 12 Braddock Park to 195 West Newton Street .</li></ul>	4	4	2	-	02118
<b>Public Alley No. 424,</b> B.P., Public way, from 270 Clarendon Street to 303 Dartmouth Street.	5	6	8	1	02116	<ul> <li>Public Alley No. 542, B.P., Public way, from 5 Braddock Park to 10 Holyoke Street.</li> </ul>	4	3	2	1	02110
<b>Public Alley No. 425,</b> B.P., Public way, from 312 Dartmouth Street to 18 Exeter Street.	5	7	8	1	02116	<b>Public Alley No. 543,</b> B.P., Public way, from 5 Holyoke Street to 208 West Canton Street.	4	2	2	1	02116
<b>Public Alley No. 426,</b> B.P., Public way, from 17 Exeter Street to 20 Fairfield Street.	5	8	8	1	02116	<b>Public Alley No. 701,</b> B.P., Public way, from 327 Shawmut Avenue to 584 Tremont Street.	3	7	2	1	02118
<b>Public Alley No. 427,</b> B.P., Public way, from 9 Fairfield Street to 15 Gloucester Street.	5	8	8	1	02115	<b>Public Alley No. 705,</b> B.P., Public way, from 219 Shawmut Avenue to 512 Tremont Street.	3	7	2	1	02118
<b>Public Alley No. 428,</b> B.P., Public way, from 14 Gloucester Street to 32 Hereford Street.	5	9	8	1	02115	Public Alley No. 706, B.P., Public way, from Newland Street between West Concord Street					
<b>Public Alley No. 429,</b> B.P., Public way, from 31 Hereford Street to 60 Massachusetts Avenue.	5	9	8	1	02115	and Worcester Street to approximately 556 feet northwesterly. <b>Note;</b> this alley, runs parallel with and between West Concord Street and Worcester					
<b>Public Alley No. 430,</b> B.P., Public way, from 45 Hereford Street to 90 Massachusetts Avenue.	5	9	8	1	02115	Street. <b>Public Alley No. 710,</b> B.P., Public way, from arrestic 29 Fact Breakling Street to 26 Fact	9	2	7	1	02118
<b>Public Alley No. 431,</b> B.P., Public way, from 30 Gloucester Street to 46 Hereford Street.	5	9	8	1	02115	opposite 28 East Brookline Street to 36 East Newton Street.	8	2	2	1	02118
<ul> <li>Public Alley No. 432, B.P., Public way, from 29 Fairfield Street to 29 Gloucester Street.</li> </ul>	5	9	8	1	02115	<b>Public Alley No. 714,</b> B.P., Public way, from 11 East Springfield Street to Public Alley No. 716.	8	2	2	1	02118

Street	Wd	Prec	Dist	PWI	) Zip	Street	Wd	Prec	Dist	PWI	D Zip
<b>Public Alley No. 715,</b> B.P., Public way, from 652 Massachusetts Avenue to Public Alley No. 716.	8	2	2	1	02118	<b>Public Alley No. 908,</b> B.P., Public way, from 459 Marlborough Street to 29 Massachusetts Avenue.	5	9	8	1	02115
<b>Public Alley No. 716,</b> B.P., Public way, from Harrison Avenue between East Springfield Street and Massachusetts Avenue to Public	8	2	2	1	02118	Public Alley No. 909, Rox., Public way, from 8 Hemenway Street to 141 Massachusetts Avenue.					
Alley No. 715. <b>Public Alley No. 718,</b> B.P., Public way, from 10 East Springfield Street to 1 Worcester	0	2	2	1	02118	<b>Note;</b> there is a branch to Public Alley No. 909, from Haviland Terrace to Haviland Street.	4	6	8	1	02115
Square. Public Alley No. 719, B.P., Public way, from	8	2	2	1	02118	Public Alley No. 1001, Rox., Public way, from 68 Louis Prang Street to approximately 233		10	0	10	02115
811 Harrison Avenue to Public Alley No. 718.	8	2	2	1	02118	feet southwesterly. <b>Public Alley No. 2001</b> , E.B., Public way, from	4	10	8	10	02115
<b>Public Alley No. 801,</b> Rox., Public way, from 45 Gainsborough Street to opposite 23 St. Stephen Street.	4	8	7	10	02115	132 Marginal Street to 137 Webster Street. *Pulaski, Avenue, S.B., Private way, from 256 Athur Structure 217 West Third Struct	1	1	1	9	02128
<b>Public Alley No. 802,</b> Rox., Public way, from opposite 112 Camden Street to opposite opposite 237 Northampton Street.	9	3	7	10	02118	<ul><li>356 Athens Street to 317 West Third Street.</li><li>Pulaski Skyway, S.B., Dor.</li><li>Note; see General Casimir Pulaski Skyway.</li></ul>	6	4	2	5	02127
<b>Public Alley No. 804,</b> B.P., Public way, from 200 Northampton Street to 224 Northampton			_			Pulaski Square, S.B. Note; see General Casimir Pulaski Square.					
Street. <b>Public Alley No. 807,</b> Rox., Public way, from 103 Hemenway Street to Private Alley No.	9	3	7	1	02118	Pump Station Road, S.B., from the M.P.A. Haul Road to 494 Summer Street. Note; this road, is under the care, control and				_	
807A at the rear of 133 Hemenway Street. <b>Public Alley No. 809,</b> Rox., Public way, from	4	7	8	10	02115	custody of the M.P.A. <b>Purchase Street,</b> B.P., Public way, from 175	6	1	2	5	02210
69 Gainsborough Street to 4 Symphony Road. <b>Public Alley No. 810,</b> Rox., Public way, from	4	8	7	10	02115	Federal Street at Summer Street to opposite 200 High Street at the John F. Fitzgerald Expressway Surface Road.	3	6	1	1	02110
Public Alley No. 809 to Public Alley No. 811. <b>Public Alley No. 811,</b> Rox., Public way, from	4	8	7	10	02115	<b>Puritan Avenue,</b> Dor., Public way, from opposite 30 Richfield Street to approximately					
111 Gainsborough Street to 74 Symphony Road.	4	8	7	10	02115	255 feet southwest of Wilrose Street. 1 - 17 2 - 12	15 15	1 2	3 4	3 3	02121 02121
<b>Public Alley No. 818,</b> Rox., Public way, from Public Alley No. 819 to 23 St. Stephen Street.	4	7	8	10	02115	19 - 29, 20 - 30	13	1	4	3	02121
<b>Public Alley No. 819,</b> Rox., Public way, from 71 Symphony Road to 78 Westland Avenue.	4	7	8	10	02115	Putnam Avenue, B.P., Private way, from 135 Charles Street to 78 West Cedar Street.	5	5	8	1	02120
<b>Public Alley No. 820,</b> Rox., Public way, from 250 Huntington Avenue to 241 St. Botolph Street.	4	8	7	10	02115	*Putnam Place, Rox., Private way, from Malcolm X Boulevard at Roxbury Street to 15 Putnam Street.	9	5	7	10	02119
<b>Public Alley No. 821,</b> Rox., Public way, from Public Alley No. 820 to Public Alley No. 822.	4	8	7	10	02115	<b>Putnam Square,</b> E.B., at the junction of Putnam Street, Trenton Street and White Street.	1	8	1	9	02128
<b>Public Alley No. 822,</b> Rox., Public way, from Public Alley No. 821 to 241 St. Botolph Street.	4	8	7	10	02115	<b>Putnam Street,</b> Chsn., Public way, from 14 Common Street to the M.D.O.T. Highway.	2	1	1	1	02129
<b>Public Alley No. 823,</b> Rox., Public way, from 238 St. Botolph Street to approximately 222 feet southeasterly.	4	8	7	10	02115	<b>Putnam Street,</b> E.B., Public way, from between 312 and 322 Bremen Street to 187 Condor Street.		0		0	02120
<b>Public Alley No. 901,</b> Rox., Public way, from 15 Hemenway Street to 65 Hemenway Street.	4	7	8	10	02115	1 - 75 2 - 114, 105 - 113 83 - 95	1 1 1	8 9 7	1 1 1	9 9 9	02128 02128 02128
<b>Public Alley No. 903,</b> Rox., Public way, from 36 Edgerly Road to Haviland Street between Edgerly Bood and Massachurate August	4	6	0	10	02115	117 - 155 126 - 198 161 - 199	1 1 1	6 10 5	1 1 1	9 9 9	02128 02128 02128
Edgerly Road and Massachusetts Avenue. <b>Public Alley No. 905,</b> B.P., Public way, from 428 Marlborough Street to 51 Massachusetts	4	6	8	10	02115	<b>Putnam Street,</b> Rox., Public way, from 30 Dudley Street to opposite 149 Roxbury Street.	9	5	7	10	02119
Avenue. <b>Note;</b> there is a branch to Public Alley No. 905, from its bend to approximately 135 feet											
southwesterly.	5	9	8	10	02115						



Street	Wd	Prec	Dist	PW	D Zip	Street	Wd	Prec	Dist	PW	D Zip
*Quail Street, W.R., Private way, from opposite 140 St. Theresa Avenue to	20	5	6	6	02132	Radnor Road, Bri., Public way, from 284 Foster Street to opposite 64 Kirkwood Street.	22	9	9	4	02135
southwesterly. Quaker Lane, B.P., Public way, from 13 Congress Street to opposite 45 Devonshire Street and from 21 Congress Street to 29 State Street.	3	5	6	0	02132	*Railroad Avenue, H.P., Private way, from 121 Pierce Street and 1 Riverside Square opposite Arlington Street and Metropolitan Avenue to southeasterly.	18	15	5	8	02136
<b>Quarley Road,</b> W.R., Public way, from 70 Wyvern Street to approximately 303 feet northeasterly at the Stony Brook.	-	12	6	2	02109	<b>Railroad Street,</b> W.R., Public way, from opposite 28 Corey Street to approximately 489 feet northeasterly.	20	18	6	6	02132
Queen Street, Dor., Public way, from near 18 Claymont Terrace to 155 King Street.	16	5	3	- 7	02121	Rainier Road, Dor., H.P., Public way, from 66 Greenfield Road to opposite 27 Ralwood Road.	18	5	5	8	02126
Queensberry Street, B.P., Public way, from						Rainsford Island, Boston Harbor.	1				
41 Park Drive to 211 Park Drive. 1 - 85, 2 - 88 92 - 114, 93 - 111	5 21	2 1	8 8	10 10	02215 02215	<b>Raldne Road,</b> H.P., Public way, from opposite 24 Stonehill Road to West Boundary Road.	18	19	5	8	02136
*Quincefield Place, Dor., Private way, from 5 Quincefield Street to southwesterly.	7	10	7	3	02125	<b>Raleigh Street,</b> B.P., Public way, from Back Street between Charlesgate West and Deerfield Street to 632 Beacon Street.	5	10	8	1	02215
<b>Quincefield Street,</b> Dor., Public way, from 44 Humphreys Street to opposite 15 Wendover Street.	7	10	7	3	02125	<b>Ralston Road,</b> Dor., H.P., Public way, from 66 Greenfield Road to 67 Oakcrest Road opposite 126 Taunton Avenue.	18	5	5	8	02126
<b>*Quincy Court,</b> B.P., Private way, from 185 North Street to southeasterly.	3	1	1	1	02113	Ralwood Road, H.P., Public way, from opposite 24 Ralston Road to 27 Ranley Road.	18	5	5	8	02126
*Quincy Place, Rox., Private way, from 23 Quincy Street to southwesterly.	12	6	7	10	02121	<b>Rambler Road,</b> W.R., Public way, from 1051 Centre Street to approximately 581 feet northwesterly.	19	2	6	6	02130
<b>Quincy Street,</b> Rox., Dor., Public way, from 316 Bowdoin Street to 434 Warren Street. 1 - 75, 2 - 76 81 - 209, 86 - 170	12 13	6 1	7 7	10 3	02121 02121	Ramsdell Avenue, H.P., W.R., Public way, from opposite 687 Hyde Park Avenue to opposite 70 Navarre Street.	18	8	5	8	02130
174 - 264 211 - 291 266 - 372, 303 - 401	13 14 15	4 1 1	7 4 3	3 3 3	02121 02121 02125	Ramsey Street, Dor., Public way, from 780 Dudley Street to opposite 7 Hamlet Street.	7	10	7	3	02125
374 - 500 403 - 497	15 15	4 3	3 3	3 3	02125 02125	*Rand Place, Rox., Private way, from 38 Rand Street to northeasterly.	13	1	7	3	02125
<b>Quinn Way</b> , W.R., Public way, from 1996 Centre Street to approximately 550 feet southeasterly and northeasterly.	20	14	6	6	02132	Rand Street, Rox., Public way, from between 9 and 18 Brookford Street to 21 Julian Street.	13	1	7	3	02125
<b>Quint Avenue,</b> Bri., Public way, from 190 Brighton Avenue to 39 Glenville Avenue.						*Randlett Place, Rox., Private way, from 9 Brookford Street to southeasterly.	13	4	7	3	02125
1 - 61 2 - 78 63 - 75	21 21 21	6 5 7	9 9 9	4 4 4	02134 02134 02134	Randolph Street, B.P., Public way, from 439 Albany Street to 518 Harrison Avenue.	3	7	2	1	02118
<ul> <li>*Radcliffe Road, Bri., Private way, from 61 Quint Avenue to northwesterly.</li> </ul>	21	/	9	4	02134	<ul><li>Ranelegh Road, Bri., Public way, from 73 Hobart Street to 29 Riverview Road.</li><li>Range Road, Dor., Public way, from opposite</li></ul>	22	1	9	4	02135
Odd Even	21 21	6 7	9 9	4 4	02134 02134	2020 Dorchester Avenue to 40 Mercier Avenue.	17	4	3	7	02124
Radcliffe Road, Dor., H.P., Public way, from 112 Greenfield Road to 43 Tileston Street. 1 - 101, 2 - 72	18	6	5	8	02126	<b>Rangeley Street,</b> Dor., Public way, from 409 Gallivan Boulevard to 10 Milton Street.	16	11	3	7	02124
76 - 100 <b>Radcliffe Street,</b> Dor., Public way, from 12	18	6 5	5 5	8 8	02126	Ranley Road, Dor., H.P., Public way, from 78 Greenfield Road to 11 Ralwood Road.	18	5	5	8	02126
Carmen Street, Doi., Fublic way, Holin 12 Carmen Street to 95 Harvard Street. Radford Lane, Dor., from 29 Carruth Street to	14	2	4	3	02121	Ransom Road, Bri., Public way, from 18 Claymoss Road to 15 Colborne Road.	21	11	9	4	02135
the M.B.T.A. Railroad. Public way, from 29 Carruth Street to opposite 69 Bushnell Street.						Raven Street, Dor., Public way, from 39 Crescent Avenue to approximately 449 feet southwesterly.	13	7	3	3	02125
*Private way, from 69 Bushnell Street to the M.B.T.A. Railroad.	16	8	3	7	02124	Ravenna Road, W.R., Public way, from 11 Cerdan Avenue to 224 Weld Street.	20	6	6	6	02131
*Radford Place, H.P., Private way, from 1348 River Street to approximately 233 feet southeasterly.	18	18	5	8	02136	<b>Rawson Street,</b> S.B., Public way, from 96 Boston Street to approximately 300 feet southeasterly.	7	8	2	5	02125

Street	Wd	Prec	Dist	PW	D Zip	Street	Wd	Prec	Dist	PW	D Zip
<b>Rawston Road,</b> W.R., Public way, from opposite 31 Ethel Street to 165 Metropolitan Avenue.	18	10	5	6	02131	<b>Reed Street,</b> B.P., Rox., Public way, from Melnea Cass Boulevard between Harrison Avenue and Washington Street to 70 Northampton Street.					
<b>Raymond Street,</b> Bri., Public way, from 269 Everett Street to 144 Franklin Street.	22	2	9	4	02134	<b>Note:</b> the portion of Reed Street, at Melnea Cass Boulevard, is not accessible.	8	3	7	10	02118
<b>Raynes Road,</b> H.P., Public way, from 8 Prospect Street to approximately 220 feet southeasterly.	18	16	5	8	02136	<b>Reedsdale Street,</b> Bri., Public way, from 78 Brighton Avenue to 100 Linden Street and at the rear of 1197 Commonwealth Avenue.					
<b>Raynor Circle,</b> Rox., Public way, from 81 Ruggles Street to 159 Ruggles Street.	9	4	7	10	02120	Odd Even	21 21	5 3	9 9	4 4	02134 02134
*Readfield Place, Dor., Private way, from 47 West Cottage Street to northeasterly.	8	5	7	3	02125	<b>Regal Street,</b> Bri., Public way, from 45 North Crescent Circuit to 52 South Crescent Circuit.	22	4	9	4	02135
<b>Reading Street,</b> Rox., Public way, from 39 Island Street to near 30 Kemble Street.	8	3	7	10	02119	<b>Regan Road,</b> Dor., Public way, from opposite 9 Galty Avenue to opposite 31 Range Road.	17	4	3	7	02124
Readville Street, H.P., Public way, from 1724 River Street at Neponset Valley Parkway to						<b>Regent Circle,</b> W.R., Private way, from 47 Burroughs Street to northeasterly.	19	5	6	10	02130
100 West Milton Street. 1 - 59, 2 - 51 58 - 170, 69 - 173	18 18	19 20	5 5	8 8	02136 02136	*Regent Place, Rox., Private way, from 19 Regent Street to northwesterly.	12	1	7	10	02119
<b>Realton Road,</b> W.R., Public way, from 366 Weld Street to Willowdean Avenue at 8			-	Ĩ		*Regent Square, Rox., Private way, from 82 Regent Street to southeasterly.	12	3	7	10	02119
<ul> <li>Parklawn Road.</li> <li>Rector Road, Dor., from 633 River Street to the M.B.T.A. Railroad.</li> <li>Public way, from 633 River Street to 119 Hollingsworth Street.</li> <li>*Private way, from 119 Hollingsworth Street to the M.B.T.A. Railroad.</li> <li>Note; the private portion of Rector Road, runs parallel, with Greenfield Road Footway</li> </ul>	20	19	6	6	02132	<ul> <li>Regent Street, Rox., from 101 Dale Street to opposite 136 Warren Street.</li> <li>Public way, from 101 Dale Street to Circuit Street between Fenwick Place and Herman Street and after an interval, from 63 Alpine Street to opposite 136 Warren Street.</li> <li>*Private way, from 63 Alpine Street to Circuit Street between Fenwick Place and Herman Street.</li> </ul>	12		7	10	02110
to the M.B.T.A. Railroad. Odd Even	18 18	4 5	4 5	8 8	02126 02126	1 - 77, 2 - 66 70 - 124 85 - 125	12 12 9	1 3 5	7 7 7	10 10 10	02119 02119 02119
<b>Reddy Avenue,</b> H.P., Public way, from 917 River Street to approximately 192 feet						<b>Regina Road,</b> Dor., Public way, from 54 Alpha Road to 464 Washington Street.	17	3	4	7	02124
northwest of Frazer Street at the Wesley G Ross Playground. 1 - 89, 2 - 90	18	15	5	8	02136	Regis Road, Dor., Public way, from 1525 Blue Hill Avenue to 820 Cummins Highway.	18	21	5	7	02126
97 - 149, 98 - 150 <b>Redfield Street,</b> Dor., Public way, from	18	8	5	8	02136	Remington Street, Dor., Public way, from 212 Centre Street to opposite 41 Nixon Street.	16	3	3	7	02124
William T. Morrissey Boulevard at 410 Neponset Avenue at Neponset Circle to opposite 118 Walnut Street at Water Street.	16	10	3	7	02122	<b>Rena Street,</b> Bri., Public way, from 258 North Harvard Street to approximately 17 feet northeast of Travis Street.	22	1	9	4	02134
<b>*Redford Street,</b> Bri., Private way, from 75 Brainerd Road to 1322 Commonwealth Avenue.						Rendall Road, W.R., Public way, from opposite 152 Church Street to opposite 366 Weld Street.	20	19	6	6	02132
Odd Even Bodgete Bood WP Public way from 15	21 21	8 5	9 9	4 4	02134 02134	<b>Renfrew Street,</b> Rox., Public way, from Eustis Street between Harrison Avenue and Washington Street to 1115 Harrison Avenue.	8	4	7	10	02119
<b>Redgate Road,</b> W.R., Public way, from 15 Emmonsdale Road to near 132 St. Theresa Avenue.	20	14	6	6	02132	<b>Reservation Avenue,</b> H.P., Private way, from Commonwealth Road to Ruskin Road.	18	8	5	8	02136
<b>Redlands Road,</b> W.R., Public way, from 3 Alameda Road to 1765 Centre Street. 1 - 111, 2 - 108 114 - 142, 115 - 141	20 20	18 20	6 6	6 6	02132 02132	<b>Reservation Road,</b> H.P., Public way, from between 1531 and 1587 Hyde Park Avenue to Smith Field Road within the Stony Brook Reservation.	10	10	_	0	
Red Pine Road, H.P., Public way, from 85 Milton Avenue to approximately 260 feet	• •	1.	-	~	0010-	1 - 49, 2 - 50 65 - 189, 66 - 272 195 - 257	18 18 18	18 19 12	5 5 5	8 8 8	02136 02136 02136
southwesterly. <b>Redwood Street,</b> Dor., Public way, from 271		16	5	8	02136	<b>Reservoir Road,</b> Bri., Public way, from 2496 Beacon Street to the Boston and Brookline					
Centre Street to 12 Whitten Street.	16	4	3	7	02122	Boundary Line.	21	16	9	4	02167

Street	Wd	Prec	Dist	PWI	D Zip	Street	Wd	Prec	Dist	PW	D Zip
<b>Reverend Anthony Ciao Footway,</b> E.B., Public way, from between and opposite 86 and 102 Bremen Street to Gove Street at the rear of 120 Orleans Street.	1	3	1	9	02128	*Richard B. Ross Way, B.P., Private way, from 1325 Boylston Street to 70 Van Ness Street.	5	2	8	10	02215
Reverend Francis X. Coppens Square, Dor., at the junction of Adams Street, Bowdoin Street and Church Street.		3/4	3	3	02120	<b>Richards Street,</b> S.B., Public way, from A Street between Iron Street and West First Street to the South Boston Haul Road.	6	1	2	5	02210
<b>Reverend James J. Murphy Footway,</b> Bri., Public way, from 101 Nonantum Street to 78Tremont Street.	22	4	9	4	02135	<b>Richardson Street,</b> Bri., Public way, from opposite 11 Mackin Street to 482 Western Avenue.	22	5	9	4	02135
<b>Reverend James L. McGovern Footbridge,</b> Dor., passing over William T. Morrissey Boulevard near Boston College High School.						Richfield Park, Dor., Public way, from 51 Richfield Street to approximately 185 feet southwesterly.	15	2	4	3	02125
Note; this footbridge, is under the care, control and custody of the D.C.R. Reverend John M. Chmielinski Square,	13	3	3	3	02125	<b>Richfield Street,</b> Dor., Public way, from 315 Columbia Road at Columbia Terrace to 27 Olney Street. 1 - 29, 2 - 32	15	1	3	3	02125
S.B., at the junction of General William H. Devine Way and General Lawrence J. Logan Way.	7	6/	2	5	02127	31 - 81, 44 - 83 * <b>Rich-Hood Avenue,</b> H.P., Private way, from	15	2	4	3	02125
<b>Reverend Richard A. Burke Street,</b> S.B., Public way, from 266 Dorchester Street to 109 Mercer Steet. 2 - 32, 7	7	5	2	5	02127	<ul><li>124 Summit Street to southeasterly.</li><li>Richmere Road, Dor., Public way, from 739 Cummins Highway to 97 Greenfield Road.</li></ul>	18 18	16 21	5 5	8	02136 02126
19 - 65, 40 - 64 Reverend Robert M. Costello Place, Dor.,	7	5 6	2	5	02127	<b>Richmond Place,</b> B.P., Private way, from opposite 30 Parmenter Street to northeasterly.	3	3	1	1	02113
Private way, from 30 Minot Street to southeasterly. <b>Revere Street,</b> B.P., Public way, from	16	10	3	7	02122	<b>Richmond Street,</b> B.P., Public way, from 101 Atlantic Avenue to 275 Hanover Street. 1 - 125, 2 - 118 130 - 154, 135 - 155	3	1	1	1	02109 02109
Embankment Road between Pinckney Street and West Hill Place to 47 Irving Street. 1 - 93, 2 - 94 96 - 142, 97 - 141	5 5	4 5	8 8	1 1	02114 02114	<b>Richmond Street,</b> Dor., Public way, from 1049 Adams Street to 1100 Washington Street.	-	13	3	7	02109
<b>Revere Street,</b> W.R., Public way, from 8 Alveston Street to Roanoke Avenue opposite 36 Elm Street.	19	6	6	2	02130	<b>Richmond Street Entrance</b> , Dor., from opposite 2171 Dorchester Avenue to 90 Richmond Street.			-		
<b>Rexford Street,</b> Dor., Public way, from 1537 Blue Hill Avenue to 876 Cummins Highway. Odd	18	21	5	7	02126	Note; this is a pathway, passing through Dorchester Park. Richview Street, Dor., Public way, from 75	17	13	3	7	02124
Even Rexhame Street, W.R., Public way, from 292	18	4	4	7	02126	Hillsdale Street, W.R., Public way, from	16	11	3	7	02124
Belgrade Avenue to 41 Colberg Avenue. <b>Reynold Road,</b> H.P., Public way, from 60 Chesterfield Street to 35 Como Road.	20 18	8 20	5	6 8	02131 02136	1913 Centre Street to 66 Montview Street. Ricker Terrace, Bri., Public way, from 11	20	12	6	6	02132
Reynolds Court, B.P. Note; see Monsignor Reynolds Court.	10	20	5	0	02150	Cufflin Street to the Boston and Newton Boundary Line.	22	4	9	4	02135
Reynolds Way, B.P. Note; see Monsignor Reynolds Way.						<b>Rickerhill Road,</b> W.R., Public way, from 197 Manthorne Road to approximately 68 feet northeast of Brucewood Street. 1 - 9, 2 - 36	20	20	6	6	02132
<b>Rhoades Street,</b> Dor., Public way, from 1155 Blue Hill Avenue to between 668 and 676 Morton Street.	14	14	3	7	02124	15 - 37 <b>Ridge Road,</b> Bri., Private way, from 116	20	19	6	6	02132
*Rhoda Street, W.R., Private way, from 1698 Centre Street at the West Roxbury Parkway to 11 Colbert Street.	20	7	6	6	02132	Dustin Street to 139 Murdock Street. Ridge Street, W.R., Public way, from 172	22	6	9	4	02135
<b>Rice Street,</b> Dor., Public way, from near 34 Taylor Street to 59 Walnut Street.	16	10	3	7	02132	Brown Avenue to 171 Sycamore Street. 1 - 37, 2 - 50 47 - 51	19 19	10 13	5 5	2 2	02131 02131
<b>Rich Street,</b> Dor., Public way, from opposite 157 Delhi Street to 169 West Selden Street.	18	2	4	7	02126	*Ridgecrest Drive, W.R., Private way, from opposite 10 Mann Street to 5114 Washington		_			
*Richard Terrace, Dor., Private way, from 39 Wentworth Street to approximately 161 feet northwesterly.	17	8	4	7	02124	Street. *Ridgecrest Terrace, W.R., Private way, from near 33 Ridgecrest Drive to approximately 450 feet southeasterly.	20 20	3	6	6	02132 02132

Street	Wd	Prec	Dist	PWI	D Zip	Street	Wd	Prec	Dist	PWI	D Zip
<b>Ridgemont Street,</b> Bri., Public way, from 47 Gordon Street to approximately 136 feet southwest of 9 Eleanor Street.			0		00104	<b>River Street Place,</b> B.P., Private way, from Public Alley No. 301 at 70 River Street to northwesterly.	5	5	8	1	02108
1 - 47 2 - 64, 63 <b>Ridgeview Avenue,</b> Dor., Public way, from	21 21	6 9	9 9	4 4	02134 02134	<b>River Street Terrace,</b> H.P., Private way, from 946 River Street to approximately 370 feet	18	15	5	8	02136
295 River Street to approximately 83 feet northeast of 18 Donwood Terrace.	18	4	4	7	02126	southeasterly. <b>*Riverbank Place,</b> Dor., Private way, from Gillespie's Lane to 430 River Street.	18	13	5	° 7	02130
<b>Ridgeway Lane,</b> B.P., Public way, from 138 Cambridge Street to Derne Street between Hancock Street and Temple Street.	3	6	1	1	02114	<b>Riverdale Road,</b> Dor., Private way, from southeast of 23 Desmond Road, running	10	1	1	,	02120
Ridgewood Street, Dor., Public way, from 36 Draper Street to 90 Topliff Street. Odd	15	5	4	3	02122	parallel with the Neponset River Reservation to southwest of 15 Duxbury Road, running parallel with the Neponset River Reservation.	18	1	4	7	02126
Even Ridlon Road, Dor., H.P., Public way, from 118	15	7	3	3	02122	<b>Riverdale Street,</b> Bri., Public way, from 52 Raymond Street to 203 Western Avenue.	22	2	9	4	02134
Blake Street to 645 Cummins Highway. 1 - 65, 2 - 70 71 - 79	18 18	6 21	5 5	8 8	02126 02126	<b>Rivermoor Street</b> , W.R., from Gardner Street at 59 Charles Park Road to approximately					
<b>*Riley Road,</b> H.P., Private way, from 236 Neponset Valley Parkway to 45 Sierra Road.	18	20	5	8	02120	1,493 feet southwesterly. Public way, from Gardner Street at 59 Charles Park Road to approximately 734 feet					
<b>Rill Street,</b> Dor., from 97 Hancock Street to southwest of opposite 14 Ware Street.						southwesterly. *Private way, from the end of the public way to approximately 759 feet southwesterly.	20	5	6	6	02132
Public way, from 97 Hancock Street to 14 Ware Street. Private way, from opposite 14 Ware Street to southwesterly.	15	4	3	3	02125	<b>Riverside Square,</b> H.P., from 760 Metropolitan Avenue to 976 River Street. Public way, from 760 Metropolitan Avenue to					
<b>Ring Road,</b> B.P., Private way, from the Hynes Auditorium to northeasterly, running parallel with Boylston Street, in front of the						approximately 525 feet northeasterly and after an interval, from a point approximately 150 feet southeast 976 River Street to 976 River Street.					
Prudential Center and from Boylston Street to Huntington Avenue. <b>Ringgold Street,</b> B.P., Public way, from	4	2	2	1	02115	*Private way, from a point approximately 525 feet northeast of 760 Metropolitan Avenue to a point approximately 150 feet southeast of					
opposite 1 Hanson Street to opposite 68 Waltham Street.	3	7	2	1	02118	976 River Street. Riverview Road, Bri., Public way, from 14	18	15	5	8	02136
<b>Ripley Road,</b> Dor., Public way, from 43 Harvard Street to 24 Vassar Street.	14	2	4	3	02121	Brooks Street to 234 Parsons Street. <b>Riverway</b> , Rox., from near 259 Brookline	22	11	9	4	02135
<b>Risley Road,</b> W.R., Public way, from 101 Hackensack Road to the Boston and Brookline Boundary Line.	20	6	6	6	02167	Avenue at Pilgrim Road opposite Fenway to opposite 914 Huntington Avenue. <b>Note;</b> this is a park road, under the care,					
Rita Road, Dor., Public way, from 597 Gallivan Boulevard to opposite 52 St.	16	10	2	-	00104	control and custody of the D.C.R. 100 - 314 352 - 396	4 10	10 4	8 8	10 10	02215 02215
Brendan Road. Ritchie Street, Rox., Public way, from 1542	16	12	3	7	02124	Roach Street, Dor., Public way, from 1175 Dorchester Avenue to 142 Pleasant Street.	15	4	3	3	02125
Columbus Avenue to 42 Marcella Street. 1 - 17, 2 - 18 19 - 107	11 11	4 2	6 7	10 10	02119 02119	Roanoke Avenue, W.R., Public way, from 16 Alveston Street to opposite 36 Elm Street and	15	-	5	5	02125
20 - 108 <b>River Street,</b> B.P., Public way, from 70	- 11	1	7	10	02119	<ul> <li>opposite 3 Revere Street.</li> <li>*Roanoke Road, H.P., Private way, from near</li> </ul>	19	6	6	2	02130
Beacon Street to Public Alley No. 301. <b>River Street,</b> Dor., H.P., Public way, from	5	5	8	1	02108	97 Wood Avenue to northwest of 121 Pleasantview Street.	10	0	5	0	0212(
1141 Washington Street to the Boston and Dedham Boundary Line. 1 - 141, 2 - 100	17	14	3	7	02126	50 - 116, 111 - 115 59 - 107	18 18	8 6	5 5	8 8	02126 02126
102 - 514, 143 - 249 295 - 633, 520 - 644 637 - 811, 654 - 830	18 18 18	1 4 5	4 4	7 7/8 8	02126 02126 02126 02126	<b>Robbart Lane,</b> H.P., Private way, from opposite 69 Prospect Street to southeasterly.	18	16	5	8	02136
815 - 853 838 - 1070, 857 - 1067	18 18	6 15	5 5 5	8 8	02126 02136	<b>Robert Street,</b> W.R., Public way, from opposite 22 Belgrade Avenue to 902 South Street.					
1072 - 1178, 1073 - 1141 1145 - 1267, 1182 - 1378 1275 - 1299 1306 - 1445	18 18 18 18 18	13 18 13 12 19	5 5 5 5 5	8 8 8 8	02136 02136 02136 02136 02136	1 - 9, 2 - 8 14 - 104, 15 - 97	20 20	2 4	5 5	6 6	02131 02131
1382 - 1916, 1455 - 1915	10	17	5	0	02130						

Street	Wd	Prec	Dist	PWI	) Zip	Street	Wd	Prec	Dist	PWI	) Zip
<b>Robert S. Peabody Circle,</b> W.R., from Franklin Park Road to Glen Lane near and opposite 640 Blue Hill Avenue. <b>Note;</b> this circle, is within Franklin Park, it is under the care, control and custody of the Department.	12	7	7	2	02120	Rockland Street, Rox., Public way, from 95 Dale Street to Kensington Park near 3 Sherman Street. 1 - 27, 2 - 8 10 - 124, 29 - 91	12 12	1 3	7 7	10 10	02119 02119
Boston Parks and Recreation Department. *Roberts Place, H.P., Private way, from 39 West Milton Street to southwesterly.	12 18	7 20	7 5	2 8	02130 02136	<b>Rockland Street,</b> W.R., Public way, from 5290 Washington Street to the Boston and Dedham Boundary Line.	20	15	6	6	02132
<b>Robeson Street,</b> W.R., Public way, from 70 Forest Hills Street to 32 Sigourney Street.	11	7	6	2	02130	<b>Rockledge Street,</b> Rox., Public way, from 64 Lambert Avenue to 9 Thornton Street.	9	5	7	10	02119
Robey Street, Dor., Public way, from 53 Marshfield Street to approximately 263 feet						<b>Rockmere Street,</b> Dor., Public way, from 26 Caspian Way to 15 Grampian Way.	13	10	3	3	02125
southwest of opposite 52 East Cottage Street. 1 - 71, 2 - 72 77 - 105, 78 - 104	8 8	6 5	7 7	3 3	02119 02119	<b>*Rockmount Street,</b> Dor., Private way, from 12 Puritan Avenue to 10 Rock Terrace.	15	2	4	3	02121
<b>Robin Street</b> , W.R., Public way, from 105 La Grange Street to approximately 133 feet				-		<b>Rockne Avenue,</b> Dor., Public way, from 553 Gallivan Boulevard to 61 Hill Top Street.	16	12	3	7	02124
northeast of 392 Park Street. <b>Robin Hood Street,</b> Dor., Public way, from 14 Hartford Street to opposite 40 Magnolia	20	10	6	6	02132	Rockvale Circle, W.R., Public way, from 3430 Washington Street to approximately 570 feet southeasterly.	11	7	6	6	02130
Street. Odd	13	2	7	3	02125	*Rockview Place, W.R., Private way, from 10 Rockview Street to southeasterly.	19	4	6	2	02130
Even <b>Robinson Street,</b> Dor., Public way, from 161 Adams Street to 31 Draper Street.	13 15	4 9	7 3	3 3	02125 02122	Rockview Street, W.R., Public way, from 44 Green Street to 57 Spring Park Avenue. 1 - 25, 2 - 70 49 - 91	19 19	4 5	6 6	2 2	02130 02130
<b>Robinwood Avenue,</b> W.R., Public way, from 536 Centre Street to opposite 40 Rockview Street.						78 - 118, 93 - 115 <b>Rockville Park</b> , Rox., from 162 Warren Street	19	6	6	2	02130
1 - 107, 40, 40A, 42, 48 2 - 108, Except for above and below addresses.	19 19	5 4	6 6	2 2	02130 02130	to approximately 225 feet northeasterly and from 188 Warren Street to approximately 350 feet southeasterly to approximately 38 feet					
66, 72 <b>Robken Road,</b> W.R., Public way, from 15 Hazelmere Road to opposite 44 Selwyn	19	5	6	2	02130	northeasterly. Public way, from 162 Warren Street to approximately 225 feet northeasterly and from 188 Warren Street to approximately 350 feet each each could be accounted by the strength of					
Street. *Rock Avenue, Dor., Private way, from 229	20	1	5	6	02131	feet southeasterly. *Private way, from a point approximately 225 feet northeast of 162 Warren Street to					
<ul> <li>Norfolk Street to northwesterly.</li> <li>*Rock Road, Dor., H.P., Private way, from</li> </ul>	17	7	4	7	02124	approximately 38 feet northeasterly. *Rockway Street, Dor., Private way, from 61	12	1	7	10	02119
158 Greenfield Road to southwesterly.	18	6	5	8	02126	Regis Road to 19 Rexford Street. Rockwell Street, Dor., Public way, from 90	18	21	5	7	02126
*Rock Terrace, Dor., Private way, from 63 Olney Street to Rockmount Street. Odd Even	15 14	2	4 4	3 3	02121 02121	Milton Avenue to 801 Washington Street. Odd Even	17 17	8 10	4 4	7 7	02124 02124
<b>Rockdale Street,</b> Dor., Public way, from 853 Cummins Highway to 11 Rector Road.	18	4	4	8	02126	<b>Rockwood Street,</b> W.R., Public way, from 295 Pond Street to the Boston and Brookline Boundary Line.	19	2	6	2	02130
Rockford Street, Dor., Public way, from 15 Clifton Street to 504 Dudley Street. Odd	8	6	7	3	02119	<b>Rockwood Terrace,</b> W.R., Public way, from 29 Rockwood Street to approximately 480 feet easterly and southerly.	19	2	6	2	02130
Even *Rock Hill Road, W.R., Private way, from 12	8	5	7	3	02119	Rocky Nook Terrace, W.R., Public way, from	17	2	0	2	02150
Paul Gore Street to 38 Paul Gore Street.	19	1	6	2	02130	46 Glen Road to approximately 260 feet northeasterly.	11	7	6	2	02130
<b>*Rockingham Avenue,</b> W.R., Private way, from 5095 Washington Street to approximately 315 feet northwesterly.	20	3	6	6	02132	Rodman Street, W.R., Public way, from 65 Patten Street to 170 Wachusett Street.	19	7	6	2	02130
Rockingham Road, Dor., Public way, from 711 Cummins Highway to 125 Greenfield			_	6		*Rodney Street, Bri., Private way, from 667 Cambridge Street to northeasterly.	21	6	9	4	02135
Road. Rockland Avenue, Rox., Public way, from 43	18	21	5	8	02126	<b>Rogers Street,</b> S.B., Public way, from 374 Dorchester Street to 32 General William H. Devine Way.	7	6	2	5	02127
Dale Street to 20 Rockland Street.	12	3	7	10	02119	Rogers-Crowley Way, S.B. Note; see Crowley-Rogers Way.					

Street	Wd	Prec	Dist	PWI	) Zip	Street	Wd	Prec	Dist	PW	D Zip
<b>Rogers Park Avenue,</b> Bri., Public way, from opposite 120 Foster Street to 217 Lake Street. 1 - 17 2 - 66	22 22	8 10	9 9	4	02135 02135	<b>Rosemary Street,</b> W.R., Public way, from 158 South Street to approximately 510 feet southeasterly at the M.B.T.A. Railroad.	11	10	6	2	02130
21 - 65 Roland Street, Chsn., Public way, from the	22	9	9	4	02135	<b>*Rosemere Court,</b> W.R., Private way, from between 12 and 24 Florence Street to approximately 125 feet northeasterly.	19	10	5	2	02131
M.B.T.A. Railroad to the Boston and Somerville Boundary Line.	2	7	1	1	02129	<b>Rosemont Street,</b> Dor., Public way, from 496 Adams Street to opposite 74 Train Street.					
<b>Rollins Place,</b> B.P., Private way, from 25 Revere Street to northwesterly.	5	4	8	1	02114	Odd Even	16 16	7 5	3 3	7 7	02122 02122
<b>*Rollins Street,</b> B.P., Private way, from between 519 and 535 Harrison Avenue to 1310 Washington Street.	3	7	2	1	02118	Rosemont Street, H.P., Public way, from 107 Taunton Avenue to 19 Tileston Street.	18	5	5	8	02126
*Romar Terrace, Rox., Private way, from 140 Cedar Street to southwesterly.	11	1	7	10	02119	<b>Roseway</b> , W.R., Public way, from 470 Centre Street to approximately 506 feet southeasterly.	19	3	6	2	02130
<b>*Romsey Circle,</b> Dor., Private way, from 29 Romsey Street to southwesterly.	13	8	3	3	02125	Rosewood Street, Dor., Public way, from 837 Cummins Highway to 27 Rector Road.	18	4	4	8	02126
<b>Romsey Street,</b> Dor., Public way, from 1002 Dorchester Avenue to opposite 115 Sydney Street.	13	8	3	3	02125	<b>Roslin Street,</b> Dor., Public way, from 60 Ocean Street to between 726 and 740 Washington Street.	17	9	4	7	02124
Ronald Street, Dor., from 9 Brinsley Street to the M.B.T.A. Railroad. Public way, from 9 Brinsley Street to approximately 88 feet southeast of 23 Morse Street.						<b>Roslindale Avenue,</b> W.R., Public way, from 784 West Roxbury Parkway between Nikisch Avenue and Orange Street to approximately 90 feet northeast of 107 Albano Street. 68 - 128, 73 - 151	20	29	5	6	02131
*Private way, from the end of the public way to the M.B.T.A. Railroad.	14	4	4	3	02121	132 - 288, 155 - 289 <b>*Roslyn Place,</b> W.R., Private way, from 151	20	-	5	6	02131
<b>Ronan Street,</b> Dor., Public way, from 26 Bellevue Street to approximately 378 feet southeasterly.	15	4	3	3	02125	Chestnut Avenue to northwesterly. <b>*Ross Place,</b> S.B., Private way, from 130 O	19 6	1	6 2	2	02130 02127
<b>Rosa Street,</b> H.P., Public way, from 943 River Street to approximately 580 feet northwesterly at the Wesley G. Ross						Street to easterly. <b>*Ross Road,</b> Dor., Private way, from 546 Gallivan Boulevard to 176 Minot Street.	16	9	2	7	02127
Playground. 1 - 91, 2 - 110 99 - 151, 118 - 166	18 18	15 8	5 5	8 8	02136 02136	*Ross Way, B.P. Note; see Richard B. Ross Way.					
Rosaria Street, Dor., Public way, from 59 Chickatawbut Street to 89 Oakton Avenue.	16	9	3	7	02122	Rosselerin Road, Dor., Public way, from 40 Daly Street to opposite 112 Train Street.	16	7	3	7	02122
Rosebery Road, Dor., H.P., Public way, from 86 Greenfield Road to 98 Taunton Avenue.	10	ŕ	_	0	00106	Rosseter Street, Dor., Public way, from 96 Bowdoin Avenue to 39 Eldon Street.	14	4	4	3	02121
Odd Even	18 18	6 5	5 5	8 8	02126 02126	<b>Rossmore Road,</b> W.R., Public way, from 281 Forest Hills Street to 3520 Washington Street.	11	8	6	2	02130
<ul> <li>Roseclair Street, Dor., Public way, from 256 Boston Street to 857 Dorchester Avenue at 39 Mt. Vernon Street.</li> <li>Rosecliff Street, W.R., Public way, from</li> </ul>	7	9	2	3	02125	<b>Roswell Street,</b> Rox., Public way, from 63 Langdon Street between George Street and Norfolk Avenue opposite Cedric Street to opposite 89 Shirley Street.	8	6	7	3	02119
opposite 130 Kittredge Street to 4374 Washington Street.	18	10	5	6	02131	*Rougemont Place, Rox., Private way, from opposite 1926 Columbus Avenue near 22			7		
<b>Rosecliff Terrace,</b> W.R., Public way, from 29 Rosecliff Street to approximately 235 feet southwesterly.	18	10	5	6	02131	West Walnut Park to southwesterly. <b>Round Hill Street,</b> Rox., Public way, from 60 Day Street to 81 Walden Street.	11 10	4	7 6	10 10	02119 02130
<b>Rosedale Street,</b> Dor., Public way, from 533 Washington Street to 73 Whitfield Street.	17	3	4	7	02124	*Rowe Court, W.R., Private way, from 134 Rowe Street to 148 Rowe Street.	10	10	5	2	02130
<b>Rose Garden Circle,</b> Bri., Public way, from 242 Foster Street to approximately 233 feet	22	9	9	4	02135	<b>Rowe Street,</b> W.R., Public way, from 161 Brown Avenue to opposite 71 Seymour Street.	19	10	5	2	02131
southeasterly. <b>Roseglen Road,</b> H.P., Public way, from 59 Birchcroft Road to approximately 210 feet northeasterly.	18	6	5	4	02135	Rowell Street, Dor., Public way, from 65 Cushing Avenue to 90 Hancock Street. Odd	13	6	3	3	02125
Roseland Street, Dor., Public way, from 1735 Dorchester Avenue to opposite 43 Samoset Street.	16	3	3	7	02120	Even <b>*Rowen Court,</b> W.R., Private way, from 13 Union Avenue to northwesterly.	13 11	5 7	7 6	3 2	02125 02130
Silot.	10	5	5	/	02127	1					

Street	Wd	Prec	Dist	PWI	D Zip	Street	Wd	Prec	Dist	PWI	) Zip
Rowena Street, Dor., Public way, from opposite 35 Bushnell Street to 21 Carruth Street.	16	8	3	7	02124	<b>Ruggles Street,</b> Rox., Public way, from opposite 499 Huntington Avenue to 1175 Tremont Street opposite Whittier Street and after an interval, from opposite 1155 Tremont					
<b>*Rowe's Wharf</b> , B.P., Private way, from Atlantic Avenue between East India Row and Seaport Boulevard opposite High Street.	3	6	1	1	02110	Street at Columbus Avenue to 2193 Washington Street. 1 - 237, 148 - 238	9	4	7	10	02119
<b>Rowley Street,</b> Dor., Public way, from 94 Houghton Street to Worrell Street near Pope's Hill Street.	16	5	3	7	02122	2 - 40 42 - 144 245 - 379, 250 - 380	9 9 4	5 5 9	7 7 7	10 10 10	02119 02120 02115
Roxana Street, H.P., Public way, from 1467 River Street to opposite 27 Sunnyside Street.	18	19	5	8	02136	Rumford Road, W.R., from 367 Baker Street to 106 Sanborn Avenue.					
<b>Roxbury Court,</b> Rox., Public way, from 55 Malcolm X Boulevard and Roxbury Street to approximately 238 feet northeasterly.	9	5	7	10	02120	Public way, from 367 Baker Street to 96 Chesbrough Road. *Private way, from 89 Chesbrough Road to 106 Sanborn Avenue.					
<b>Roxbury Street,</b> Rox., Public way, from Anita Terrace to Malcolm X Boulevard and after an interval, from near 55 Malcolm X Boulevard to 2242 Washington Street						1 - 19 2 - 20 23 - 37, 24 - 32	20 20 20	5 17 13	6 6 6	6 6 6	02132 02132 02132
to 2343 Washington Street. 1 - 321, 2 - 286 292 - 316	9 11	5 1	7 7	10 10	02119 02119	Rundel Park, Dor., from 297 Ashmont Street to near 40 Elmer Road. Public way, from 297 Ashmont Street to					
Roxton Street, Dor., Public way, from 150 Glenway Street to 99 Greenwood Street.	14	2	4	3	02121	<ul> <li>approximately 253 feet southeasterly.</li> <li>*Private way, from the end of the public way to near 40 Elmer Road.</li> </ul>	16	8	3	7	02124
Royal Street, Bri., Public way, from opposite 53 Coolidge Road to near 500 Lincoln Street. Odd Even	22 22	1 2	9 9	4 4	02134 02134	<b>*Running Brook Road,</b> W.R., Private way, from 69 Woodley Avenue to opposite 136 Woodley Avenue.	20	3	6	6	02132
Royce Road, Bri., Public way, from 29	22	2	,	•	02154	<b>Rusfield Street,</b> Rox., Public way, from near 32 Allerton Street to 953 Massachusetts					
Brainerd Road to 1246 Commonwealth Avenue.	21	5	9	4	02134	Avenue.	8	6	7	10	02119
<b>Roys Street,</b> Rox., Public way, from 18 Chestnut Avenue to 39 Lamartine Street.	10	7	6	2	02130	<b>Rushmore Street,</b> Bri., from 97 Academy Hill Road to 28 Mt. Vernon Street. Public way, from 97 Academy Hill Road to					
<ul><li>Roy Smith Bridge, Dor., that portion of the Southeast Expressway, over the Neponset River, connecting with the Sargent William G. Walsh Memorial Expressway.</li><li>Note; this bridge, is under the care, control</li></ul>						<ul> <li>approximately 420 feet northwesterly.</li> <li>*Private way, from the end of the public way to 28 Mt. Vernon Street.</li> <li>Ruskin Road, H.P., Private way, from 1 Farrar</li> </ul>	22	9	9	4	02135
and custody of the M.D.O.T. Rozella Street, Dor., Public way, from 440						Avenue at 129 Wood Avenue to 99 Farrar Avenue.					
Adams Street to opposite 15 Elmdale Street.	16	5	3	7	02122	<b>Note;</b> the portion of Ruskin Road, from 99 Farrar Avenue to approximately 125 feet northerly, is open to public travel.	18	8	5	8	02136
Ruffing Street, H.P., Public way, from 25 Lodgehill Road to 161 Sherrin Street.	18	22	5	8	02136	Ruskin Street, W.R., Public way, from 225 Corey Street to between 608 and 634 Weld					
<b>Rugby Road,</b> Dor., Public way, from 677 Cummins Highway to 149 Greenfield Road. 1 - 23, 2 - 46	18	21	5	8	02126	Street. Ruskindale Road, H.P., Public way, from	20	20	6	6	02132
25 - 41 Rugdale Road, Dor., Public way, from 14	18	6	5	8	02126	opposite 40 Ralston Road to 122 Wood Avenue. 1 - 165, 2 - 164	18	6	5	8	02126
Valley Road to 1020 Washington Street. Odd Even	17 17	13 4	3 3	7 7	02124 02124	171 - 211, 172 - 210 <b>Russell Street,</b> Chsn., Public way, from 27	18	5	5	8	02120
Rugg Road, Bri., Public way, from 84						Auburn Street, Chin, Fublic Way, Holi 27 Auburn Street to 36 Pearl Street. 1 - 15, 2 - 16	2	5	1	1	02129
Braintree Street to 441 Cambridge Street. <b>Ruggles Court,</b> Rox., Public way, from opposite 13 Ruggles Street to approximately	22	2	9	4	02134	15B - 49 18 - 120, 93 - 119 51 - 91 1/2	2 2 2	6 6 5	1 1 1	1 1 1	02129 02129 02129
259 feet southwesterly.	9	5	7	10	02119	Russett Road, W.R., Public way, from 10 Esther Road to the Boston and Brookline Boundary Line.	-	-	-	-	
						1 - 75, 2 - 76 80 - 180, 83 - 185	20 20	7 19	6 6	6 6	02132 02132
						Rustic Road, W.R., Public way, from 205 Bellevue Street to 52 Emmonsdale Road.	20	14	6	6	02132

Street	Wd	Prec	Dist	PW	D Zip	Street	Wd	Prec	Dist	PW	D Zip
<b>Rustlewood Road,</b> W.R., Public way, from 194 Corey Street to approximately 390 feet southwesterly.	20	18	6	6	02132	Rutland Street, B.P., Public way, from 692 Tremont Street to near 1601 Washington Street.	0				
<b>Ruth Street,</b> E.B., Public way, from Brigham Street to 210 Marginal Street and 195 Webster Street.	1	1	1	9	02128	Odd Even Rutledge Street, W.R., Public way, from 56	9 9	1	2 7	1	02118 02118
Rutherford Avenue, Chsn., Public way, from New Rutherford Avenue near City Square to 31 Union Street and after an interval, from	I	1	1	7	02128	Bellevue Street, W.K., Fubic way, Holl 30 Bellevue Street to 167 Park Street. 1 - 29, 2 - 12 16 - 30	20 20	11 14	9 9	6 6	02132 02132
New Rutherford Avenue near West School Street to 24 Cambridge Street at Sullivan Square. 1 - 269, 2 - 330	2	1	1	1	02129	Ruxton Road, Dor., Public way, from 63 Ridlon Road to 21 Rugby Road. Odd Even	18 18	21 6	5 5	8 8	02126 02126
277 - 419 350 - 628, 425 - 627	2 2 2	6 7	1	1 1	02129 02129	Ryan Road, Bri., Public way, from near 15 Keenan Road to approximately 96 feet					
<b>*Ruthven Park</b> , Rox., Private way, from 71 Ruthven Street to southwesterly.	12	9	7	10	02121	northeasterly and approximately 150 feet southwesterly.	22	12	9	4	02135
<b>Ruthven Street,</b> Rox., Public way, from 55 Elm Hill Avenue to 346 Walnut Avenue. 1 - 25, 2 - 106 53 - 187, 122 - 198	12 12	8 9	7 7	10 10	02121 02121	<b>Ryder Hill Road,</b> Bri., Public way, from 128 Brayton Road to approximately 176 feet southwesterly.	22	4	9	4	02135
<b>Rutland Square,</b> B.P., Public way, from 488 Columbus Avenue to 705 Tremont Street.	4	4	7	1	02118						



Street	Wd	Prec	Dist	PWI	D Zip	Street	Wd	Prec	Dist	PWI	D Zip
Sachem Street, Rox., Public way, from 61 Calumet Street to 80 Parker Hill Avenue. 1 - 19, 2 - 12	10	3	8	10	02120	Sanborn Avenue, W.R., Public way, from opposite 18 Tarleton Road to 366 Vermont Street.					
16 - 42, 35 - 41 46 - 80, 47 - 81	10 10 10	5 4	8 8	10 10 10	02120 02120 02120	1 - 139, 64 - 140 2 - 60 143 - 153, 144 - 154	20 20 20	13 5 17	6 6 6	6 6 6	02132 02132 02132
<ul> <li>Sackville Street, Chsn., Public way, from 277</li> <li>Bunker Hill Street to 354 Medford Street.</li> <li>Saco Street, Dor., Public way, from 12</li> </ul>	2	5	1	1	02129	Sanderson Place, Bri., Public way, from 30 Faneuil Street to approximately 345 feet					
Neponset Avenue to approximately 297 feet northeasterly.	16	2	3	7	02122	southwesterly. Sandgrav Road, Chsn., Public way, from New Rutherford Avenue opposite 46 Rutherford	22	12	9	4	02135
Safford Street, H.P., Public way, from 612 Metropolitan Avenue to 175 Wood Avenue.	18	8	5	8	02136	Avenue to approximately 365 feet southwesterly.	2	1	1	1	02129
Sagamore Street, Dor., Public way, from 72 Savin Hill Avenue to opposite 52 Sudan Street.						*Sandpiper Lane, W.R., Private way, from Kingbird Road to Osprey Way.	14	9	4	7	02124
1 - 31, 2 - 50 35 - 49 51 - 75, 54 - 74	13 13 13	9 10 8	3 3 3	3 3 3	02125 02125 02125	Sanford Street, Dor., Public way, from 49 Cedar Street to 1221 Washington Street.	17	14	3	7	02126
Salcombe Street, Dor., Public way, from 108 Cushing Avenue to 125 Stoughton Street.	10	ć			00105	*Sanford Street, H.P., Private way, from 64 Vallaro Road to the Boston and Dedham Boundary Line.	10	10	_	0	
Odd Even	13 13	6 9	3 3	3 3	02125 02125	Odd Even	18 18	19 20	5 5	8 8	02136 02136
Salem Street, B.P., Public way, from 42 Charter Street to near 46 Cross Street between Endicott Street and Hanover Street.						Sanger Street, S.B., Public way, from 474 East Eighth Street to 447 East Seventh Street.	7	3	2	5	02127
1 - 169, 2 - 76 78 - 134 136 - 160	3 3 3	3 4 3	1 1 1	1 1 1	02113 02113 02113	San Juan Street, B.P., Public way, from 385 Shawmut Avenue to 419 Shawmut Avenue.	9	1	2	1	02118
162 - 202, 171 - 211	3	2	1	1	02113	Santuit Street, Dor., Public way, from 9 Roseland Street to 156 Welles Avenue.	16	3	3	7	02124
Salem Street, Chsn., Public way, from 102 High Street to 271 Main Street.	2	6	1	1	02129	Saranac Street, Dor., Public way, from 740 Adams Street to 155 Minot Street.	16	9	3	7	02122
Salem Street Avenue, Chsn., Public way, from 108 High Street to 8 Salem Street.	2	6	1	1	02129	Saratoga Place, E.B., Private way, from opposite 13 Saratoga Street to northwesterly.	1	6	1	9	02128
*Salem Hill Court, Chsn., Private way, from opposite 7 Holden Row to 8 Pearl Street.	2	6	1	1	02129	Saratoga Street, E.B., Public way, from Central Square at 235 Meridian Street to the Boston and Winthrop Boundary Line.					
<b>*Salerno Place,</b> S.B., Private way, from 528 East Seventh Street to northerly.	7	2	2	5	02127	1 - 259, 2 - 258 301 - 601, 302 - 586	1 1	6 10	1 1	9 9	02128 02128
Salina Road, Dor., Public way, from 5 Pope's Hill Street to 12 Southwick Street.	16	7	3	7	02122	588 - 864, 603 - 863 865 - 979, 866 - 986 992 - 1276, 993 - 1275	1 1 1	11 13 12	1 1 1	9 9 9	02128 02128 02128
*Salisbury Park, Dor., Private way, from 111 Park Street to northwesterly.	16	1	3	7	02122	<b>*Sargent Crossway</b> , W.R., Private way, from 329 Perkins Street to the Boston and					
Salman Street, W.R., Public way, from 39 Crosstown Avenue to opposite 43 Fairlane Road.	20	15	6	10	02132	Brookline Boundary Line. Sargent Square, Rox., at the junction of the	19	3	6	2	02146
<b>Salt Lane,</b> B.P., Public way, from Creek Square at Scott Alley to 25 Union Street.	3	6	1	1	02108	entrance to Franklin Park, Seaver Street and Walnut Avenue.	12	8	7	2	02130
Salutation Street, B.P., Public way, from 372 Commercial Street to 439 Hanover Street.	3	1	1	1	02109	Sargent Street, Dor., Public way, from 51 Hartford Street to 94 Howard Avenue.	13	4	7	3	02125
Sammett Avenue, W.R., Public way, from Toppan Avenue to approximately 290 feet northerly and approximately 260 feet southerly.	18	7	5	2	02131	<ul> <li>Sargent's Wharf, B.P., Private way, from opposite 266 Commercial Street at the end of Eastern Avenue.</li> <li>Sargent William G. Walsh Memorial</li> </ul>	3	1	1	1	02109
Samoset Street, Dor., Public way, from 167 Centre Street to 144 Welles Avenue.	16	3	3	2	02131	<b>Expressway,</b> Dor., the portion of the Southeast Expressway, from its connection with the General Casimir Pulaski Skyway to					
<b>*Samuel Morse Way</b> , Chsn., Private way, from 25 Corey Street to 66 Decatur Street.	2	2	1	1	02129	the Roy Smith Bridge. <b>Note;</b> this expressway, is under the care, control and custody of the M.D.O.T.					
						Saunders Street, Bri., Public way, from 587 Cambridge Street to 78 North Beacon Street.	21	6	9	4	02134
						1					

Street	Wd	Prec	Dist	PWI	) Zip	Street	Wd	Prec	Dist	PW	D Zip
Savannah Avenue, Dor., from 118 Almont Street to 700 Cummins Highway. Public way, from 118 Almont Street to 25						Schiller Road, W.R., Public way, from 37 Rockland Street to the Boston and Dedham Boundary Line.	20	15	6	6	02132
Monterey Avenue and after an interval, from a point approximately 124 feet northeast of between 57 and 75 Messinger Street to 700						Schiller Street, Rox., Public way, from 188 Heath Street to 91 Minden Street.	10	6	6	10	02130
Cummins Highway. *Private way, from near 20 Monterey Avenue to a point approximately 124 feet northeast of between 57 and 75 Messinger Street. 1 - 137, 2 - 132 136 - 250, 139 - 249	18 18	3 21	5 5	7 7	02126 02126	Schirmer Road, W.R., Public way, from 128 Church Street to 121 Willow Street. 1 - 89, 2 - 88 92 - 126 93 - 125	20 20 20	19 18 20	6 6 6	6 6 6	02132 02132 02132
Saville Street, W.R., Public way, from 334 Park Street and 45 Woodard Road to 201 Stratford Street.						School Street, B.P., Public way, from 58 Tremont Street to 283 Washington Street. Note; there is a branch to School Street, from 10 School Street to 315 Washington Street.	3	6	1	1	02108
Odd Even	20 20	11 10	6 6	6 6	02132 02132	<b>School Street,</b> Bri., Private way, from 46 South Waverly Street to southwesterly.	22	5	9	4	02135
Savin Street, Rox., Public way, from opposite 270 Blue Hill Avenue to 390 Warren Street.	12	6	7	10	02119	School Street, Chsn., Public way, from between 220 and 230 Bunker Hill Street to					
<ul> <li>Savin Hill Avenue, Dor., Public way, from 80</li> <li>Pleasant Street to and then around Savin Hill to 432 Savin Hill Avenue.</li> <li>Note; the bridge, crossing over the Southeast Expressway and the M.B.T.A. Railroad, is</li> </ul>						231 Main Street. 1 - 21 2 - 22 26 - 90, 27 - 91	2 2 2	1 6 5	1 1 1	1 1 1	02129 02129 02129
know as the John T. Marr Bridge, this bridge, is under the care, control and custody of the M.D.O.T. 1 - 37	15	4	3	3	02125	School Street, Dor., Public way, from 70 Harvard Street at Thane Street to 427 Washington Street.	17	1	4	3	02124
2 - 82 39 - 81 83 - 389, 84 - 432	13 15 13	9 6 10	3 3 3	3 3 3	02125 02125 02125 02125	School Street, Rox., W.R., Public way, from between 170 and 186 Amory Street to 427 Walnut Avenue. 1 - 91, 2 - 90	11	5	7	2	02119
Savin Hill Court, Dor., Public way, from 371 Savin Hill Avenue to approximately 258 feet						94 - 188, 95 - 179	11	4	6	2	02119
northeasterly. Savin Hill Lane, Dor., Private way, from 249	13	10	3	3	02125	*School Street Place, W.R., Private way, from 16 Cleaves Street to 37 School Street.	11	5	7	2	02119
Savin Hill Avenue to southeasterly. *Savin Hill Terrace, Dor., Private way, from 225 Savin Hill Avenue to southeasterly.	13	10	3	3	02125 02125	*School House Court, Chsn., Private way, from Charles Street Place to approximately 177 feet southeasterly.	2	7	1	1	02129
Savoy Street, B.P., Public way, from 495 Harrison Avenue to 1284 Washington Street.	3	10 7	3 2	3	02123	*Schortmann's Terrace, W.R., Private way, from opposite 27 Goethe Street to 65 Rockland Street.	20	15	6	6	02132
Sawyer Avenue, Dor., Public way, from 95 Cushing Avenue to 85 Pleasant Street. 1 - 113, 20 - 78	13	9	3	3	02125	<b>*Schrepel Place,</b> S.B., Private way, from 550 East Third Street to northerly.	6	5	2	5	02127
80 - 114 <b>*Sawyer Terrace,</b> Bri., Private way, from 66	13	6	3	3	02125	Schroeder Plaza, Rox., near 1199 Tremont Street between Prentiss Street and Ruggles Street.					
Ashford Street to approximately 258 feet northeasterly. 1 - 15, 16 - 20	21	3	9	4	02134	Note; this is the location of the City of Boston Police Headquarters.	9	4	7	10	02120
2 - 12 Saxton Street, Dor., Public way, from 67 Romsey Street to 84 Savin Hill Avenue.	21	4	9	4	02134	*Schubert Street, W.R., Private way, from 4629 Washington Street to approximately 256 feet northwesterly at the West Roxbury Parkway.	20	9	5	6	02131
1 - 83, 58 - 76 2 - 56 87 - 115, 90 - 120	13 13 13	10 9 8	3 3 3	3 3 3	02125 02125 02125	Schuyler Street, Rox., Public way, from 515 Blue Hill Avenue to 90 Elm Hill Avenue.	12	7	7	10	02121
Saybrook Street, Bri., Public way, from 102 Dustin Street to 218 Market Street.	22	6	9	4	02135	Scollay Square, B.P., Public way, from Court Street and Tremont Street to Somerset Street and Sudbury Street.	3	6	1	1	02114
<b>*Saybrook Terrace,</b> Bri., Private way, from 18 Saybrook Street to northeasterly.	22	6	9	4	02135	<b>Scotia Street,</b> Rox., Public way, from 40 Dalton Street to St. Cecilia Street.	4	6	8	1	02115
<b>*Sayward Place,</b> S.B., Private way, from opposite 19 Woodward Street to northeasterly.	7	5	2	5	02127	Scott Alley, B.P., Public way, from Creek Square at Salt Lane to 24 North Street.	4	6	8 1	1	02113
Sayward Street, Dor., Public way, from opposite 61 Bird Street to 468 Columbia Road.	15	1	3	3	02125	*Scott Place, S.B., Private way, from 708 East Fifth Street to northerly.	6	8	2	5	02100
						1					

Street	Wd	Prec	Dist	PWI	D Zip	Street	Wd	Prec	Dist	PWI	) Zip
Scottfield Road, Bri., Public way, from 1356 Commonwealth Avenue to 208 Kelton Street.	21	8	9	4	02134	Sedgwick Street, W.R., Public way, from 25 John A. Andrew Street to 34 South Street.	10	ŕ			
Scribner Road, H.P., Public way, from 57 Sunnyside Street to approximately 194 feet						1 - 119, 100 - 120 2 - 88	19 19	6 9	6 6	2 2	02130 02130
northwesterly. Seaborn Street, Dor., Public way, from 74	18	19	5	8	02136	*Seeanar Road, W.R., Private way, from 164 Florence Street to approximately 654 feet northeasterly.	19	13	5	2	02131
Centre Street to 45 Kenwood Street. *Seafood Way, S.B., Private way, from Fid	17	6	4	7	02124	Sefton Street, Dor., H.P., Public way, from					
Kennedy Avenue to northeasterly.	6	1	2	5	02210	196 Greenfield Road to 33 Mariposa Street. Segel Street, W.R., Public way, from 267	18	6	5	8	02126
Seager Court, Bri., Private way, from 16 Faneuil Street to southwesterly.	22	12	9	4	02135	Chestnut Avenue to approximately 230 feet northwesterly. Odd	19	4	6	2	02130
<b>Seaport Boulevard,</b> B.P., S.B., Public way, from 440 Atlantic Avenue to D Street at 212 Northern Avenue.						Even Selden Street, Dor., Public way, from 105	19	6	6	2	02130
<b>Note;</b> the portion of Seaport Boulevard, from B Street to D Street at 212 Northern Avenue, is under the care, control and custody of the						Milton Avenue to between 920 and 952 Morton Street.	17	10	4	7	02124
M.P.A. Seaport Lane, S.B., Private way, from	3	6	1	5	02210	Selkirk Road, Bri., Public way, from 69 Chiswick Road to 143 Kilsyth Road. 1 - 25, 2 - 24	21	14	9	4	02146
Congress Street between D Street and World Trade Center Avenue to 200 Seaport Boulevard.						44 - 58, 45 - 63 <b>*Selma Street,</b> E.B., Private way, from 93	21	13	9	4	02146
<b>Note;</b> this lane, is under the care, control and custody of the M.P.A.	6	1	2	5	02210	Gladstone Street, W.R., from opposite 50	1	13	1	9	02128
Searle Road, W.R., Public way, from 84 La Grange Street to opposite 78 Maplewood Street.	20	10	6	6	02132	Farquhar Street to Morrison Street at the rear of 16 Weld Street. Public way, from opposite 50 Farquhar Street					
Seattle Street, Bri., Public way, from 163 Cambridge Street to approximately 398 feet northwest of 46 Hopedale Street.	22	1	9	4	02134	to 2 Robken Road. *Private way, from 1 Robken Road to Morrison Street at the rear of 16 Weld Street.	20		_	6	02121
*Seaver Place, B.P., Private way, from 263 Tremont Street to opposite 80 Warrenton			-	·	02101	1 - 131, 66 - 132 2 - 64	20 20	1 4	5 5	6 6	02131 02131
Street.	5	1	2	1	02116	Seminary Street, Chsn., Public way, from 12 Austin Street to opposite 16 Lawrence Street.	2	1	1	1	02129
Seaver Square, Rox., at the junction of Cabot Street and Ruggles Street.	9	4	7	10	02120	Seminole Street, Dor., H.P., Public way, from 575 Cummins Highway to opposite 99 Wood Avenue.	18	6	5	8	02126
Seaver Street, Dor., Rox., Public way, from 37 Erie Street to 366 Walnut Avenue. 2 - 44	12	8	7	10/2	02121	Semont Road, Dor., Public way, from 1740	10	0	5	0	02120
52 - 88 94 - 304 and Franklin Park.	12 12	9 7	, 7 7	10/2 10/2	02121 02121	Dorchester Avenue to opposite 30 St. Marks Road.	16	4	3	7	02124
315 - 365, 324 - 364 380 - 432, 381 - 431	14 14	3 6	4 4	3 3	02121 02121	*Senator Bolling Circle, W.R., Private way, from 367 Harvard Street to 401 Harvard Street.	14	9	4	7	02124
Seaver Street, E.B., Public way, from 403 Sumner Street to 188 Webster Street.	1	1	1	9	02128	Senders Court, H.P., Public way, from 48 Dietz Road to approximately 450 feet	17	,	т	,	02124
Seaverns Avenue, W.R., Public way, from 672 Centre Street to between 1 and 30 Elm Street.	19	6	6	2	02130	southeasterly and southwesterly.	18	19	5	8	02136
<b>Sea View Avenue,</b> E.B., Public way, from opposite 20 Drumlin Road to 99 Orient Avenue.	1	14	1	9	02128	<ul><li>Sentry Hill Place, B.P., Private way, from 79 Revere Street to northeasterly.</li><li>Service Place, Rox., Public way, from</li></ul>	5	4	8	1	02114
*Sea View Terrace, Dor., Private way, from 349 Savin Hill Avenue to northeasterly.	13		3	3	02125	Theodore A. Glynn Way at the rear of 133 Southampton Street to approximately 146 feet northwesterly.	8	6	7	1	02118
Second Avenue, Chsn., Private way, from Sixth Street between First Avenue and Third						Service Road, E.B., from Lovell Street to Neptune Road.	0	Ū	,		02110
Avenue to Sixteenth Street between First Avenue and Third Avenue.	2	2	1	1	02129	<b>Note:</b> this road, is under the care, control and custody of the M.D.O.T	1	10	1	9	02128
Second New Way, H.P., Public way, from 1 Nott Street opposite 87 Fairmount Avenue to Walnut Street.	18	13	5	8	02136	Seventh Street, Chsn., Public way, from First Avenue between Ninth Street and Sixthe Street to 38 Third Avenue.	2	2	1	1	02129
Sedalia Road, Dor., Public way, from 80 Beaumont Street to opposite 90 Elmer Road.	16	8	3	7	02124	Sewall Street, Rox., Public way, from 19 Delle Avenue to 1466 Tremont Street.	10	2	8	10	02120
						I					

Street	Wd	Prec	Dist	PWI	D Zip	Street	Wd	Prec	Dist	PW	D Zip
<b>*Sexton Court,</b> Dor., Private way, from 227 Boston Street to northwesterly.	7	9	2	3	02125	*Sheafe Street, Chsn., Private way, from 12 Cook Street to opposite 7 Cook Street Court.	2	5	1	1	02129
Seymour Road, W.R., Private way, from opposite 6 Banks Street to 354 Corey Street.	20	17	6	6	02132	<b>Sheffield Road,</b> W.R., Public way, from 96 Selwyn Street to 22 Walter Street.	20	1	5	6	02131
Seymour Street, W.R., Public way, from 25 Brown Avenue to near 1017 Canterbury Street.	19	10	5	8	02131	Shelby Street, E.B., Public way, from 313 Lexington Street to 472 Saratoga Street. 1 - 19, 2 - 20 21 - 41, 22 - 38	1 1	9 10	1 1	9 9	02128 02128
Shabazz Way, Rox., Public way, from opposite 15 Bethune Way to 1130 Harrison Avenue.	8	4	7	10	02119	Sheldon Street, W.R., Public way, from 100 Cummins Highway to opposite 53 Prospect Avenue.	19	10	5	2	02131
Shafter Street, Dor., Public way, from opposite 25 Vassar Street to 5 Waterlow Street.	14	2	4	3	02121	Shenandoah Street, Dor., Public way, from opposite 76 Carruth Street to Wessex Street.	16	11	3	2	02131
Shandon Road, W.R., Public way, from 15 Franklin Hill Avenue to 45 Franklin Hill				-		<b>*Shepard Court,</b> H.P., Private way, from 211 Reservation Road to northeasterly.	18	12	5	8	02136
Avenue. Shanley Street, Bri., from 446 Washington	14	9	4	7	02124	Shepard Place, Bri., Private way, from 41 Shepard Street to northwesterly.	22	3	8	4	02135
Street to southwesterly at Rogers Park. Public way, from 446 Washington Street to approximately 283 feet southwesterly.						Shepard Street, Bri., Public way, from 89 Union Street to 256 Washington Street.	22	3	8	4	02135
*Private way, from the end of the public way to southwesterly at Rogers Park.	22	10	9	4	02135	<b>Shepard Way</b> , Bri., Private way, from 36 Shepard Street to southeasterly.	22	3	8	4	02135
Shannon Street, Bri., Public way, from 63 Union Street to 230 Washington Street.	22	3	9	4	02135	Shepherd Avenue, Rox., Public way, from 824 Huntington Avenue to approximately 160 feet southerly.	10	4	8	10	02115
Sharon Court, E.B., Private way, from 186 Havre Street to northwesterly.	1	6	1	9	02128	Shepton Street, Dor., Public way, from 1782 Dorchester Avenue to 51 Florida Street.	16	6	3	7	02113
<b>Sharp Street,</b> Dor., Public way, from 13 Allston Street to approximately 324 feet northeasterly at the M.B.T.A. Railroad.	17	6	4	7	02124	Shepton Terrace, S.B., Private way, from 679 East Eighth Street to southerly.	7	1	2	5	02121
*Shattuck Street, Rox., Private way, from Binney Street between Children's Way and Francis Street to southeasterly.	4	10	8	10	02115	Sherbrook Street, W.R., Public way, from 560 La Grange Street to 189 Temple Street. 7 - 23, 8 - 24	20	12	6	6	02132
Shaughnessy Square, Rox. Note; see Herbert P. Shaughnessy Square.						37 - 59, 58 <b>*Sheridan Place,</b> Rox., W.R., Private way,	20	13	6	6	02132
Shaw Street, W.R., Public way, from 180 La Grange Street at 4 Brier Road to 14 Sparrow Street.	20	10	6	6	02132	from 97 Forbes Street to 100 Sheridan Street. Sheridan Square, B.P., Rox., at the junction	19	1	6	2	02130
Sheet. Shawmut Avenue, B.P., Rox., Public way,	20	10	6	6	02132	of Albany Street and Northampton Street. Sheridan Street, Rox., W.R., Public way, from	8	2/3	2/7	10	02119
from 51 Roxbury Street at Malcolm X Boulevard to 330 Tremont Street. 1 - 209	5	1	2	1	02118	376 Centre Street to 115 Chestnut Avenue. *Sherman Court, S.B., Private way, from 273	19	1	6	2	02130
2 - 208 211 - 333, 212 - 346	5 3 3 9	8 7	2 2 2 2	1 1 1	02118 02118	Athens Street to 338 West Broadway. *Sherman Road, W.R., Private way, from	6	3	2	5	02127
335 - 453, 348 - 452 454 - 534, 457 - 533 535 - 675, 540 - 676 677 - 753, 686 - 750 757 - 839, 762 - 840	9 9 9 9	1 2 3 4 5	2 7 7 7 7	1 10 10 10	02118 02118 02118 02119 02119	Independence Drive at the Boston and Brookline Boundary Line to the Boston and Brookline Boundary Line. 107 - 135, and all of the even numbers.	20	20	6	6	02167
Shawmut Street, B.P., Public way, from 69 Church Street to Coconut Grove Lane.	5	1	2	1	02119	*Sherman Square, Chsn., Private way, from near 3 Mystic Avenue between Dorrance	2	-			00100
Shawsheen Road, E.B., from 124 Bayswater Street to the M.B.T.A. Railroad. Public way, from 124 Bayswater Street to 1129 Saratoga Street and after an interval, from						<ul><li>Street and Sherman Street.</li><li>*Sherman Street, Chsn., Private way, from near 3 Mystic Avenue at Sherman Square to the Boston and Somerville Boundary Line.</li></ul>	2 2	7 7	1	1 1	02129 02129
127 Barnes Avenue to approximately 147 feet northeasterly at the M.B.T.A. Railroad. *Private way, from 1132 Saratoga Street to 127 Barnes Avenue.	1	12	1	9	02128	<b>Sherman Street,</b> Rox., Public way, from 17 Dale Street to 10 Rockland Street at Kensington Park	12	3	7	10	02119
Sheafe Street, B.P., Public way, from 160 Salem Street to between 19 and 31 Snow Hill					-	*Sherman Street, W.R., Private way, from 61 Hawthorne Street to 182 Poplar Street.	19	10	5	6	02131
Street. Odd Even	3 3	2 3	1 1	1 1	02113 02113						

Street	Wd	Prec	Dist	PWI	) Zip	Street	Wd	Prec	Dist	PW	D Zip
Sherrin Street, H.P., from 95 Dale Street to opposite 18 Magee Street. Public way, from opposite 18 Magee Street to 779 Beechmont Street and after an interval, from a point approximately 68 feet southwest of 127 Windham Road to a point approximately 111 feet northeast of 120						<ul> <li>Sierra Road, H.P., from 284 Neponset Valley Parkway to 20 Riley Road.</li> <li>Public way, from 284 Neponset Valley Parkway to approximately 200 feet northeasterly.</li> <li>*Private way, from the end of the public way to 20 Riley Road.</li> </ul>	18	20	5	8	02136
Windham Road. *Private way, from opposite 779 Beechmont Street to a point approximately 68 feet southwest of 127 Windham Road and after an interval, from a point approximately 111 feet northeast of 120 Windham Road to 95 Dale	10	22	Ę	0	02126	Sigourney Street, W.R., Public way, from opposite 79 Glen Road to 495 Walnut Ave at Peter Parley Road. 1 - 25, 2 - 66 From 27 Sigourney Street to Walnut Avenue, on the southeasterly side of	11	7	6	2	02130
Street. *Sherwood Court, Rox., Private way, from 8	18	22	5	8	02136	Sigourney Street only.	12	7	7	2	02130
Sherwood Court, Kox., Filvate way, from 8 Shetland Street to 121 Shirley Street. Sherwood Street, W.R., Public way, from 140	8	6	7	3	02119	<b>Silber Way,</b> B.P., Public way, from Back Street between Deerfield Street and Granby Street to 595 Commonwealth Avenue.	5	10	8	1	02215
Cummins Highway to between 205 and 213 Florence Street.	19	10	5	2	02131	Silloway Street, Dor., Public way, from 7 Mather Street to between 115 and 125	16	2	2	7	02124
Shetland Street, Rox., Public way, from 176 Norfolk Avenue to 145 Shirley Street.	8	6	7	3	02119	Melville Avenue. *Silva Place, Rox., Private way, from 30	16	3	3	7	02124
<b>Shipway Place,</b> Chsn., Private way, from 104 First Avenue between Ninth Street and Thirteenth Street to Boston Harbor.	2	2	1	1	02129	<ul> <li>Hard Place, Roll, Phylod Wdy, Holl 50</li> <li>Hazelwood Street to southwesterly.</li> <li>*Silver Place, B.P., Private way, from 151</li> </ul>	12	6	7	10	02119
Shirley Square, Rox.	2	2	1	1	02129	Charles Street to easterly. Silver Street, S.B., Public way, from 150	5	5	8	1	02114
Note; see Governor Shirley Square. Shirley Street, Rox., Public way, from 490 Dudley Street to near 1033 Massachusetts Avenue. 1 - 51, 2 - 50 55 - 171 - 72 - 172	8	5	7 7	3	02119	Dorchester Avenue to the northwesterly side of the South Boston Haul Road, then from the southeasterly side of the South Boston Haul Road to 88 B Street and after an interval, from 233 D Street to 29 G Street.	ſ		2	~	02127
55 - 171, 72 - 172 *Short Road, W.R., Private way, from 179	0	0	/	3	02119	1 - 79, 2 - 72 183 - 275, 186 - 276 277 - 282 - 278 - 276	6 6	1 3 4	2 2 2	5 5 5	02127 02127 02127
Grove Street to opposite and near 19 Overlook Road.	20	15	6	6	02132	277 - 383, 278 - 376 Silver Lane Way, S.B., from D Street to Northern Avenue.	0	4	Z	3	02127
Short Street, Chsn., Public way, from 417 Bunker Hill Street to 526 Medford Street.	2	7	1	1	02129	<b>Note;</b> this way, is under the care, control and custody of the M.P.A.	6	1	2	5	02210
Short Street, E.B., Private way, from opposite 109 Coleridge Street to northwesterly at the M.B.T.A. Railroad.	1	11	1	9	02128	<b>Silvia Court,</b> H.P., Public way, from 42 Raldne Road to approximately 490 feet southwesterly and southeasterly.	18	19	5	8	02136
*Short Street, Rox., Private way, from 331 Brookline Avenue to opposite and near 103 Pilgrim Road.	4	10	8	10	02215	*Simbroco Street, W.R., Private way, from 83 Gardner Street to approximately 413 feet northeasterly.	20	5	6	6	02132
<b>Short Street Place,</b> Chsn., Private way, from opposite 9 Short Street to northwesterly.	2	7	1	1	02129	*Sinclair Road, Bri., Private way, from 45 North Beacon Street to northeasterly.	22	5	9	4	02134
*Shrewsbury Road, W.R., Private way, from near 1305 Centre Street to 2 Veterans of Foreign Wars Parkway.	20	6	6	6	02131	Sixteenth Street, Chsn., Public way, from Chelsea Street to First Avenue.	2	2	1	1	02129
<b>Shurland Street,</b> W.R., Public way, from 24 Gartland Street to 23 Kenton Road.		7	6	2	02130	Sixth Street, Chsn., Public way, from 34 First Avenue to Third Avenue.	2	2	1	1	02129
Sidlaw Road, Bri., Public way, from opposite 125 Chiswick Road to 1847 Commonwealth Avenue.	21	15	9	4	02135	<b>Skyline Road,</b> H.P., Public way, from 69 Prospect Street to approximately 472 feet northwesterly.	18	16	5	8	02136
Sidley Road, W.R., Public way, from 84 Church Street to approximately 219 feet southwest of Ardmore Rd.	2.0	10	ſ	í.	02122	Slayton Way, Rox., Public way, from Ritchie Street at Columbus Avenue to approximately 455 feet southerly, easterly and southerly.	11	2	7	10	02119
11 17 - 25	20 20	19 7	6 6	6 6	02132 02132						

Street	Wd	Prec	Dist	PW	D Zip	Street	Wd	Prec	Dist	PW	D Zip
Sleeper Street, S.B., Public way, from 308 Congress Street to opposite 12 Northern Avenue. Note; there is still a portion of the original Sleeper Street (before it was relocated in						<b>Soldiers Field Road Extension,</b> Bri., from Leo M. Birmingham Parkway and Western Avenue to North Beacon Street. <b>Note;</b> this is a park road, under the care, control and custody of the D.C.R.	22	12	9	4	02135
"2012"), that runs parallel with the current location of Sleeper Street, (from Northern Avenue to below Seaport Boulevard), that is						Soley Street, Chsn., Public way, from 47 Monument Square to 55 Warren Street.	2	3	1	1	02129
still a public way. <b>Note;</b> see Old Sleeper Street.	6	1	2	5	02210	Somerset Street, B.P., Public way, from 1 Beacon Street to 98 Cambridge Street.	3	6	1	1	02108
<b>Slocum Road,</b> W.R., Public way, from 173 Moss Hill Road to approximately 750 feet northeast and northwest of Surreyhill Lane.	19	2	6	2	02130	Songin Way, S.B. Note; see Father Anthony Songin Way.					
*Smith Court, B.P., Private way, from 46 Joy Street to westerly.	3	6	1	-	02114	<b>Sonoma Street,</b> Rox., Public way, from 108 Elm Hill Avenue to 83 Maple Street.	12	7	7	10	02121
Smith Street, Rox., Public way, from 662 Huntington Avenue to 34 Worthington Street and after an interval, from 22A St. Alphonsus						<b>Sorrento Street,</b> Bri., Public way, from 177 Cambridge Street to approximately 240 feet northwesterly.	22	1	9	4	02134
Street to 673A Parker Street. 1 - 35, 2 - 148 43 - 149	10 10	2 1	8 8	10 10	02120 02120	South Street, B.P., Public way, from 178 Kneeland Street to Essex Street between Atlantic Avenue and Lincoln Street.	3	8	2	1	02111
Smith Way, Dor. Note; see Bishop Joe L. Smith Way.						South Street, Bri., Public way, from 225 Chestnut Hill Avenue to 1987 Commonwealth Avenue.					
Smith Field Road, H.P., from Enneking Parkway to Turtle Pond Parkway. Note; this is a park road, under the care,						Odd Even	22 21	9 16	9 9	4 4	02135 02135
control and custody of the D.C.R. <b>Snelling Place,</b> B.P., Private way, from 7 Hull	18	12/19	5	8	02136	South Street, W.R., Public way, from opposite 789 Centre Street to 1638 Centre Street. 1 - 61, 2 - 30	19	9	6	2	02130
Street to northeasterly. Snow Place, B.P., Private way, from 85 Arch	3	2	1	1	02113	32 - 58 60 - 90, 67 - 97	19 11	6 9	6 9	2 2	02130 02130
Street to 82 Hawley Street. Snow Street, Bri., Public way, from 39 Union	3	6	1	1	02110	92 - 260, 101 - 249 251 - 399, 264 - 400 401- 503, 402 - 500	11 19 19	10 7 7	9 6 6	2 2 2	02130 02130 02131
Street to 212 Washington Street. *Snowden Way, W.R., Private way, from	22	3	9	4	02135	502 - 534, 505 - 541 555 - 679, 562 - 680	19 19 20	2 11	6 5	2 2 2	02131 02131
Senator Bolling Circle to Senator Bolling Circle.	14	9	4	7	02124	702 - 760, 703 - 785 805 - 873, 810 - 990 881 - 931	20 20 20	2 4 1	5 5 5	2 6 6	02131 02131 02131
<b>Snow Hill Street,</b> B.P., Public way, from opposite 109 Charter Street to 101 Prince Street.						992 - 1102, 941 - 1101 South Street Footway, W.R., Public way, from 1 Conway Street to southeasterly, under the	20	7	6	6	02131
1 - 23, 2 - 38 27 - 59, 42 - 60	3 3	3 2	1 1	1 1	02113 02113	tracks of the M.B.T.A. Railroad to the southeasterly line of the M.B.T.A. Railroad.	20	4	5	6	02131
<b>Sojourner Truth Court,</b> Rox., Public way, from opposite 16 Kerr Place to Melnea Cass Boulevard between Shawmut Avenue and Tremont Street.	9	4	7	10	02120	Southampton Street, Rox., S.B., Public way, from near 573 Dorchester Avenue at Andrew Square to near 875 Massachusetts Avenue. Note; the portion of Southampton Street,					
<b>Solaris Road,</b> H.P., Public way, from 1903 River Street to the Boston and Dedham Boundary Line.	18	1	4	8	02136	from the M.B.T.A. Railroad near Ellery Street to the M.B.T.A. Railroad near Newmarket Square, is under the care, control and custody					
<b>Soldiers Field Place,</b> Bri., Public way, from 1550 Soldiers Field Road to approximately 720 feet southeasterly.	22	1	9	4	02134	of the M.D.O.T. 1 - 55 2 - 270 63 - 271	8 8 8	3 2 6	7 2 7	1 1 1	02118 02118 02118
<b>Soldiers Field Road,</b> Bri., from the Boston University Bridge thru the Charles River Reservation to Western Avenue. <b>Note:</b> this is a park road, under the care, control and custody of the D.C.R.						289 - 399 290 - 398 400 - 436 401 - 425 438 - 508, 457 - 509	7 7 7 7 7	8 5 8 6	2 2 2 2 2	1 1 1 1	02118 02118 02127 02127 02127
From north of Babcock Street to the Boston University Bridge. From north of Babcock Street to Everett	21	2	9	4	02134	South Bay Avenue, Rox., Public way, from 99 Atkinson Street to near 17 Moore Street.	8	2	2	1	02118
Street. From Everett Street to Western Avenue.	22 22	1 5	9 9	4 4	02163 02134	South Boston Haul Road, S.B., from Frontage Road to Northern Avenue. Note; this haul road, is under the care, control and custody of the M.D.O.T.					

Street	Wd	Prec	Dist	PWI	) Zip	Street	Wd	Prec	Dist	PWI	) Zip
Southbourne Road, W.R., Public way, from 43 Eastland Road to opposite 335 Hyde Park						South Quincy Place, Chsn., Private way, from 38 St. Martin Street to northwesterly.	2	7	1	1	02129
Avenue. 7 - 85, 6 - 84 95, 98	19 19	12 7	6 6	2 2	02130 02130	South Russell Street, B.P., Public way, from 206 Cambridge Street to 35 Myrtle Street. Odd	3	5	8	1	02114
South Bremen Street, E.B., Public way, from Marginal Street to between 209 and 239 Sumner Street.	1	3	1	9	02128	Even South Sydney Street, Dor., Public way, from	3	6	1	1	02114
<b>*South Campus Drive,</b> Bri., Private way, from North Harvard Street to Western Avenue	22	1	0	4	02124	opposite 65 Bay Street to 109 Savin Hill Avenue. Southview Street, Dor., Public way, from 191	13	10	3	3	02125
<ul> <li>*South Cedar Place, B.P., Private way, from 18 Winchester Street to southeasterly.</li> </ul>	22 5	1	9 2	4	02134 02116	Savin Hill Avenue to approximately 380 feet southwesterly and southeasterly.	13	10	3	3	02125
South Charlame Court, Rox., Public way, from Charlame Street to approximately 160	5	1	2	1	02110	South Walter Street, W.R., Public way, from 892 South Street to 55 South Fairview Street.	20	4	5	6	02131
feet southwesterly. South Charlame Terrace, Rox., Public way,	12	5	7	10	02119	<b>South Waverly Street,</b> Bri., Public way, from opposite 31 Duval Street and opposite 56 Waverly Street to 94 Lincoln Street.	22	5	9	4	02135
from Charlame Street to approximately 166 feet southwesterly. South Conway Street, W.R., Public way, from	12	5	7	10	02119	<b>South Whitney Street,</b> Rox., Public way, from 1568 Tremont Street to approximately 162 feet southwesterly.	10	3	8	10	02120
opposite 814 Robert Street and opposite 15 South Fairview Street to 814 South Street.	20	4	5	6	02131	Southwick Street, Dor., Public way, from 571 Freeport Street to 218 Neponset Avenue.	16	3 7	3	7	02120
<b>South Crescent Circuit,</b> Bri., Public way, from 66 Breck Avenue to approximately 270 feet southeast of Regal Street.	22	4	9	4	02135	<b>Southwood Street,</b> Rox., Public way, from 203 Blue Hill Avenue to 48 Edgewood Street.	12	4	7	10	02119
Southeast Expressway, Dor., Rox. Note; see General Casimir Pulaski Skyway and Sargent William G. Walsh Memorial Expressway.						<b>Spalding Street,</b> W.R., Public way, from 196 South Street to approximately 326 feet southeasterly.	11	10	6	6	02130
Souther Road, Dor., from 683 Adams Street to southwesterly. Public way, from 683 Adams Street to						Sparhawk Street, Bri., Public way, from between 715 and 731 Cambridge Street to 330 Market Street. 1 - 3 2 - 50, 5 - 51	22 22	6	9 9	4	02135 02135
approximately 230 feet southwesterly. Private way, from the end of the public way to southwesterly.	16	8	3	7	02122	Sparrow Street, W.R., from 222 St. Theresa Avenue to southeasterly.	22	5	7	4	02155
<b>Southern Avenue,</b> Dor., Public way, from near and opposite 161 New England Avenue to 583 Washington Street.						Public way, from 222 St. Theresa Avenue to 69 Partridge Street. *Private way, from 70 Partridge Street to	20	10		ć	00100
1 - 39 2 - 138, 55 - 137	17 17	3 5	4 4	7 7	02124 02124	southeasterly. Spaulding Street, Dor., Public way, from	20	10	6	6	02132
<b>South Fairview Street,</b> W.R., Public way, from 814 South Street to near 30 South Walter Street at Fallon Field.	20	4	5	6	02131	opposite 37 Daly Street to 93 Train Street. <b>Speare Place,</b> Rox., Private way, from 10 Forsyth Street to 121 St. Stephen Street at	11	7	3	7	02122
South Hobart Street, Bri., Public way, from 188 Faneuil Street to 53 Oakland Street.						Opera Place. Spectacle Island, Boston Harbor.	4 1	8	7	10	02115
1 - 29, 35 - 79, 50 - 80 2 - 16 20 - 46	22 22 22	10 11 12	9 9 9	4 4 4	02135 02135 02135	*Speedway Avenue, Bri., Private way, from McDonald Avenue to 273 Western Avenue	22	1	9	4	02134
South Huntington Avenue, Rox., W.R., Public way, from 451 Centre Street to 914						Speedwell Street, Dor., Public way, from 205 Hamilton Street to 30 Topliff Street.	15	7	3	3	02122
Huntington Avenue. 1 - 321, 2 - 246 252 - 390, 335 - 389 393 - 433, 394 - 432	10 10 19	8 9 3	8 6 6	10 2 2	02130 02130 02130	Spencer Street, Dor., Public way, from opposite 85 Harvard Street to 270 Talbot Avenue at 55 Aspinwall Road. 1 - 59, 2 - 58	17	1	4	3	02124
Southmere Road, Dor., Public way, from 15 Ledgebrook Road to opposite 295 River Street.	18	1	4	7	02126	77 - 109, 78 - 110 127 - 151, 128 - 156	17 17	3 5	4 4	7 7 7	02124 02124
South Munroe Terrace, Dor., Public way, from 151 Neponset Avenue to 104 Train						<b>Spice Street,</b> Chsn., Public way, from 44 Cambridge Street to approximately 419 feet southeasterly at the M.B.T.A. Railroad.	2	7	1	1	02129
Street. South Point Drive, Dor., Private way, from	16	7	3	7	02122	<b>Spinney Street,</b> W.R., Public way, from 78 Cowing Street to 26 Sparrow Street.	20	10	6	6	02132
opposite 401 Mt. Vernon Street to North Point Drive.	13	3	3	3	02125						


Street	Wd	Prec	Dist	PWI	) Zip	Street	Wd	Prec	Dist	PWI	D Zip
Spofford Road, Bri., Public way, from 1267 Commonwealth Avenue to opposite 39 Glenville Avenue. Odd Even	21 21	5 7	9 9	4 4	02134 02134	<b>St. Alphonsus Street,</b> Rox., Public way, from 122 Calumet Street to between 620 and 640 Huntington Avenue. 1 - 67, 2 - 62 73 - 123, 84 - 124	10 10	1 2	8 8	10 10	02120 02120
<b>*Sprague Place,</b> H.P., Private way, from 45 Sprague Street to northeasterly.	18	20	5	8	02136	129 - 181, 130 - 182 St. Andrew Road, E.B., Public way, from	10	3	8	10	02120
<b>Sprague Street</b> , H.P., Public way, from near 113 West Milton Street to the Boston and Dedham Boundary Line.	18	20	5	8	02136	opposite 20 Annavoy Street to 22 Bayswater Street. St. Botolph Street, B.P., Rox., Public way,	1	12	1	9	02128
<b>Spring Lane,</b> B.P., Public way, from near 111 Devonshire Street to 278 Washington Street.	3	6	1	1	02109	from near 7 Harcourt Street to approximately 232 feet southwest of 10 Gainsborough Street.					
<b>Spring Lane,</b> H.P., Private way, from Reservation Avenue to southwesterly.	18	8	5	8	02136	1 - 99, 2 - 84 86 - 214, 101 - 213 229 - 295, 230 - 296	4 4 4	2 5 8	2 7 7	1 1 10	02116 02115 02115
<b>*Spring Road,</b> W.R., Private way, from Overlook Road at the rear of 5227 Washington Street to northwest of 251 Cottage Road.	20	15	6	6	02132	St. Brendan Road, Dor., Public way, from 577 Gallivan Boulevard to opposite 40 Hill Top Street.		12	3	7	02113
<b>Spring Street,</b> W.R., Public way, from 2105 Centre Street at Temple Street to the Boston and Dedham Boundary Line. 1 - 355, 2 - 94 102 - 354	20 20	5 16	6	6	02132 02132	<ul> <li>St. Casimir Street, S.B., from 10B Flaherty Way to 201West Broadway.</li> <li>Public way, from 201 West Broadway to 44 Crowley-Rogers Way.</li> <li>*Private way, from 73 Crowley-Rogers Way to</li> </ul>					
*Springdale Street, Dor., Private way, from opposite 28 Denny Street to the southeasterly side of the State Highway.	13	10	3	3	02132	<ul><li>10B Flaherty Way.</li><li>St. Cecilia Street, Rox., Public way, from 10 Belvidere Street to Boylston Street between</li></ul>	6	1	2	5	02127
Springer Street, S.B., Public way, from 514 East Eighth Street to 489 East Seventh Street.	7	2	2	5	02123	Cambria Street and Dalton Street. St. Charles Street, B.P., Public way, from 63	4	6	8	1	02115
<b>Spring Garden Street,</b> Dor., Public way, from 63 Crescent Avenue to 66 Harbor View Street.	13	7	3	3	02125	Chandler Street to approximately 220 feet northwesterly at the M.B.T.A. Railroad.	5	1	2	1	02116
Spring Hill Road, H.P., Public way, from 101 Highland Street to 92 Milton Avenue.	18	16	5	8	02136	<b>St. Clare Road,</b> Dor., Public way, from between 27 and 39 Boutwell Street to approximately 197 feet northwesterly.	16	7	3	7	02122
Spring Park Avenue, W.R., Public way, from 512 Centre Street to 183 Chestnut Avenue. 1 - 81, 42 - 80 2 - 38	19 19	4 3	6 6	2 2	02130 02130	St. Cyprian's Place, Rox., Public way, from 780 Columbus Avenue to 1065 Tremont Street.	9	4	7	10	02120
<b>Springvale Avenue,</b> W.R., Public way, from 91 Spring Street to approximately 200 feet northwesterly.	20	5	6	6	02132	<b>St. Edward Road,</b> E.B., Public way, from 74 Bayswater Street to approximately 101 feet northeast of 90 Barnes Avenue at the M.B.T.A. Railroad.	1	12	1	9	02128
<b>Spring Valley Road,</b> W.R., Public way, from opposite 188 Spring Street to approximately 375 feet northwesterly.	20	5	6	6	02132	<b>St. George Street,</b> B.P., Public way, from opposite 20 East Brookline Street to 34 East Newton Street.	8	2	2	1	02118
<b>Spruce Court,</b> B.P., Private way, from 3 Spruce Street to northeasterly.	5	3	8	1	02108	St. Germain Street, Rox., Public way, from Dalton Street between Belvidere Street and					
<b>*Spruce Place,</b> B.P., Private way, from 3 Spruce Street to northeasterly.	5	3	8	1	02108	Clearway Street to 168 Massachusetts Avenue.	4	6	8	1	02115
<b>Spruce Street,</b> B.P., Public way, from 49 Beacon Street to opposite 31 Chestnut Street.	5	3	8	1	02108	<b>St. Gregory Street,</b> Dor., Public way, from 2195 Dorchester Avenue to opposite 77 Pleasant Hill Avenue.					
<b>Spurr Street,</b> Bri., Public way, from opposite 210 North Harvard Street to between 216 and 224 Western Avenue.						1 - 59, 2 - 104 61 - 103 <b>St. James Avenue,</b> B.P., Public way, from	17 17	13 4	3 3	7 7	02124 02124
Odd Even	22 22	2 1	9 9	4 4	02134 02134	opposite 50 Arlington Street to 205 Dartmouth Street at Copley Square. 1 - 59, 2 - 60	5	1	2	1	02116
<b>St. Albans Road,</b> Rox., Public way, from 22 Francis Street to 779 Huntington Avenue. 1 - 9, 2 - 36	10	3	8	10	02115	85 - 107, 116 - 152 <b>St. James Place,</b> Rox., Private way, from 62	4	2	2	1	02110
11 - 55	10	4	8	10	02115	St. James Street, Rox., Public way, from	12	1	7	1	02119
						opposite 138 Warren Street, to between 2500 and 2570 Washington Street.	12	1	7	1	02119

Street	Wd	Prec	Dist	PWI	D Zip	Street	Wd	Prec	Dist	PWI	) Zip
<b>St. John Street,</b> W.R., Public way, from 612 Centre Street to opposite 96 Rockview Street. Odd	19	6	6	2	02130	<b>St. Thomas More Road,</b> Bri., from Chestnut Hill Driveway to 2150 Commonwealth Avenue.					
Even	19	5	6	2	02130	<b>Note;</b> this is a park road, under the care, control and custody of the D.C.R.	21	16	9	4	02167
<b>St. Joseph Street,</b> W.R., Public way, from 206 Arborway to opposite 84 South Street.	11	9	6	2	02130	<b>St. William Street,</b> Dor., Public way, from opposite 10 Auckland Street to 1050					
<b>*St. Jude Terrace,</b> Dor., Private way, from 167 King Street to southeasterly.	16	5	3	7	02122	Dorchester Avenue.	13	9	3	3	02125
<b>St. Lukes Road,</b> Bri., Public way, from 32 Brighton Avenue to 1139 Commonwealth Avenue.	21	3	9	4	02134	Stacey Street, Chsn., Public way, from 258 Main Street to approximately 128 feet southwesterly. Odd	2	6	1	1	02129
<b>St. Margaret Street,</b> Dor., Public way, from 226 Boston Street to 74 Roseclair Street.	7	9	2	3	02125	Even	2	1	1	1	02129
<b>*St. Mark Street</b> , W.R., Private way, from 230 South Street to southeasterly at the	,	-	-	5	02120	<b>Stadium Road,</b> Bri., Private way, from North Harvard Street to Soldiers Field Road.	22	1	9	4	02134
M.B.T.A. Railroad.	11	10	6	2	02130	Stafford Street, Rox., Public way, from 82 Blue Hill Avenue to opposite 50 Dennis Street.	8	7	7	3	02119
<b>St. Marks Road,</b> Dor., Public way, from 505 Adams Street to 1722 Dorchester Avenue.	16	4	3	7	02124	Stanbro Street, H.P., Public way, from 40	Ū	,	,	5	02117
<b>St. Martin Street,</b> Chsn., Public way, from opposite 370 Bunker Hill Street to 460 Medford Street.						Prescott Street to approximately 254 feet southeast of Meadowview Road at the Neponset River Reservation.	18	20	5	8	02136
<b>Note;</b> the portion of St. Martin Street, between 24 St. Martin Street and 36 St. Martin Street, is a public stairway.	2	7	1	1	02129	<b>Standard Street,</b> Dor., Public way, from opposite 164 River Street to 16 Woodbole Avenue.	18	1	4	7	02126
<b>St. Mary's Street,</b> B.P., Brookline, Public way, from 728 Commonwealth Avenue to the Boston and Brookline Boundary Line.	21	1	8	10	02215	<b>Standish Street,</b> Dor., Public way, from 124 Harvard Street to 623 West Park Street.	14	2	4	3	02124
<b>St. Paul's Avenue,</b> Brookline, W.R., Private way, from 35 Hopkins Road to near 464 Pond						*Stanhope Court, B.P., Private way, from Cahners Place to southwesterly.	4	2	2	1	02116
Street. <b>Note;</b> St. Paul's Avenue runs parallel with the Boston and Brookline Boundary Line. The						<b>Stanhope Street,</b> B.P., Public way, from 144 Berkeley Street to 127 Clarendon Street.	4	2	2	1	02116
even numbered addresses are on the City of Boston side.	19	2	6	10	02130	Staniford Street, B.P., Public way, from 115 Cambridge Street to 53 Causeway Street. 1 - 137, 72 - 134	3	5	8	1	02114
<b>St. Peter Street,</b> W.R., Public way, from 42 Boylston Street to 79 Paul Gore Street.	19	1	6	2	02130	7 - 52	3	6	1	1	02114
<b>St. Richard Street,</b> Rox., Public way, from near and opposite 39 Walnut Avenue to approximately 350 feet southeasterly.	12	1	7	10	02119	Stanley Street, Dor., from near 17 Bellevue Street to southwesterly. Public way, from near 17 Bellevue Street to approximately 120 feet southwest of Kane					
<b>St. Rose Street,</b> W.R., Public way, from 278 Arborway to 95 Jamaica Street and 159 South						Street. *Private way, from the end of the public way to southwesterly.	15	1	3	3	02125
Street. 1 - 41, 2 - 106 45 - 131	11 11	10 9	6 6	2 2	02130 02130	Stanton Street, Dor., Public way, from opposite 32 Evans Street to 234 Norfolk	17	7		7	02124
<b>St. Stephen Street,</b> Rox., Public way, from 301 Massachusetts Avenue at 2 Westland						Street. <b>Stanwood Street,</b> Dor., Rox., Public way, from 424 Blue Hill Avenue to 200 Columbia Road.	17 14	7	4	7 3	02124 02121
Avenue to Speare Place at Opera Place. 1 - 29 35 - 121, 2 - 122	4 4	7 8	8 7	10 10	02115 02115	*Stanwood Terrace, Dor., Rox., Private way,		1			
<b>St. Theresa Avenue,</b> W.R., from 2092 Centre Street to 120 Maplewood Street at 1 Sparrow						from 20 Stanwood Street to northeasterly. <b>Star Street,</b> W.R., Private way, from Grew Avenue opposite Cliffmont Street to	14	1	4	3	02121
Street. Public way, from 2092 Centre Street to approximately 50 feet southeast of 78 Howitt						southwesterly.	18	9	5	8	02131
Road and after an interval, from 31 Crocker's Lane to 120 Maplewood Street at 1 Sparrow Street. *Private way, from a point approximately 50						*Starbird Avenue, W.R., Private way, from a point approximately 275 feet northeast of 28 Byrd Avenue at the Stony Brook to a point approximately 213 feet southwest of 59		_			
feet southeast of 78 Howitt Road to 31 Crocker's Lane.	_					Charme Avenue. Starboard Lane, S.B., from Congress Street to	18	7	5	2	02131
1 - 195, 150 - 186 2 - 146 190 - 222, 205 - 225		5 14 10	6 6 6	6 6 6	02132 02132 02132	Silver Lane Way. <b>Note;</b> this lane, is under the care, control and custody of the M.P.A.	6	1	2	5	02210
						Ι					

Street	Wd	Prec	Dist	PWI	D Zip	Street	Wd	Prec	Dist	PWI	D Zip
<b>Stark Street,</b> Chsn., Public way, from 116 Cambridge Street to opposite 52 Roland Street.	2	7	1	1	02129	Stockwell Street, Rox., Public way, from opposite 15 Frawley Street to 35 Wait Street. From Frawley Street to Mission Street,	10	4	0	10	02120
<b>Starr Lane,</b> W.R., Public way, from 652 Centre Street to 38 Seaverns Avenue.	19	6	6	2	02130	Odd. From Mission Street to Wait Street, Odd. Even	10 10 10	4 3 4	8 8 8	10 10 10	02120 02120 02120
*Starr King Court, Chsn., Private way, from 74 Medford Street to Moulton Street.	2	2	1	1	02129	<b>Stone Terrace,</b> Dor., Public way, from 235 Gallivan Boulevard to approximately 200 feet southeasterly.	17	4	3	7	02124
State Street, B.P., Public way, from Old Atlantic Avenue at Long Wharf to 208 Washington Street. Note; State Street goes around the Old Massachusetts State House to Washington Street.	3	6	1	1	02109	*Stonecrest Road, Dor., Private way, from Harvard Street between Cummins Highway and Walk Hill Street to opposite 41 Livermore Street.	18	21	5	7	02124
Station Street, Rox., Public way, from Mindoro Street between Halleck Street and						<b>Stonehill Road,</b> H.P., Public way, from 5 Alwin Street to 19 Alwin Street.	18	19	5	8	02136
the M.B.T.A. Railroad to opposite 663B Parker Street.	9	4	7	10	02120	<b>Stonehill Terrace,</b> H.P., Public way, from 50 Stonehill Road to approximately 139 feet southeasterly.	18	19	5	8	02136
Stearns Road, W.R., from 5031 Washington Street to approximately 955 feet northwesterly.						Stoneholm Street, Rox., Public way, from 15 Edgerly Road to 103 Norway Street.	4	6	8	10	02115
Public way, from 5031 Washington Street to approximately 590 feet northwesterly. *Private way, from the end of the public way	20	2	C	(	02122	Stonehurst Street, Dor., Public way, from 175 Hamilton Street to 24 Topliff Street. Odd	15	7	3	3	02122
to approximately 365 feet northwesterly. <b>Stedman Street,</b> W.R., from 91 Williams	20	3	6	6	02132	Even	15	2	4	3	02122
Street to approximately 230 feet southwest of 35 Brookley Road. Public way, from 91 Williams Street to						<b>Stonley Road,</b> W.R., Public way, from 35 Brookley Road to approximately 435 feet southwesterly.	11	8	6	2	02130
between 34 and 46 Rossmore Road. *Private way, from 37 Rossmore Road to approximately 230 feet southwest of 35 Brookley Road.	11	8	6	2	02130	Stony Brook Reservation, H.P., W.R., bounded by Brainard Street, Dedham Street, East Boundary Road, Mt. Ash Road, River Street, Town Street, Turtle Pond Parkway, Workington Street and West Boundary Board					
Steel Road, Bri. Note; see Harvey Steel Road.						Washington Street and West Boundary Road. <b>Note;</b> the Stony Brook Reservation, is under the care, control and custody of the D.C.R.	18/20				
<b>*Stella Road,</b> W.R., Private way, from 875 Canterbury Street to 562 Hyde Park Avenue.	18	7	5	2	02131	<b>*Storey Place,</b> W.R., Private way, from 15 Greenough Avenue to southwesterly.	19	9	6	2	02130
<b>Stellman Road,</b> W.R., Public way, from 84 Fawndale Road to 4100 Washington Street.	19	13	5	2	02131	Storrow Memorial Drive, B.P. Note; see James J. Storrow Memorial Drive.					
Sterling Square, S.B. Note; see Henry Sterling Square.						<b>Story Street,</b> S.B., Public way, from 76 G Street to 125 H Street.	7	3	2	5	02127
*Stillings Street, S.B., Private way, from 368 Congress Street to approximately 100 feet northeast of Calvin Place.	6	1	2	5	02210	<b>Stoughton Street,</b> Dor., Public way, from 589 Columbia Road to between 57 and 65 Pleasant Street at Whitby Terrace.					
*Stillman Place, B.P., Private way, from 54 Cooper Street to Cross Street between Cooper Street and Stillman Street.	3	4	1	1	02113	1 - 71 2 - 76 75 - 127, 78 - 156	13 7 13	5 10 6	7 7 3	3 3 3	02125 02125 02125
Stillman Street, B.P., Public way, from Cross Street between Endicott Street and Stillman						129 - 157 Stoughton Street Place, Dor., Public way,	13	9	3	3	02125
Place to 76 Salem Street. 1 - 59, 38 - 56 2 - 34	3 3	4 3	1 1	1 1	02113 02113	from 57 Stoughton Street to approximately 152 feet southwesterly.	13	5	7	3	02125
*Stimson Road, W.R., Private way, from opposite 227 Cottage Road to 71 Stimson						*Stoughton Terrace, Dor., Private way, from 92 Stoughton Street to northeasterly.	13	6	3	3	02125
Street. Stimson Street, W.R., Public way, from	20	15	6	6	02132	<b>Stow Road,</b> Dor., Public way, from 17 Tiverton Road to approximately 322 feet southwest of 17 Doone Avenue.	18	1	4	7	02126
Crosstown Avenue to between 285 and 287 Grove Street. Stock Street, Dor., Public way, from 86 Minot	20	15	6	6	02132	Stratford Street, W.R., Public way, from 25 Bellevue Hill Road to approximately 157 feet northwest of between 109 and 121 Clement					
Street to approximately 502 feet southeasterly.	16	9	3	7	02122	Avenue at the M.B.T.A. Railroad. 1 - 201, 2 - 128 132 - 296, 207 - 293	20 20	11 10	6 6	6 6	02132 02132
<b>Stockton Street,</b> Dor., Public way, from 96 Milton Avenue to 825 Washington Street.	17	10	4	7	02124		-	-			-

Street	Wd	Prec	Dist	PW	D Zip	Street	Wd	Prec	Dist	PWI	D Zip
<b>Strathcona Road,</b> Dor., Public way, from 18 Brinsley Street to 124 Washington Street.	14	4	4	3	02121	Summer Street, W.R., from 56 Spring Street to southeast of 4 Ashland Avenue. Public way, from 56 Spring Street to 15					
<b>Strathmore Road,</b> Bri., Public way, from 210 Chestnut Hill Avenue to the Boston and Brookline Boundary Line. 39 - 75, 42 - 72	21	14	9	4	02146	Autumn Street. *Private way, from opposite 15 Autumn Street to southeast of 4 Ashland Avenue.	20	5	6	6	02132
76 - 130, 79 - 129 131 - 199 140 - 200	21 21 21	15 15 16	9 9 9	4 4 4	02146 02135 02135	*Summer Street Court, Chsn., Private way, from 7 Summer Street to northeasterly.	2	5	1	1	02129
Stratton Street, Dor., Public way, from opposite 93 Ames Street to 970 Blue Hill		10	,	·	02120	*Summer Street Place, H.P., Private way, from 25 Austin Street to 38 Summer Street.	18	12	5	8	02136
Avenue at Westview Street. 1 - 53 2 - 180, 57 - 205	14 14	12 10	4 4	7 7	02124 02124	Summit Avenue, Bri., Public way, from 1504 Commonwealth Avenue to the Boston and Brookline Boundary Line.	21	10	0		00146
*Strong Place, B.P., Private way, from 288 Cambridge Street to southerly.	5	4	8	1	02114	268 - 330 269 - 309 311 - 341	21 21 21	10 8 9	9 9 9	4 4 4	02146 02146 02146
<b>Stuart Street,</b> B.P., Public way, from opposite 47 Huntington Avenue to 707 Washington Street.						*Summit Circle, H.P., Private way, from 64 Summit Street to approximately 195 feet southeasterly.	18	16	5	8	02136
1 - 77, 1 - 78 103 - 341, 106 - 340 347 - 505, 348 - 506	3 5 4	8 1 2	2 2 2	1 1 1	02116 02116 02116	Summit Street, H.P., Public way, from 78 Neponset Avenue to the Boston and Milton Boundary Line.	10	10	5	0	02130
<b>Sturbridge Street,</b> Dor., Public way, from 75 River Street to 64 Sanford Street.	17	14	3	7	02126	1 - 133, 2 - 132 140 - 160, 141 - 155	18 18	16 17	5 5	8 8	02136 02136
<b>Sturges Road,</b> W.R., from 87 Bellevue Street to opposite 352 La Grange Street. Public way, from opposite 352 La Grange						*Sumner Avenue, W.R., Private way, from 25 Cummins Highway to southwesterly.	19	10	5	6	02131
<ul> <li>*Private way, from the end of the public way to 87 Bellevue Street.</li> </ul>	20	14	6	6	02132	Sumner Park, Dor., Public way, from 83 Sumner Street to approximately 192 feet northwesterly.	7	10	7	3	02125
<b>Sturtevant Street,</b> Dor., from near and opposite 77 Park Street to 90 Parkman Street. Public way, from near and opposite 77 Park						<ul> <li>*Sumner Place, E.B., Private way, from 383 Sumner Street to southwesterly.</li> <li>*Sumner Square, Dor., Private way, from 88</li> </ul>	1	1	1	9	02128
Street to 110 Gibson Street. *Private way, from opposite 110 Gibson Street to 90 Parkman Street.	16	2	3	7	02122	Summer Square, Doi., Fivate way, form as Summer Street to approximately 170 feet southeasterly.	13	6	3	3	02125
Sudan Street, Dor., Public way, from 988 Dorchester Avenue to 136 Sydney Street.	13	8	3	3	02125	Sumner Street, Dor., Public way, from 187 East Cottage Street to 76 Stoughton Street. 1 - 95	7	10	7	3	02125
Sudbury Street, B.P., Public way, from 65 Cambridge Street to the John F. Fitzgerald	2	6	1	1	02114	4 - 36 40 - 96	7 13	9 6	7 3	3 3	02125 02125
Expressway Surface Road. Sullivan Square, Bri. Note: see Joseph F. Sullivan Square.	3	6	1	1	02114	Sumner Street, E.B., Public way, from 1 New Street to approximately 240 feet southwest of 40 Jeffries Street.					
Sullivan Street, Chsn., Public way, from 256 Bunker Hill Street to 297 Main Street.						1 - 333, 66 - 336 34 - 42 343 - 561, 344 - 564	1 1 1	3 4 1	1 1 1	9 9 9	02128 02128 02128
1 - 59, 2 - 76 61 - 83, 80 - 84	2 2	6 5	1 1	1 1	02129 02129	Sumner Terrace, Dor., Public way, from 19 Sumner Street to approximately 162 feet	7	10	7	2	02125
Sullivan Way, B.P. Note; see Paul Sullivan Way.						northwesterly. <b>Sumner Tunnel</b> , B.P., E.B., from Cross Street	/	10	/	3	02125
Summer Street, B.P., S.B., Public way, from between 688 and 706 East Second Street to 426 Washington Street. 1 - 249	3	8	2	1/5	02110	in Boston Proper to Porter Street in East Boston. <b>Note;</b> this tunnel, is under the care, control and custody of the M.D.O.T.					
2 - 250 252 - 678, 253 - 501 509 - 655	3 6 6	6 1 4 5	1 2 2 2	1/5 5 5	02110 02210 02127 02127	*Sunapee Lane, W.R., Private way, from opposite 53 Pleasantdale Road to approximately 160 feet southeasterly.	20	15	6	6	02132
727 - 855 736 - 852 Summer Street, Chsn., Public way, from 16	6 6	3 7	2	5 5	02127 02127	Sun Court Street, B.P., Public way, from 9 Moon Street opposite North Square to					
Elm Street to 37 School Street.	2	5	1	1	02129	opposite 225 North Street. Suncrest Road, H.P., Public way, from 663	3	1	1	1	02113
<b>Summer Street</b> , H.P., Public way, from 21 Gordon Avenue to near 182 West Street.	18	12	5	8	02136	River Street to approximately 540 feet northwesterly at Baldwin Street.	18	5	5	8	02126

Street	Wd	Prec	Dist	PW	D Zip	Street	Wd	Prec	Dist	PWI	D Zip
<ul> <li>Sunderland Street, Rox., Public way, from 429 Blue Hill Avenue to 624 Warren Street.</li> <li>Sunnybank Road, W.R., from 111 Maple Street to northeasterly.</li> <li>Public way, from 111 Maple Street to approximately 240 feet northeasterly.</li> </ul>	12	2	7	10	02121	Sutherland Road, Bri., Public way, from 1958 Beacon Street at Cleveland Circle to 1700 Commonwealth Avenue. 1 - 137 2 - 86 96 - 150	21 21 21	14 15 13 12	9 9 9 9	4 4 4 4	02146 02146 02146
*Private way, from the end of the public way to northeasterly.	20	18	6	6	02132	141 - 161 <b>Sutton Street,</b> Dor., Public way, from 791 Morton Street to 48 Woolson Street.	21 14	5	9	4	02146 02126
<b>Sunnyside Street,</b> H.P., Public way, from 200 Reservation Road to Town Street.	18	19	5	8	02136	Swallow Street, S.B., Public way, from 138 N	6	8	4	5	
Sunnyside Street, Rox., Public way, from 339 Centre Street to opposite 44 Creighton Street. Odd Even	10 10	6	6	10 10	02130 02130	Street to 137 O Street. <b>*Swan Avenue,</b> E.B., Private way, from 15 Leverett Avenue to 10 Palermo Street.	1	8 12	2	9	02127 02128
<b>*Sunset Avenue,</b> W.R., Private way, from 63 Wenham Street to southeasterly.	19	7	6	2	02130	<b>*Swan Court,</b> Dor., Private way, from 109 Richmond Street to southeasterly.	17	13	3	7	02124
<b>*Sunset Lane,</b> Dor., Private way, from 883 Adams Street to northwesterly.	16	11	3	7	02124	Swan Street, W.R., Public way, from 16 La Grange Street to 26 Pheasant Street.	20	10	6	6	02132
<b>Sunset Street,</b> Rox., Public way, from 188 Hillside Street to 70 Parker Hill Avenue.	10	4	8	10	02120	Swift Street, E.B., Public way, from 597 Saratoga Street to 2 Swift Terrace. Easterly side. Westerly side.	1	11 10	1	9 9	02128 02128
Sunset Hill Path, W.R., Public way, from 1585 Centre Street to 18 Sunset Hill Road.	20	6	6	6	02131	Swift Terrace, E.B., Public way, from Swift Street near Frankfort Street to approximately	1	10	1	,	02120
Sunset Hill Road, W.R., Public way, from 20 Montclair Avenue to 410 West Roxbury Parkway.	20	6	6	6	02131	250 feet southwesterly at the M.B.T.A. Railroad.	1	10	1	9	02128
Supple Road, Dor., Public way, from 512 Blue Hill Avenue to 94 Columbia Road.	14	3	4	3	02121	Sycamore Street, W.R., from 175 Florence Street to 68 Kittredge Street. Public way, from 175 Florence Street to 156 Poplar Street.					
<ul> <li>Surface Artery, B.P.</li> <li>Note; see John F. Fitzgerald Expressway.</li> <li>Surrey Street, Bri., from 413 Market Street to southwest of 1 Foster Street.</li> </ul>						*Private way, from 157 Poplar Street to 68 Kittredge Street. 1 - 17, 2 - 18 21 - 171, 22 - 88	18 19	10 10	5 5	6 6	02131 02131
Public way, from 413 Market Street to 4 Foster Street.						110 - 204, 175 - 203 Sydney Street, Dor., Public way, from	19	13	5	6	02131
*Private way, from 1 Foster Street to southwesterly. 1 - 49, 2 - 78	22	3	9	4	02135	opposite 68 Moseley Street to 110 Savin Hill Avenue. 1 - 107, 2 - 98	13	10	3	3	02125
55 - 97, 86 - 90 Surreyhill Lane, W.R., Public way, from 135	22	10	9	4	02135	100 - 160, 109 - 215 162 - 216	13 13 13	10 8 7	3 3	3 3 3	02125 02125 02125
Moss Hill Road to 25 Slocum Road. Susanna Court, H.P., Public way, from 19	19	2	6	2	02130	Sylvester Road, Dor., Public way, from 710 Gallivan Boulevard to 54 Minot Street.	16	9	3	7	02122
Dietz Road to approximately 200 feet northwesterly.	18	19	5	8	02136	Sylvia Street, W.R., Public way, from 55 Forest Hills Street to 3288 Washington Street.	11	6	6	6	02130
Sussex Street, Rox., Public way, from 80 Hammond Street to 20 Warwick Street.	9	3	7	10	02120	<b>Symmes Street,</b> W.R., Public way, from 20 Fairview Street to 57 Walter Street.	20	4	5	6	02131
						Symphony Road, Rox., Public way, from 108 Hemenway Street to 27 St. Stephen Street. Odd Even	4 4	7 8	8 7	10 10	02115 02115



Street	Wd	Prec	Dist	PW	D Zip	Street	Wd	Prec	Dist	PW	D Zip
Taber Street, Rox., Public way, from 1135Harrison Avenue to 22 Warren Street.	8	4	7	10	02119	*Tearsen Street, H.P., Private way, from 7 A Street to opposite 8 B Street.	18	18	5	8	02136
<b>Tacoma Street,</b> H.P., Public way, from 25 Bradlee Street to 149 Wood Avenue.	18	8	5	8	02136	<b>Tebroc Street,</b> Dor., Public way, from 157 Bowdoin Street to 16 Levant Street.	15	5	4	2	02122
<b>Taft Street,</b> Dor., Public way, from 983 Dorchester Avenue to 16 Pleasant Street.	13	8	3	3	02125	Odd Even	15 15	5 2	4 4	3 3	02122 02122
<b>Tafthill Park</b> , W.R., Public way, from 20 Tafthill Terrace to approximately 190 feet northwesterly.	20	2	5	6	02131	<b>Telegraph Street,</b> S.B., Public way, from 220 Dorchester Street to 53 Old Harbor Street. 1 - 45, 2 - 38 46 - 68, 47 - 77	7 7	5 4	2 2	5 5	02127 02127
Tafthill Terrace, W.R., Public way, from 725 South Street to approximately 540 feet	20	2	5	6	02131	<b>Telford Street,</b> Bri., Public way, from 1256 Soldiers Field Road to 355 Western Avenue.	22	5	9	4	02135
northeasterly. <b>Tai Tung Street,</b> B.P., Public way, from 103 Hudson Street to near 106 Tyler Street.	20 3	2	2	6	02131	<b>Temple Place,</b> B.P., Public way, from 141 Tremont Street to 481 Washington Street.	3	8	2	1	02111
Talbot Avenue, Dor., Public way, from 870           Blue Hill Avenue at Harvard Street to	5	0	2	1	02111	<b>Temple Street,</b> B.P., Public way, from 128 Cambridge Street to 16 Derne Street.	3	6	1	1	02114
opposite 6 Norfolk Street and after an interval, from 618 Washington Street to 174 Ashmont Street and opposite 1894 Dorchester						<b>*Temple Street,</b> Chsn., Private way, from 10 Dorrance Street to northwesterly.	2	7	1	1	02129
Avenue at Peabody Square. 1 - 141, At Franklin Field. 2 - 100	14 14	10 7	4 4	7 7	02124 02124	<b>Temple Street,</b> Dor., Public way, from 146 Manchester Street to opposite 46 River Street.	17	14	3	7	02126
102 - 100 102 - 198, 147 - 195 204 - 292, 215 - 291 297 - 303, 306 - 312	14 14 17 17	2 5 3	4 4 4	7 7 7	02124 02124 02124 02124	<b>Temple Street,</b> W.R., Public way, from 527 Baker Street to 2105 Centre Street and 7 Spring Street. 1 - 49, 2 - 56	20	5	6	6	02132
315 - 339, 316 - 348 352 - 410, 363 - 451 412 - 560	17 17 16	5 6 3	4 4 3	7 7 7	02124 02124 02124	67 - 271, 68 - 248 252 - 350, 279 - 341	20 20	13 17	6 6	6 6	02132 02132 02132
465 - 573 <b>*Talbot Place,</b> Dor., Private way, from 504	17	9	4	7	02124	<b>Temple Terrace,</b> W.R., Public way, from 268 Perham Street to 341 Temple Street.	20	17	6	6	02132
Talbot Avenue to northeasterly at the M.B.T.A. Railroad.	16	3	3	7	02124	Templeton Street, Dor. Note; see Monsignor Patrick J. Lydon Way.					
<b>Tampa Street,</b> Dor., H.P., Public way, from opposite 564 Cummins Highway to opposite 54 Seminole Street.	18	6	5	8	02126	*Templeton Way, Dor., Private way, from 126 Monsignor Patrick J. Lydon Way to northeasterly.	16	6	3	7	02124
<b>Tamworth Street,</b> B.P., Public way, from 52 Boylston Street to La Grange Street near Tremont Street.	3	8	2	1	02116	<b>Tenean Street,</b> Dor., Public way, from 818 William T. Morrissey Boulevard to the northwesterly side of the State Highway and after an interval, from the southeasterly side					
<b>Tanglewood Road,</b> Dor., Public way, from 1113 Washington Street to approximately 185 feet southwesterly.	17	14	3	7	02124	of the State Highway at Conley Street to opposite 13 Lawley Street.	16	10	3	7	02122
<b>Tappan Street,</b> W.R., Public way, from 855 South Street to approximately 454 feet northeasterly.	20	4	5	6	02131	<b>Tennis Road,</b> Dor., from 101 Almont Street to 1425 Blue Hill Avenue. Public way, from 1425 Blue Hill Avenue to approximately 759 feet northwesterly.					
<b>Tarleton Road,</b> W.R., Public way, from 1 Chesbrough Road to 82 Temple Street.	20	10			00100	*Private way, from the end of the public way to 101 Almont Street.	18	3	5	7	02126
1 - 13 2 - 36, 17 - 35	20 20	13 5	6 6	6 6	02132 02132	<b>Tennyson Street,</b> W.R., Public way, from 183 La Grange Street to 76 Woodard Road.	20	10	6	6	02132
<b>Taunton Avenue,</b> H.P., Public way, from opposite 67 Oakcrest Road and 60 Ralston Road to 132 Wood Avenue. 1 - 79, 2 - 94	18	6	5	8	02126	<b>Teragram Street,</b> E.B., Public way, from 160 Bayswater Street to between 1159 and 1179 Saratoga Street.	1	12	1	9	02128
81 - 109, 98 - 126 <b>Taylor Street,</b> B.P., Public way, from 12	18	5	5	8	02126	*Teresa Terrace, H.P., Private way, from 985 Metropolitan Avenue to approximately 280	10		_	0	00106
Dwight Street to opposite 2 Milford Street.	3	7	2	1	02118	feet southwesterly. <b>Terminal Street,</b> Chsn., Public way, from	18	16	5	8	02136
<b>Taylor Street,</b> Dor., Public way, from 478 Neponset Avenue to 5 Rice Street and after an interval, from the M.B.T.A. Railroad to near 6 Water Street.	16	10	3	7	02122	Chelsea Street at Mystic Terminal to 267 Medford Street. Odd Even	2 2	27	1	1	02129 02129
<b>*Taylor Terrace,</b> Dor., Private way, from 46 River Street to southeasterly.	17	14	3	7	02126	<b>Terminal Wharf</b> , Chsn., Private way, at the end of Terminal Street.	2	2/7	1	1	02129
						en or reminar steet.	2	<i>41</i>	1	1	02127

Street	Wd	Prec	Dist	PWI	D Zip	Street	Wd	Prec	Dist	PWI	D Zip
<b>Termine Avenue,</b> W.R., Public way, from 24 Cranston Street to 33 Sheridan Street.	19	1	6	2	02130	Thirteenth Street, Chsn., from Chelsea Street to southeasterly.					
<b>*Terrace Place,</b> Rox., Private way, from near 80 Terrace Street to southeasterly at the M.B.T.A. Railroad.	10	5	8	10	02120	Public way, from Chelsea Street to opposite 110 First Avenue. Private way, from 110 First Avenue to southeasterly.	2	2	1	1	02129
<b>Terrace Street,</b> Rox., Public way, from opposite 38 New Heath Street to near and opposite 1427 Tremont Street.	10	5	8	10	02120	<b>Thomas Park</b> , S.B., Public way, from 75 G Street, going around Telegraph Hill to 40 Old Harbor Street and from opposite 61 Old					
<b>*Terry Way</b> , H.P., Private way, from Circuit Avenue to Commonwealth Road.	18	8	5	8	02136	Harbor Street, going around Telegraph Hill to opposite 96 G Street. 1-14, 56 - 69	7	3	2	5	02127
<b>Tesla Street,</b> Dor., Public way, from 33 Edgewater Drive to 578 River Street.	18	4	4	8	02126	15-55 Thomas Street, W.R., Public way, from 10	7	4	2 2	5	02127
<b>Tetlow Street,</b> Rox., Public way, from Evans Way to 115 Palace Road.	4	10	8	10	02115	Brewer Street to 753 Centre Street. Thompson Island, Boston Harbor.	19 1	8	6	2	02130
*Thacher Court, B.P., Private way, from 29 Thacher Street to northwesterly.	3	4	1	1	02113	Thompson Square, Chsn., at the junction of		1/2	1	1	02120
Thacher Street, B.P., Public way, from 91 North Washington Street to opposite 97						Dexter Row, Main Street and Warren Street. <b>Thompson Street,</b> H.P., Public way, from 238	2	1/3	1	1	02129
Prince Street, Dor., Public way, from 70	3	4	1	1	02113	Reservation Road to approximately 1,300 feet southwest of 19 Franklin Street.	18	19	5	8	02136
Harvard Street to 551 Park Street. <b>Thatcher Street,</b> H.P., Public way, from 24	17	1	4	3	02124	*Thomson Place, S.B., Private way, from near 354 Congress Street to 73 Seaport Boulevard.	6	1	2	5	02210
Bradlee Street to 986 Hyde Park Avenue. 1 - 37, 2 - 38 42 - 80, 45 - 81	18 18	14 8	5 5	8 8	02136 02136	*Thor Terrace, Bri., Private way, from 410 Cambridge Street to southwesterly.	21	4	9	4	02134
<ul> <li>*Thatcher Terrace, Dor., Private way, from 12 Windermere Road to southeasterly.</li> <li>*Thayer Street, B.P., Private way, from</li> </ul>	13	6	3	3	02125	<b>Thoreau Path</b> , B.P., Public way, from Charles Street between Blossom Street and Martha Road to opposite 68 William Cardinal O'Connell Way.	3	5	8	1	02114
Albany Street between Paul Sullivan Way and Randolph Street to 450 Harrison Avenue.	3	7	2	1	02118	*Thorn Street, B.P., Private way, from southwest of East Brookline Street at the rear	5	5	0	1	02114
<b>Thelma Road,</b> Dor., Public way, from 105 Neponset Avenue to 42 Train Street.	16	5	2	7	02122	of 615 Albany Street to northeast of East Canton Street at the rear of 595 Albany Street .	8	1/2	2	1	02118
<b>Theodore Street,</b> Dor., Public way, from opposite 47 Middleton Street to 754 Morton Street.						<b>Thorn Street,</b> H.P., from 745 River Street to northeast of Johnray Road. Public way, from 745 River Street to					
Odd Even	14 14	13 5	4 4	7 7	02124 02124	approximately 250 feet northeasterly. Private way, from the end of the public way to northeast of Johnray Road.	18	5	5	8	02126
<b>Theodore A. Glynn Way</b> , Rox., Public way, from 960 Massachusetts Avenue to 133 Southampton Street.	8	6	7	1	02118	Thorndike Street, B.P., Public way, from Harrison Avenue between Melnea Cass	10	5	5	0	02120
<b>Theodore Parker Road,</b> W.R., Public way, from 14 Ardmore Road to 416 Weld Street.	20	-	6	ſ	02122	Boulevard and Newcomb Street to 1946 Washington Street.	8	3	7	1	02118
1 - 67, 2 - 100 71 - 165, 106 - 168	20 20	7 19	6 6	6 6	02132 02132	<b>Thorndike Street, Bri.</b> , Public way, from 1132 Commonwealth Avenue to the Boston and Brookline Boundary Line.	21	3	9	4	02146
<b>Thetford Avenue,</b> Dor., Public way, from opposite 14 Evans Street to opposite 191 Norfolk Street.	17	7	4	7	02124	<b>Thornley Street,</b> Dor., Public way, from 1075 Dorchester Avenue to 62 Pleasant Street.	13	9	3	3	02125
<b>Third Avenue,</b> Chsn., Public way, from opposite 110 Sixth Street to Ninth Street and after an interval, from opposite 149 Thirteenth Street to 75 Sixteenth Street.	2	2	1	1	02129	*Thornton Place, Rox., Private way, from Thornton Street between Vale Street and Valentine Street to southeasterly.	11	2	7	10	02119
Third New Way, H.P., Public way, from between 78 and 156 Fairmount Avenue at the	-	-	1	1	0212)	<b>Thornton Street,</b> Rox., Public way, from between 16 and 32 Guild Street to opposite 14 Marcella Street.	0	5	7	10	02110
Neponset River to approximately 200 feet northeasterly at the M.B.T.A. Railroad.	18	16	5	8	02136	1 - 59, 2 - 90 61 - 193, 96 - 194	9 11	5 2	7 7	10 10	02119 02119
*Third Street Court, S.B., Private way, from 292 Athens Street to 257 West Third Street.	6	3	2	5	02127	*Thornton Terrace, Rox., Private way, from 184 Thornton Street to southeasterly.	11	2	7	10	02119
						*Thrush Street, W.R., Private way, from 66 Heron Street to 15 Willet Street.	20	10	6	6	02132

Street	Wd	Prec	Dist	PWI	) Zip	Street	Wd	Prec	Dist	PWI	D Zip
<b>Thurlow Street,</b> W.R., Public way, from 135 Dent Street to 568 La Grange Street.	20	12	6	6	02132	<b>Tonawanda Street,</b> Dor., Public way, from 72 Claybourne Street to 481 Geneva Avenue at Waldeck Street.					
<b>Thurston Street,</b> E.B., Public way, from opposite 8 Barnes Avenue to 57 Bayswater Street.	1	12	1	9	02128	1 - 135, 2 - 126 130 - 142 137 - 143	17 17 17	2 3 1	4 4 4	3 3 3	02124 02124 02124
<b>Thwing Street,</b> Rox., Public way, from opposite 202 Highland Street to Mulvey Terrace.	11	1	7	10	02119	<b>Topalian Street,</b> Dor., Public way, from between 49 and 69 Edgewater Drive to 596 River Street.	18	5	5	8	02126
<b>Tibbett's Town Way</b> , Chsn., Public way, from Essex Street at the rear of 358 Main Street to 318 Main Street.	2	6	1	1	02129	<b>Topeka Street,</b> Rox., Public way, from 130 Southampton Street to 75 South Bay Avenue.	8	2	2	1	02118
<b>Ticknor Street,</b> S.B., Public way, from 1640 Columbia Road to opposite 78 Marine Road.	7	1	2	5	02127	<b>Topliff Street,</b> Dor., Public way, from 189 Bowdoin Street to 392 Geneva Avenue. 1 - 31, 2 - 24	15	2	4	3	02122
<b>Tide Street,</b> S.B., Private way, from Dry Dock Avenue to Fid Kennedy Avenue.	6	1	2	5	02210	28 - 92 37 - 97, 94 - 108	15 15	7 5	3 4	3 3	02122 02122
<b>Tilesboro Street,</b> Dor., Public way, from 128 Neponset Avenue to Worrell Street at		_		_		<b>Toppan Avenue,</b> W.R., Public way, from 29 Charme Avenue to 26 Sammett Avenue.	18	7	5	6	02131
McMorrow Playground. <b>Tileston Place,</b> B.P., Private way, from between 11 and 15 Tileston Street to	16	5	3	7	02122	<b>Torpie Street</b> , Rox., Public way, from 1580 Tremont Street to approximately 111 feet southwesterly.	10	3	8	10	02120
<ul><li>northeasterly.</li><li>Tileston Street, B.P., Public way, from 352</li></ul>	3	1	1	1	02113	<b>Torrey Street,</b> Dor., Public way, from 683 Washington Street to 42 Wentworth Street.	17	8	4	7	02124
Hanover Street to 181 Salem Street. 1 - 39 2 - 36	3 3	1 3	1 1	1 1	02113 02113	<b>Tovar Street,</b> Dor., Public way, from opposite 387 Bowdoin Street to 34 Cameron Street.	15	4	3	3	02122
40 - 56, 43 - 53 <b>Tileston Street,</b> H.P., Public way, from 105	3	2	1	1	02113	*Tower Street, E.B., Private way, from opposite 136 Gladstone Street to 162 Orient					
Radcliffe Road to near 797 River Street.	18	5	5	8	02126	Avenue. Tower Street, W.R., Public way, from 2 Hyde	1	13	1	9	02128
<b>Tilman Street,</b> Dor., Public way, from 1849 Dorchester Avenue to approximately 218 feet northwesterly.	16	3	3	7	02124	Park Avenue at 3724 Washington Street to approximately 1,111 feet southeasterly at the Forest Hills Cemetery.	11	8	6	2	02130
<b>*Tina Avenue,</b> H.P., Private way, from 11 Oakwood Street to 168 Wood Avenue.	18	6	5	8	02136	<b>Town Street,</b> H.P., Public way, from opposite 72 Charles Street to 96 Sunnyside Street.	18	19	5	8	02136
<b>Tip Top Street,</b> Bri., Public way, from opposite 46 Tremont Street to 652 Washington Street.	22	4	9	4	02135	<b>Townsend Street,</b> H.P., Private way, from 55 Braeburn Road to 31 Hale Street.	18	12	5	8	02136
<b>Tiverton Road,</b> Dor., Public way, from opposite 29 Lorna Road to approximately 82 feet southeast of 2 Glenhill Road.	18	1	4	7	02126	<b>Townsend Street,</b> Rox., Public way, from 435 Warren Street to 2878 Washington Street. 1 - 75, 2 - 76 79 - 117, 80 - 114	12	3 8	7	10 10	02119 02121
Tobin Bridge, Chsn., Chelsea. Note; see Maurice J. Tobin Bridge.						116 - 198, 121 - 259 200 - 260	12 12	2 6	7 7	10 10	02121 02121
<b>Tobin Road,</b> W.R., Public way, from opposite 51 Pleasantdale Road to 5295 Washington Street.	20	15	6	6	02132	<ul> <li>Tracton Avenue, H.P., from 28 Tileston Street to southwesterly.</li> <li>Public way, from 28 Tileston Street to approximately 128 feet southwesterly.</li> </ul>					
<b>*Toland Court,</b> Rox., Private way, from 202 Norfolk Avenue to northeasterly at the M.B.T.A. Railroad.	8	6	7	3	02119	Private way, from the end of the public way to southwesterly.	18	5	5	8	02126
<b>Toledo Terrace,</b> Dor., Public way, from 24 Arcadia Street to Charles Street Footway.	15	8	3	3	02122	<b>Train Street,</b> Dor., Public way, from 504 Ashmont Street to opposite 14 Victory Road. 1 - 75, 2 - 104	16	5	3	7	02122
<b>Toll Gate Way</b> , W.R., Public way, from opposite 168 Hyde Park Avenue to between 3870 and 3880 Washington Street.	19	7	6	2	02131	<ul> <li>81 - 183, 106 - 180</li> <li>*Transit Street, S.B., Private way, from 573 Dorchester Avenue to approximately 89 feet</li> </ul>	16	7	3	7	02122
<b>Tolman Street,</b> Dor., Public way, from 304 Neponset Avenue to opposite 3 Norwood						westerly. <b>Trapelo Street,</b> Bri., Public way, from 21	7	6	2	5	02127
Street. <b>Note;</b> Tolman Street, is separated by William T. Morrissey Boulevard.	16	10	3	7	02122	Glenmont Road to 201 Lake Street. 1 - 59, 2 - 16 22 - 60	22 22	8 9	9 9	4 4	02135 02135
						<b>Trask Street,</b> B.P., Public way, from 849 Harrison Avenue to 6 Parmelee Street at the rear of 659 Massachusetts Avenue.	8	2	2	1	02118

Street	Wd	Prec	Dist	PW	D Zip	Street	Wd	Prec	Dist	PW	D Zip
Traveler Street, B.P., Public way, from Albany Street between East Berkeley Street						*Trevore Street, W.R., Private way, from 77 De Soto Road to 74 Edgemere Road.	20	3	6	6	02132
and Herald Street to Washington Street between East Berkeley Street and William E. Mullins Way.	3	8	2	1	02118	<b>Trident Street,</b> E.B., Public way, from 752 Bennington Street to between 911 and 935 Saratoga Street.	1	13	1	9	02128
Travis Street, Bri., Public way, from opposite 10 Rena Street to 168 Western Avenue.	22	1	9	4	02134	Trinity Place, B.P., Public way, from St. James Avenue between Clarendon Street and					
<b>Treadway Road,</b> Dor., Public way, from 12 Savin Hill Avenue to approximately 68 feet northwest of Doris Street.	13	9	3	3	02125	Dartmouth Street to approximately 115 feet southeast of 430 Stuart Street. <b>Trinity Terrace,</b> Dor., Public way, from 16	4	2	2	1	02116
<b>Trelawney Street,</b> H.P., Private way, from 48 Blake Street to 30 Orchard Street.	18	6	5	8	02126	Norwell Street to approximately 300 feet southeasterly.					
<b>Tremlett Street,</b> Dor., Public way, from opposite 17 Waldeck Street to 482	17	2	4	7	02124	Note; the island, within Trinity Terrace, is not part of the Public way.	14	2	4	3	02121
Washington Street. *Tremont Place, B.P., Private way, from 6 Passen Street to contract the Company	17	3	4	7	02124	*Trotter Court, B.P., Private way, from Kendall Street near Shawmut Avenue to opposite 59 Lenox Street.	9	3	7	1	02118
Beacon Street to southeasterly at the Granary Burying Ground. <b>Tremont Place,</b> Bri., Private way, from 86	3	6	1	1	02108	<b>Trull Street,</b> Dor., Public way, from between 14 and 26 Bellevue Street to 79 Hancock					
Tremont Street, B.P., Rox., Public way, from	22	4	9	4	02135	Street. Odd Even	15 15	1 4	3 3	3 3	02125 02125
722 Huntington Avenue to Scollay Square at Court Street. Boston Common. 1 - 129, 2 - 128 130 - 186, 131 - 183 188 - 300 191 - 555, 302 - 498 500 - 544 552 - 590 557 - 647 592 - 692 655 - 683 694 - 780, 765 - 781 782 - 920, 783 - 791 793 - 921 922 - 998 923 - 1447, 1002 - 1398 1404 - 1454 1451 - 1617, 1456 - 1542 1548 - 1634, 1621 - 1637 <b>Tremont Street,</b> Bri., Public way, from	5 3 3 5 3 3 4 9 4 4 9 9 9 9 9 9 9 9 10 10	3 6 8 8 1 7 7 1 1 3 4 2 3 4 3 4 5 2 3	8 1 2 2 1 2 2 2 2 2 7 7 7 7 7 7 7 7 8 8 8	1 1 1 1 1 1 1 1 1 1 1 1 1 1 1 1 1 1 1	02111 02108 02111 02116 02116 02118 02118 02118 02118 02118 02118 02118 02118 02118 02118 02118 02118 02118 02120 02120 02120 02120	<ul> <li>Truman Parkway, H.P., from 312 Neponset Valley Parkway to the Boston and Milton Boundary Line and after an interval, from the Boston and Milton Boundary Line near Cranmore Road to the Boston and Milton Boundary Line near Metropolitan Avenue.</li> <li>Note; this parkway, is under the care, control and custody of the M.D.O.T. 480 - 722, 561 - 605 691 - 783, 726 - 870 890 - 1084, 1065 1233</li> <li>*Trustman Terrace, E.B., Private way, from 86 Brandywyne Drive to approximately 292 feet northwesterly.</li> <li>Tucker Street, Dor., Public way, from 2 Callender Street to 39 Woodrow Avenue.</li> <li>Tuckerman Street, S.B., Public way, from 327 Dorchester Street to 19 Middle Street.</li> <li>Tudor Street, S.B., Public way, from 157 D</li> </ul>	18 18 18 18 1 1 14 7	16 18 17 20 13 10 5	5 5 5 5 1 4 2	8 8 8 9 7 5	02136 02136 02136 02136 02128 02128 02124 02127
between 618 and 640 Washington Street at Oak Square to the Boston and Newton Boundary Line.	22	4	9	4	02135	Street to 187 Dorchester Street. 95 - 147, 106 - 142 148 - 198, 153 - 197 202 - 230, 203 - 321	6 6 7	2 3 5	2 2 2	5 5 5	02127 02127 02127
<b>Tremont Street,</b> Chsn., Public way, from Lowney Way between Bunker Hill Street and Prospect Street to 14 Monument Square. 1 - 21 2 - 48, 43 - 51 50 - 94, 53 - 89	2 2 2	3 4 2	1 1 1	1 1 1	02129 02129 02129	<ul> <li>Tufts Street, B.P., Public way, from 89 South Street to approximately 55 feet northwest of 109 Lincoln Street.</li> <li>Tufts Street, Chsn., Public way, from 55</li> </ul>	3	8	2	1	02111
<b>Trent Street,</b> Dor., Public way, from 8 Clarkson Street to 7 Coleman Street.	15	4	3	3	02125	Bunker Hill Street at 49 Vine Street to 98 Medford Street.	2	2	1	1	02129
Trenton Street, Chsn., Public way, from 15 Bartlett Street to 170 Bunker Hill Street.	2	4	1	1	02129	<b>Tupelo Street,</b> Rox., Public way, from 16 Quincy Street to 27 Savin Street.	12	6	7	3	02119
<b>Trenton Street,</b> E.B., Public way, from 291 East Eagle Street to 325 Meridian Street. 1 - 157, 2 - 108 110 - 160	1 1 1	7 8 9	1 1 1	9 9 9	02128 02128 02128	<b>Turner Street,</b> Bri., Public way, from opposite 281 Faneuil Street to 517 Washington Street. 1 - 95 2 - 94	22 22	10 7	9 9	4 4	02135 02135
159 - 247, 192 - 234 <b>Trescott Street,</b> Dor., Public way, from 58 Bakersfield Street to 45 Pleasant Street.	1	6	3	3	02128	<b>Turquoise Way,</b> Rox., Public way, from 22 McGreevey Way to 23A Smith Street.	10	1	8	10	02120

Street	Wd	Prec	Dist	PW	D Zip	Street	Wd	Prec	Dist	PW	D Zip
Turtle Pond Parkway, H.P., from the Dedham Parkway and Enneking Parkway through the Stony Brook Reservation to between 1600 and 1724 River Street at Alvarado Avenue. Note; this is a park road, under the care, control and custody of the D.C.R.	18	19	5	8	02136	<ul> <li>Tyler Street, B.P., Public way, from 55 Beach Street to Oak Street at the rear of 200 Harrison Avenue.</li> <li>Tyler Street, H.P., Public way, from near 870 Truman Parkway to 137 Washington Street. 14 - 38</li> <li>15 - 71 (0, -72)</li> </ul>	3 18 18	8 18 17	2	1	02111
<b>Tuttle Street,</b> Dor., Public way, from 1 Hartland Street to 92 Savin Hill Avenue.	13	10	3	3	02125	15 - 71, 60 - 72 <b>Tyndale Street,</b> W.R., Public way, from 60	18	1/	5	8	02136
<ul> <li>Twombley Place, Rox., Private way, from 781 Parker Street to northwesterly.</li> <li>*Twomey Court, S.B., Private way, from opposite 870 East Fifth Street to between 874 East Sixth Street and Farragut Road.</li> </ul>	10 6	5 9	8 2	10 5	02120 02127	Guernsey Street to 25 Walworth Street. 1 - 57 2 - 60 59 - 133, 62 - 150	20 20 20	4 2 7	5 5 6	6 6 6	02131 02131 02131

## 

Street	Wd	Prec	Dist	PW	D Zip	Street	Wd	Prec	Dist	PW	D Zip
<b>Ufford Street,</b> Dor., Private way, from 10 Dyer Street to northwesterly.	17	7	4	7	02124	<b>Upham's Court,</b> Dor., Private way, from opposite 632 Columbia Road to southeasterly.	7	10	7	3	02125
<b>Ukraine Way</b> , W.R., Public way, from opposite 76 Hyde Park Avenue to between 3699 and 3841 Washington Street.	19	7	6	2	02131	<b>Upland Avenue,</b> Dor., Public way, from 98 Melville Avenue to opposite 261 Park Street. 1 - 7, 2 - 36 9 - 27	17 16	3	4 2	7 7	02124 02124
Undine Road, Bri., Public way, from 34 Lake Street to 58 Lake Street.	22	8	9	4	02135	Upton Street, B.P., Public way, from 331	10	1	2	/	02124
<b>Union Avenue</b> , W.R., from 183 Green Street to Washington Street between and opposite						Shawmut Avenue to 590 Tremont Street. Odd Even	3 9	7 1	2 2	1 1	02118 02118
Kenton Road and Rockvale Circle. Public way, from 183 Green Street to approximately 794 feet southwesterly (near # 58 Union Avenue).						*Upton Street, H.P., Private way, from 42 Vernon Street to southeasterly.	18	19	5	8	02136
*Private way, from the end of the public way to Washington Street between and opposite Kenton Road and Rockvale Circle.	11	7	6	2	02130	*Utica Place, B.P., Private way, from Utica Street between Beach Street and Kneeland Street to southeasterly.	3	8	2	1	02111
<b>*Union Court,</b> Chsn., Private way, from 108 Main Street to southwesterly.	2	1	1	1	02129	Utica Street, B.P., from Tufts Street between Lincoln Street and South Street to approximately 450 feet southwest of 165					
Union Park, B.P., Public way, from 22 Montgomery Street to 315 Shawmut Avenue. 1 - 53, 2 - 52	3	7	2 2	1	02118	Kneeland Street. Public way, from 105 Beach Street to approximately 450 feet southwest of 165					
54 <b>Union Square,</b> Bri., at the junction of Brighton Avenue, Cambridge Street and North	4	1	2	1	02118	Kneeland Street. *Private way, from 100 Beach Street to Tufts Street between Lincoln Street and South Street.	3	8	2	1	02111
Beacon Street. Union Street, B.P., Public way, from 143	21/22	2/6	9	4	02134	*Vale Court, Rox., Private way, from 38 Vale					
Hanover Street to 6 North Street at Dock Square.	3	6	1	1	02108	Street to southwesterly. Vale Street, Rox., Public way, from 47 Marcella Street to emostic 184 Thereton	11	2	7	10	02119
<b>Union Street,</b> Bri., Public way, from 56 Chestnut Hill Avenue to 55 Monastery Road.	21	11	0	4	02125	Marcella Street to opposite 184 Thornton Street.	11	2	7	10	02119
1 - 31, 2 - 70 37 - 115 72 - 116	21 22 21	11 3 13	9 9 9	4 4 4	02135 02135 02135	Valencia Road, H.P., Public way, from 36 Linwood Street to approximately 59 feet southwest of 28 Avila Road.	18	12	5	8	02136
<b>Union Street,</b> Chsn., Public way, from 43 Lynde Street to 116 Main Street.	2	1	1	1	02129	Valenti Way, B.P. Note; see Anthony "Rip" Valenti Way.					
<b>Union Wharf</b> , B.P., Private way, from 343 Commercial Street to southeasterly.	3	1	1	1	02109	Valentine Street, Rox., Public way, from opposite 39 Fulda Street to 2789 Washington Street.	11	2	7	10	02119
Union Park Street, B.P., Public way, from 473 Albany Street to 314 Shawmut Avenue. 1 - 27, 2 - 134 33 - 121	3 8	7 1	2 2	1 1	02118 02118	Vallar Road, E.B., Public way, from opposite 154 Faywood Avenue to approximately 1,200 feet northwesterly.	1	14	1	9	02119
<b>Unity Court,</b> B.P., Private way, from 7 Unity Street to northwesterly and northeasterly.	3	2	1	1	02113	Vallaro Road, H.P., Public way, from 1838 River Street to 32 West Milton Street.					
Unity Street, B.P., Public way, from 24 Charter Street to 39 Tileston Street.						1 - 71, 2 - 64 90, 91 - 99	18 18	20 19	5 5	8 8	02136 02136
Odd Even	3 3	2 1	1 1	1 1	02113 02113	Valley Road, Dor., Public way, from 2123 Dorchester Avenue to 1008 Washington Street.					
Unity Way, W.R., Public way from Beechland Circle to Beechland Circle.	18	11	5	6	02131	1 - 61, 20 - 62 2 - 16	17 17	4 13	3 3	7 7	02124 02124
<b>University Bridge,</b> B.P., Cambridge. <b>Note;</b> see Boston University Bridge.						Van Brunt Street, H.P., Public way, from 62 Cranmore Road to Wakefield Avenue between	10	17	5	0	02126
<b>University Road,</b> B.P., Public way, from between 685 and 785 Commonwealth Avenue to James J. Storrow Memorial Drive.	21	2	8	1	02215	Badger Road and Needham Road. Vancouver Street, Rox., from 60 Louis Prang Street to Ward Street between Ponce Way and	18	17	5	8	02136
<b>Upcrest Road,</b> Bri., Public way, from 139 Brooks Street to between 15 and 47 Dunboy Street.	22	7	9	4	02135	St. Alphonsus Street. Public way, from 60 Louis Prang Street to opposite 574 Huntington Avenue. *Private way, from between 574 and 610					
<b>Upham Avenue,</b> Dor., Public way, from 12 Hancock Street to near and opposite 14 Mt. Cushing Terrace.	13	5	7	3	02125	Huntington Avenue to Ward Street between Ponce Way and St. Alphonsus Street. 1 - 57, 32 - 58 2 - 30	4 4	10 9	8 7	10 10	02120 02120

Street	Wd	Prec	Dist	PWI	D Zip	Street	Wd	Prec	Dist	PW	D Zip
*Vanderbilt Avenue, H.P., Private way, from 62 Blake Street to 12 Orchard Street.	18	6	5	8	02126	Vershire Street, W.R., from 10 Cowing Street to approximately 8 feet southwesterly. Public way, from 10 Cowing Street to					
Van Ness Street, B.P., Public way, from near 176 Ipswich Street to 16 Kilmarnock Street.	5	2	8	10	02215	approximately 40 feet southwest of 57 Allevne Street.					
<b>Van Winkle Street,</b> Dor., from 41 Carruth Street to 2012 Dorchester Avenue. Public way, from 41 Carruth Street to opposite						*Private way, from the end of the public way to approximately 8 feet southwesterly.	20	10	6	6	02132
81 Bushnell Street and after an interval, from a point approximately 774 feet northeast of 2012 Dorchester Avenue at the M.B.T.A. Railroad to 2012 Dorchester Avenue.						<ul> <li>*Vesper Street, W.R., Private way, from between 3 and 9 Vermont Street to northwesterly.</li> <li>Vesta Road, Dor., Public way, from 820 Blue</li> </ul>	20	17	6	6	02132
*Private way, from 81 Bushnell Street to southwesterly at the M.B.T.A. Railroad. Odd	16	11	3	7	02124	Hill Avenue to between 219 and 239 Harvard Street.	14	9	4	3	02124
Even	16	8	3	7	02124	Veterans Drive, W.R. Note; see Jewish War Veterans Drive.					
Varick Road, W.R., Public way, from opposite 112 Chesbrough Road to 246 Temple Street. Odd	20	17	6	6	02132	Veterans of Foreign Wars Parkway, W.R., from opposite 1200 Centre Street to the					
Even	20	13	6	6	02132	Boston and Dedham Boundary Line. Note; the portion of the Veterans of Foreign					
Varney Street, W.R., Public way, from 89 Wachusett Street to 15 Wenham Street.	19	7	6	2	02130	Wars Parkway, from opposite 1200 Centre Street to 255 Spring Street, is under the care, control and custody of the D.C.R.					
<b>Vassar Street,</b> Dor., Public way, from opposite 75 Norwell Street to 275 Washington Street.	14	2	4	3	02121	<b>Note;</b> the portion of the Veterans of Foreign Wars Parkway, from 320 Spring Street to the Boston and Dedham Boundary Line, is under					
<ul> <li>Vaughan Avenue, Dor., from 148 Geneva Avenue to opposite 20 Wyola Place.</li> <li>Public way, from 148 Geneva Avenue to 163 Devon Street.</li> <li>* Private way, from opposite 163 Devon Street</li> </ul>						the care, control and custody of the M.D.O.T. <b>Note;</b> the portion of the Veterans of Foreign Wars Parkway, from 320 Spring Street to the Boston and Dedham Boundary Line, is also					
to opposite 20 Wyola Place.	14	1	4	3	02121	part of the Blue Star Memorial Highway. 1 - 299, 2 - 300	20	6	6	6	02131
<b>*Venden Place,</b> Chsn., Private way, from 74 Rutherford Avenue to northwesterly.	2	1	1	1	02129	301 - 347, 302 - 400 353 - 523, 402 - 470, within the Town of Brookline.	20	19	6	6	02167
<b>*Venice Street,</b> E.B., Private way, from 268 Maverick Street to northeasterly.	1	2	1	9	02128	472 - 500, 525 - 681 502 - 672	20 20	20 20	6 6	6 6	02167 02132
<b>Ventura Street</b> , Dor., Public way, from opposite 90 Butler Street to Medway Street at the Neponset River Reservation.	17	13	3	7	02124	676 - 1172, 685 - 1181 1176 - 1400, 1185 - 1303 1309 - 1515, 1430 - 1520	20 20 20	17 5 16	6 6 6	6 6 6	02132 02132 02132
<b>Vera Street,</b> Dor., Public way, from 64 Gallivan Boulevard to approximately 309 feet northwesterly.	17	12	3	7	02124	Veterans Memorial Circle, Rox., at the junction of Dudley Street and Roxbury Street at John Eliot Square.					
<b>Verdun Street,</b> Dor., Public way, from 62 Carruth Street to 424 Gallivan Boulevard.	16	11	3	7	02124	Note; it's a safety island. Viaduct, S.B.					
Vermont Street, W.R., Public way, from 421 Baker Street to 236 Corey Street.	10	11	5	,	02124	<b>Note;</b> this viaduct, is now called, World Trade Center Avenue.					
1 - 375, 246 - 290 2 - 238	20 20	17 12	6 6	6 6	02132 02132	Vicksburg Street, S.B., Public way, from 485 East First Street to near 576 East Second Street.	6	5	2	5	02127
296 - 336 340 - 370	20 20	13 17	6 6	6 6	02132 02132	Victor Street, Dor., Public way, from 89	0	5	2	5	02127
*Verndale Street, Dor., Private way, from 15 Maryknoll Street to approximately 183 feet				_		Brook Avenue to 21 Dean Street. Odd Even	13 12	1 2	7 7	3 3	02125 02125
northwesterly. *Vernon Street, H.P., Private way, from 200	18	1	4	7	02126	Victoria Street, Dor., Public way, from 1029	12	2	/	5	02125
Turtle Pond Parkway to southwest of Upton Street.	18	19	7	8	02136	Dorchester Avenue to 38 Pleasant Street. Victoria Heights Road, H.P., Private way,	13	8	3	3	02125
<b>Vernon Street,</b> Rox., Public way, from opposite 799 Shawmut Avenue to 2275 Washington Street.	9	5	7	10	02119	from American Legion Highway to Farrar Avenue.	18	18	5	8	02136
<b>Verona Street,</b> W.R., Public way, from 75 Carolina Avenue to 72 Child Street.	11	9	6	2	02130						
Verrill Street, Dor., Public way, from 805 Morton Street to 64 Woolson Street.	14	5	4	7	02126						

Street	Wd	Prec	Dist	PW	D Zip	Street	Wd	Prec	Dist	PW	D Zip
Victory Road, Dor., from 396 Adams Street to the Neponset River. Public way, from 396 Adams Street to 711 William T. Morrissey Boulevard and after an						Vineland Street, Bri., Public way, from Market Street between Guest Street and North Beacon Street to opposite 286 North Beacon Street.	22	12	9	4	02135
interval, from William T. Morrissey Boulevard to the Sargent William G. Walsh Expressway. Private way, from the Sargent William G. Walsh Expressway to the Neponset River. 1 - 89	16	5	3	7	02122	Vining Street, Rox., Public way, from 52 Francis Street to approximately 180 feet southwest of 58 Fenwood Road. 1 - 35, 16 - 36 2 - 12	10 10	4 3	8 8	10 10	02115 02115
2 - 200, 91 - 229 Vienna Street, E.B., Public way, from	16	2	3	7	02122	Vinson Street, Dor., Public way, from 495 Geneva Avenue to 263 Park Street.	16	1	3	7	02124
opposite 398 Bennington Street to Neptune Road between Bennington Street and Frankfort Street.	1	10	1	9	02128	Vinton Street, S.B., Public way, from 340 Dorchester Street to 96 Preble Street near 313 Old Colony Avenue.	7	6	2	5	02127
<b>View South Avenue,</b> W.R., Public way, from 26 St. Rose Street to approximately 178 feet southwesterly.	11	10	6	2	02130	Violante Street, Dor., from 577A River Street to 36 Rockdale Street. Public way, from 577A River Street to 36					
<b>Viking Street,</b> S.B., Public way, from 649 East Seventh Street to approximately 125 feet southerly.	7	1	2	5	02127	Rockdale Street. *Private way, from 19 Violante Street to northeasterly.	18	4	4	8	02126
Viking Terrace, Dor., Public way, from 15 Dania Street to 6 Linvale Terrace.						Violet Street, Dor., Public way, from 18 Crossman Street to opposite 195 Delhi Street.	18	2	4	7	02126
Odd Even Village Court, B.P., Public way, from East	18 18	4 1	4 4	3 7	02126 02126	<b>Virgil Road,</b> W.R., Public way, from 520 La Grange Street to approximately 332 feet southwesterly.	20	13	6	6	02132
Berkeley Street between Shawmut Avenue and Tremont Street to approximately 388 feet northeasterly.	5	1	2	1	02118	Virginia Street, Dor., Public way, from opposite 52 Bird Street to 747 Dudley Street.	13	5	7	3	02125
<b>Vinal Street,</b> Bri., Public way, from 212 Allston Street between Bellvista Road and						Visconti Road, EB. Note; see George R. Visconti Road.					
Summit Avenue to opposite 33 Woodstock Avenue.	21	8	9	4	02146	Vista Street, W.R., Public way, from opposite 107 Augustus Avenue to opposite 12 Malverna Road.	18	10	5	6	02131
Vincent Road, W.R., Public way, from 22 Gretter Road to 40 Veterans of Foreign Wars Parkway.	20	6	6	6	02131	<b>Vogel Street,</b> W.R., Public way, from 29 Crosstown Avenue to 36 Fairlane Road.	20	15	6	6	02132
<b>*Vine Avenue,</b> Rox., Private way, from 46 Vine Street to southeasterly.	8	7	7	10	02119	Von Hillern Street, Dor., Public way, from between 690 and 749 Dorchester Avenue to					
Vine Street, Chsn., Public way, from near 55 Bunker Hill Street to Chelsea Street between						approximately 619 feet southwest of Locust Street.	7	8	2	3	02125
Fifth Street and Medford Street. <b>Vine Street,</b> Rox., Public way, from 339 Dudley Street to 76 Mt. Pleasant Avenue.	2	2	1	1	02129	<b>Vose Avenue,</b> H.P., Public way, from 98 Beacon Street to between 490 and 570 Truman Parkway and after an interval, from					
1 - 21, 2 - 54 23 - 49	8 8	7 3	7 7	10 10	02119 02119	between and opposite 490 and 570 Truman Parkway to Erie Street.	18	16	5	8	02136



Street	Wd	Prec	Dist	PW	D Zip	Street	Wd	Prec	Dist	PW	D Zip
Wabash Street, Dor., Public way, from opposite 8 Elene Street to 23 Prairie Street.	18	3	5	7	02126	Waldo Terrace, Bri., Public way, from 56 Henshaw Street to 321 Washington Street.	22	3	9	4	02135
Wabeno Street, Rox., Public way, from 35 Waumbeck Street to 30 Wyoming Street.	12	2	7	10	02121	Waldorf Street, Dor., Public way, from 86 Ashmont Street to 30 Mellen Street.	17	9	3	7	02124
Wabon Street, Rox., Public way, from opposite 19 Wabeno Street to 501 Warren						Waldren Road, Rox., Public way, from 50 Walnut Park to 65 Westminster Avenue.	11	3	7	10	02119
Street. Wachusett Street, H.P., Public way, from 720	12	2	7	10	02121	Wales Street, Dor., Public way, from 760 Blue Hill Avenue to 98 Talbot Avenue.					
River Street to approximately 908 feet southeasterly at the Neponset River Reservation.	18	5	5	8	02126	1 - 121, 2 - 48, 82 - 114 52 - 78	14 14	7 2	4 4	3 3	02124 02124
Wachusett Street, W.R., Public way, from 90	10	5	5	0	02120	Walford Way, Chsn., Public way, from 74 Decatur Street to 33 Polk Street.	2	4	1	1	02129
Florian Street to 63 Weld Hill Street. 1 - 243, 2 - 210 214 - 302, 251 - 309	19 19	7 12	6 6	2 2	02130 02130	Walker Street, Chsn., Public way, from 315 Main Street to 19 Wall Street.	2	6	1	1	02120
Wade Street, Bri., Public way, from 2018 Commonwealth Avenue to approximately 661						1 - 57, 2 - 52 56 - 64	2 2	6 5	1 1	1 1	02129 02129
feet southwesterly at Chestnut Hill Park. *Wadleigh Place, S.B., Private way, from	21	16	9	4	02135	Walk Hill Street, Dor., W.R., Public way, from 138 Hyde Park Avenue to 1351 Blue Hill Avenue.					
near 5 Ellery Street to westerly. Wadsworth Street, Bri., Public way, from 52	7	6	2	5	02127	1 - 249, 2 - 250 251 - 549 252 - 720	19 18	7 7	6 5	2 2/7 2/7	02130 02131 02126
Pratt Street to approximately 73 feet southeast of 9 Hartley Terrace.	21	4	9	4	02134	252 - 730 559 - 731	14 18	8 3	4 5	2/7 7	02126 02126
Wainwright Street, Dor., Public way, from 91 Centre Street to 90 Welles Avenue.				_		Wall Street, Chsn., Public way, from Sullivan Street between Bunker Hill Street and Russell Street to opposite 64 Walker Street.					
1 - 15 2 - 54, 17 - 51	17 16	6 3	4 3	7 7	02124 02124	1 - 19, 2 - 18 20 - 32, 21 - 31	2 2	6 5	1 1	1 1	02129 02129
Wait Street, Rox., Public way, from 764 Huntington Avenue to between 28 and 73 Sachem Street.	10	2	0	10	02120	*Wallace Court, Chsn., Private way, from 1 Monument Square and 67 Winthrop Street to southeasterly.	2	3	1	1	02129
1 - 35, 2 - 50 37 - 63, 56 - 68	10 10	3 4	8 8	$\begin{array}{c} 10\\ 10 \end{array}$	02120 02120	<b>*Wallace Park</b> , W.R., Private way, from opposite 102 Bourne Street to southwesterly.	19	12	6	2	02130
Wakefield Avenue, H.P., Public way, from near 1024 Truman Parkway to 168 Washington Street at Needham Road.	18	17	5	8	02136	Walley Street, E.B., from 1150 Bennington Street to the Boston and Revere Boundary					
Wakullah Street, Rox., Public way, from 79 Dale Street to opposite 49 Rockland Street.	12	3	7	10	02119	Line. Public way, from 1150 Bennington Street to 5 Waldemar Avenue.					
Walbridge Street, Bri., Public way, from 1340 Commonwealth Avenue to the Boston and	21	8	9	4	02124	*Private way, from 5 Waldemar Avenue to the Boston and Revere Boundary Line. Odd	1	14	1	9	02128
Brookline Boundary Line. Waldeck Street, Dor., Public way, from 481	21	0	,	4	02134	Even	1	13	1	9	02128
Geneva Avenue at Tonawanda Street to 40 Melville Avenue. 1 - 55, 2 - 62	17	3	4	7	02124	Wallingford Road, Bri., Public way, from 80 Chestnut Hill Avenue to 1767 Commonwealth Avenue.	21	13	9	4	02135
59 - 101, 64 - 92	17	2	4	, 7	02124	Walnut Avenue, Rox., W.R., Public way, from 64 Sigourney Street at Peter Parley Road to					
Waldemar Avenue, E.B., from 1 Orient Avenue opposite 7 Walley Street to opposite 440 William F. McClellan Highway.						opposite 196 Warren Street. 1 - 25, 2 - 78	12	1	7	10	02119
Public way, from 1 Orient Avenue opposite 7 Walley Street to opposite 440 William F.						27 - 215, 80 - 148 150 - 158, 212 - 264 164 - 208	12 12 12	3 5 3	7 7 7	10 10 10	02119 02119 02119
McClellan Highway. *Private way, from 17 Waldemar Avenue to approximately 283 feet southeasterly at						221 - 359 270 - 390	11 12	38	7 7 7	10	02119 02119
Walley Street.	1	14	1	9	02128	361 - 451 453 - 495	11 11	5 5	7 7	2/10	02119 02130
Walden Street, Rox., Public way, from 315 Centre Street to 178 Heath Street.	10	6	6	10	02130	From Seaver Street to Sigourney Street, south side only.	12	7	7	2	02130
Waldo Street, Chsn., Public way, from opposite 44 Charles River Avenue to						*Walnut Court, Dor., Private way, from 123 Walnut Street to southeasterly.	16	10	3	7	02122
approximately 105 feet westerly (underneath, the North Washington Street Bridge) to Paul Revere Park.	2	1	1	1	02129	*Walnut Court, Rox., Private way, from 94 Walnut Avenue to southeasterly.	12	3	7	10	02119

Street	Wd	Prec	Dist	PW	D Zip	Street	Wd	Prec	Dist	PW	D Zip
Walnut Entrance, W.R., from opposite 427 Walnut Avenue and School Street to Pierpont						Wardman Road, Rox., Public way, from 60 Walnut Park to 71 Westminster Avenue.	11	3	7	10	02119
Road and Playstead Road, within Franklin Park. <b>Note;</b> this entrance, into Franklin Park, is						Ware Street, Dor., Public way, from opposite 42 Rill Street to 26 Trull Street.	15	4	3	3	02125
under the care, control and custody of the Boston Parks and Recreation Department.	12	7	7	2	02130	Wareham Street, B.P., Public way, from 519 Albany Street to 618 Harrison Avenue at	8	1	n	1	02119
Walnut Park, Rox., Public way, from 361 Walnut Avenue to 3050 Washington Street. Odd	11	5	7	10	02119	Malden Street. Warner Street, Dor., Public way, from 140 Harvard Street to opposite 636 West Park	8	1	2	1	02118
Even <b>*Walnut Road,</b> W.R., Private way, from 27	11	3	7	10	02119	Street.	14	2	4	3	02124
Chestnut Road to near and opposite 115 Dana Road.	20	15	6	6	02132	Warren Avenue, B.P., Public way, from Berkeley Street between Gray Street and Tremont Street to 430 Columbus Avenue at Columbus Square.					
Walnut Street, B.P., Public way, from 37 Beacon Street to opposite 63 Mt. Vernon Street.	5	3	8	1	02108	1 - 63, 2 - 58 65 - 163, 68 - 168 165 - 207, 172 - 210	5 4 4	1 1 3	2 2 2	1 1 1	02116 02116 02116
Walnut Street, Dor., Public way, from opposite 26 Ericsson Street to Franklin Street and after an interval, from Rice Street and Woodworth Street to 1154 William T. Morrissey Boulevard at Neponset Circle.	16	10	3	7	02122	Warren Avenue, Chsn., Public way, from Constitution Road to Paul Revere Park. Note; this street, is under the North Washington Street Bridge.	2	1	1	1	02129
Walnut Street, H.P., Public way, from 52 Dana Avenue to Second New Way.	18	18	5	8	02136	Warren Avenue, H.P., Public way, from 45 Prospect Street to approximately 250 feet northwest of Truman Parkway at the					
Walnut Street, W.R., Private way, from 35 Belle Avenue to 68 Ledge Hill Road.	20	16	6	6	02132	Neponset River. *Warren Park, H.P., Private way, from 144	18	16	5	8	02136
Walsh Memorial Expressway, Dor. Note; see Sargent William G. Walsh Expressway.						Warren Avenue to approximately 227 feet northeasterly.	18	16	5	8	02136
Walter Street, H.P., Public way, from 1114 River Street to approximately 100 feet						Warren Place, Rox., Public way, from Pevear Place to 88 Warren Street.	12	1	7	10	02119
southeast of 49 Pierce Street. 1 - 45, 2 - 30 54	18 18	13 15	5 5	8 8	02136 02136	<ul><li>Warren Square, B.P., at the junction of Friend Street, Market Street and Merrimac Street.</li><li>Warren Square, Rox.</li></ul>	3	6	1	1	02114
Walter Street, W.R., Public way, from 1200 Centre Street to 873 South Street.						Note; see Joseph Warren Square. *Warren Square, W.R., Private way, from 24					
1 - 139, 66 - 182 2 - 60	20 20	4	5 5	6 6	02131 02131	Green Street to 36 Green Street.	19	6	6	2	02130
163 - 182 200 - 280	19 20	2 1	6 5	2/6 2/6	02131 02131	Warren Street, Bri., Public way, from opposite 715 Cambridge Street to 1443 Commonwealth Avenue.	21	9	9	4	02135
Waltham Street, B.P., Public way, from 550 Tremont Street to 100 Union Park Street.	3	7	2	1	02118	Warren Street, Chsn., Public way, from Constitution Road to Church Court and 10		-	-	-	
Walton Street, Dor., Public way, from 17 Harley Street to 690 Washington Street.	17	9	4	7	02124	Thompson Square. 1 - 45, 2 - 110	2 2	1	1	1	02129
Walworth Street, W.R., Public way, from 942 South Street to 4525 Washington Street at Beech Street.						53 - 109 <b>Warren Street,</b> Rox., Public way, from 451 Blue Hill Avenue to opposite 2235	2	3	1	1	02129
1 - 11, 2 - 18 15 - 105, 24 - 106 111 - 231, 112 - 232	20 20 20	4 2 9	5 5 5	6 6 6	02131 02131 02131	Washington Street. 1 - 61 2 - 60	9 8	5 4	7 7	10 10	02119 02119
<b>*Ward Court,</b> S.B., Private way, from 28 Ward Street to northeasterly.	7	6	2	5	02127	63 - 299, 64 - 264 268 - 370	12 12	1 4	7 7	10 10	02119 02119
Ward Street, Rox., Public way, from 607A Parker Street to St. Alphonsus Street at Huntington Avenue.						303 - 417 372 - 432, 421 - 433 434 - 524 435 - 443	12 12 12 12	5 6 2	7 7 7 7	10 10 10 10	02119 02119 02121 02119
55 - 139 70 - 176	4 10	9 1	7 8 7	10 10	02120 02120 02120	445 - 663, 528 - 648 Warrenton Place, B.P., Public way, from 78	12	2	7	10	02121
<ul><li>141 - 175</li><li>Ward Street, S.B., from 362 Dorchester Street to southerly.</li></ul>	4	10	7	10	02120	Charles Street South to near 78 Warrenton Street.	5	1	2	1	02116
Public way, from 362 Dorchester Street to opposite 59 Preble Street. *Private way, from 59 Preble Street to	_	_		_		Warrenton Street, B.P., Public way, from 100 Stuart Street to Warrenton Place. 1 - 43, 2 - 48 50 - 112 - 51 - 113	3 5	8 1	2 2	1 1	02116 02116
southerly.	7	6	2	5	02127	50 - 112, 51 - 113	5	1	2	1	02110

Street	Wd	Prec	Dist	PWI	D Zip	Street Wd Prec Dist PWD Z	Zip
<b>Warwick Street,</b> Rox., Public way, from 96 Hammond Street to 85 Windsor Street. 1 - 59, 2 - 48 50 - 140, 61 - 139	9 9	3 4	7 7	10 10	02120 02120	Washington Street, Bri., Public way, from the Boston and Brookline Boundary Line to the Boston and Newton Boundary Line.2110940211 - 65211094021	
Washburn Street, S.B., Public way, from 106 Boston Street to opposite 6 Howell Street.	7	8	2	5	02125	$\begin{array}{cccccccccccccccccccccccccccccccccccc$	135
<b>*Washington Place,</b> Chsn., Private way, from 39 Washington Street to northeasterly.	2	1	1	1	02129	125 - 287         21         9         4         021           200 - 394, 301 - 431         22         3         9         4         021	135 135
Washington Street, B.P., Rox., W.R., Public way, from 1 Court Street and 1 State Street to the Boston and Dedham Boundary Line. Note; there is a portion of Washington Street, from Arborway at Morton Street to 1 Hyde						437 - 517, 438 - 524       22       10       9       4       021         521 - 605, 526 - 606A       22       7       9       4       021         608 - 724       22       4       9       4       021         637 - 733       22       13       9       4       021	135 135 135
Park Avenue at Tower Street. This portion was part of the original location of Washington Street, prior to its relocation in the "1980's", due to the construction of the						Washington Street, Chsn., Public way, from Austin Street at New Rutherford Avenue to 34 Harvard Street.211021	129
new Forest Hills M.B.T.A. Railroad Station. This portion of Washington Street, is still a public way.						Washington Street, Dor., Rox., Public way, from near 1239 Adams Street and 2297 Dorchester Avenue at Pierce Square to 480 Blue Hill Avenue.	
1 - 125, 2 - 192, 210 - 426 194 - 208	3 3	6 6	1 1	1 1	02108 02109	1 - 115, 2 - 98 14 3 4 3 021	
432 - 950, 443 - 949	3	8		1	02111	119 - 139         14         6         4         3         021           120 - 340, 143 - 183         14         4         4         3         021	
951 - 1129, 952 - 1130	3	8	2 2 2 2 2 2	1	02118	185 - 345 14 2 4 3 021	121
1134 - 1370, 1135 - 1429 1384 - 1526	3 8	7 1	2	1 1	02118 02118	346 - 450, 347 - 457         17         1         4         3         021           461 - 585, 462 - 518         17         3         4         7         021	
1433 - 1585	9	1	2	1	02118	461 - 585, 462 - 518         17         3         4         7         021           524 - 672         17         6         4         7         021	
1528 - 1788	8 9	2 2	2 7	1/10 10	02118 02118	587 - 607 17 5 4 7 021	124
1595 - 1747 1759 - 2031	9	$\frac{2}{3}$	7	10	02118	609 - 801         17         8         3         7         021           680 - 798         17         9         4         7         021	
1800 - 1998	8	3	7	10	02118	800 - 798 800 - 848 17 11 4 7 021	
2000 - 2030	8	3	7	10	02119	803 - 849 17 10 3 7 021	124
2037 - 2193 2038 - 2224	9 8	4 4	7 7	10 10	02119 02119	850 - 1022, 851 - 1041 17 4 3 7 021	
2030 - 2224 2201 - 2387, 2260 - 2380, 2397 - 2695,	0	т	,	10	02117	1028 - 1172, 1043 - 1089         17         13         3         7         021           1103 - 1181         17         14         3         7         021	
2600 - 2698	9	5	7	10	02119		127
2400 - 2584 2700 - 2816, 2709 - 2923	12 11	1 2	7 7	10 10	02119 02119	Washington Street, H.P., Public way, from 75 Neponset Avenue to Wakefield Avenue at	
2818 - 3044	11	$\frac{2}{3}$	7	10	02119	Needham Road. 18 17 5 8 021	136
2935 - 3123	11	4	6	2/10	02119	Washington Street Place, H.P., Public way,	
3050 - 3122	11 11	5 5	7 7	2 2	02119 02130	from 148 Washington Street to approximately	
3124 - 3248 3125 - 3159	11	4			02130	483 feet southeasterly. 18 17 5 8 021	136
3163 - 3349, 3252 - 3314	11	6	7	2	02130	Water Street, B.P., Public way, from 33 Broad	
3316 - 3490, 3355 - 3489 3492 - 3724, 3493 - 3651	11 11	7 8	7 6	2 2	02130 02130	Street to 268 Washington Street.3611021	109
3731 - 3799, 3742 - 3798	19	7	6	2	02130	Water Street, Dor., Public way, from 13	
3801 - 3931, 3802 - 3936	19	7	6	2	02131	Lawley Street to Taylor Street opposite Pope	100
3935 - 4143, 3940 - 4062 4070 - 4210	19 19	11 13	5 5	2 2	02131 02131	John Paul II Park. 16 10 3 7 021	122
4151 - 4379	20	2	5 5	2/6	02131	Waterloo Street, H.P., Public way, from near	
4228 - 4250	19	10	5	6	02131	131 Neponset Valley Parkway to 70 Readville Street. 18 20 5 8 021	136
4256 - 4550 4387 - 4635	18 20	10 9	5 5	6 6	02131 02131		150
4552 - 4700	18	11	5	6	02131	Waterlow Street, Dor., Public way, from 55Harvard Street to 85 Harvard Street.14243021	121
4645 - 4699	20	3	6	6	02131		121
4701 - 4995 4702 - 4772	20 18	3 11	6 5	6 6	02132 02132	Waterman Road, W.R., Public way, from near167 Bourne Street to 108 Neponset Avenue.191262021	121
4702 - 4772 4786 - 5200, 5001 - 5169, 5201 - 5341,	10	11	5	0	02132	-	131
5206 - 5342	20	15	6	6	02132	Waumbeck Street, Rox., Public way, from           131 Crawford Street to 517 Warren Street.           1 - 93         12         2         7         10         021           2 - 50         12         9         7         10         021	
						$\begin{array}{cccccccccccccccccccccccccccccccccccc$	
						Wave Avenue, Dor., Public way, from 361         Savin Hill Avenue to approximately 146 feet         northeasterly.       13 10 3 3 021	
							-

Waverly Road, W.R., Private way, from 9 Centre Lane to opposite 2383 Centre Street. 20 5 

Street	Wd	Prec	Dist	PWI	D Zip	Street	Wd	Prec	Dist	PWI	D Zip
Waverly Street, Bri., Public way, from 12 Leo M. Birmingham Parkway to 420 Western	22	~	0	4	02125	Webster Street, W.R., Private way, from 50 Moville Street to 223 Spring Street.	20	5	6	6	02132
Avenue. Waverly Street, Rox., Public way, from 139 Blue Hill Avenue to 270 Warren Street at	22	5	9	4	02135	*Wedgemere Road, W.R., Private way, from 2300 Centre Street to approximately 564 feet southeasterly.	20	5	6	6	02132
Copeland Street. *Way Street, H.P., Private way, from 14 Davison Street to 1172 River Street.	12 18	4	7 5	10 8	02119 02136	Wedgewood Road, W.R., Public way, from opposite 55 Buchanan Road to 123 Weld Street.	20	6	6	6	02131
Wayburn Road, W.R., Public way, from 32 Eastland Road to 68 Eastland Road.	10	7	6	2	02130	*Wedmore Street, Dor., Private way, from 265 Savin Hill Avenue to northeasterly.	13	10	3	3	02131
Wayland Street, Dor., Rox., Public way, from 13 Dacia Street to between 151 and 167						Weeks Avenue, W.R., Public way, from 33 Alpheus Road to opposite 15 Grew Hill Road.	18	22	5	8	02131
Magnolia Street. 1 - 77, 2 - 72 74 - 120, 81 - 121	13 13	4 1	7 7	3 3	02125 02125	Weitz Street, Bri., Public way, from 15 Bayard Street to 149 Franklin Street.	22	1	9	4	02134
*Waymount Street, Rox., Private way, from opposite 125 Parker Hill Avenue to Sachem Street at Iroquois Street.	10	4	7	10	02120	Weld Avenue, W.R., Public way, from 1979 Columbus Avenue to between 73 and 85 School Street.	11	5	7	2/10	02119
Wayne Street, Rox., Public way, from 545 Blue Hill Avenue to 92 Maple Street.	10	7	, 7	10	02120	Weld Street, W.R., Public way, from 265 Corey Street to near 184 Walter Street.					
Weaver Court, Rox., Public way, from Weaver Way to approximately 108 feet northerly.	12	2	, 7	10	02121	1 - 89, 18 - 90 2 - 16 99 - 327, 100 - 328 337 - 505, 338 - 534 511 - 651, 538 - 566, 604 - 650	20 20 20 20 20 20	1 4 6 19 20	5 5 6 6 6	6 6 6 6	02131 02131 02131 02132 02132
Weaver Way, Rox., from Academy Road to Ritchie Street between Marcella Street and Slayton Way. Public way, from Academy Road to						<ul> <li>570 - 598</li> <li>Weld Hill Street, W.R., Public way, from 36 Hyde Park Avenue to approximately 200 feet</li> </ul>	20	18	6	6	02132
approximately 143 feet east of Weaver Court. *Private way, from the end of the public way to Ritchie Street between Marcella Street and Slayton Way.	11	2	7	10	02119	southeast of Wachusett Street at Forest Hills Cemetery. Odd Even	19 11	7 8	6 6	2 2	02130 02130
Webb Park, S.B., Public way, from 531 East Sixth Street to approximately 123 feet	7	2	2	5	02127	Weldon Street, Rox., Public way, from 16 Holborn Street to opposite 26 Quincy Street.	12	6	7	10	02121
southerly. Webber Street, Rox., Public way, from 909 Albany Street to approximately 355 feet	7	2	2			Well Street, B.P., Public way, from Franklin Street between Broad Street and India Street to Wharf Street.	3	6	1	1	02110
northwesterly. Webley Street, Bri., Public way, from 26	8	4	7	1	02119	Welland Road, W.R., Public way, from 75 Sanborn Avenue to 146 Temple Street.	20	13	6	6	02132
Armington Street to approximately 256 feet southeasterly at the Stanley A. Ringer Playground. Odd	21	7	9	4	02134	Welles Avenue, Dor., Public way, from 1759 Dorchester Avenue to 670 Washington Street. 1 - 81	17	9	4	7	02124
Even	21	6	9	4	02134	2 - 74 82 - 168, 85 - 167	17 16	6 3	4 3	7 7	02124 02124
*Webster Avenue, E.B., Private way, from 349 Summer Street to 138 Webster Street.	1	1	1	9	02128	Wellesley Park, Dor., Public way, from 56 Melville Avenue to 280 Park Street.	17	3	4	7	02124
Webster Place, B.P., Private way, from 16 Fleet Street to northeasterly.	3	1	1	1	02113	<b>*Wellington Place,</b> Chsn., Private way, from 36 St. Martin Street to northwesterly.	2	7	1	1	02129
Webster Place, E.B., Private way, from 255 Webster Street to southeasterly.	1	1	1	9	02128	Wellington Street, B.P., Public way, from 559 Columbus Avenue to approximately 444 feet					
Webster Square, B.P. Note; see Daniel Webster Square.						northwesterly at the M.B.T.A. Railroad. Odd Even	4	4 2	7 7	1 1	02118 02118
Webster Square, H.P., at the junction of Central Street and Webster Street.	18	13	5	8	02136	Wellington Hill Footway, Dor., Public way, from 626 Walk Hill Street to 62 Wellington	,	-	,		02110
Webster Street, E.B., Public way, from 487 Sumner Street to approximately 90 feet northwest of 24 Orleans Street. 1 - 119, 2 - 124	1	3	1	9	02128	<ul> <li>Hill Street.</li> <li>Wellington Hill Street, Dor., Public way, from opposite 1292 Blue Hill Avenue to 663</li> </ul>	14	8	4	7	02126
123 - 295, 126 - 280 Webster Street, H.P., Public way, from 1172	1	1	1	9	02128	Morton Street. 1 - 19, 71 - 159, 118 - 160	14	14	4	7	02126
Hyde Park Avenue to 1117 River Street.	18	13	5	8	02136	2 - 116, 25 - 61 <b>*Wellsmere Park</b> , W.R., Private way, from 88 Wellsmere Park to pertocatedly	14	8	4	7	02126
						Wellsmere Road to northeasterly.	18	10	5	6	02131

Street	Wd	Prec	Dist	PW	D Zip	Street	Wd	Prec	Dist	PW	D Zip
Wellsmere Road, W.R., Public way, from 239 Kittredge Street to 188 Roslindale Avenue and 140 Walworth Street.						<b>*West Bellflower Street,</b> Dor., Private way, from 143 Boston Street to northwesterly.	7	8	2	3	02125
1 - 49, 2 - 50 53 - 115, 54 - 110	20 18	9 10	5 5	6 6	02131 02131	West Boundary Road, H.P., W.R., from 322 Turtle Pond Parkway to 4988 Washington Street.					
Wellsmere Terrace, W.R., Public way, from 66 Wellsmere Road to approximately 222 feet northeasterly.	18	10	5	6	02131	<b>Note;</b> this is a park road, under the care, control and custody of the D.C.R.	20	3	6	6	02132
Welton Road, W.R., Public way, from 500 La Grange Street to approximately 250 feet	•					West Boundary Road, W.R., Public way, from opposite 4975 Washington Street to approximately 3,500 feet southeasterly.	20	3	6	6	02132
southwesterly. *Wendell Place, S.B., Private way, from 69	20	13	6	6	02132	Westbourne Street, W.R., Public way, from opposite 353 Cornell Street to 732 West					
Preble Street to southeasterly. Wendell Street, B.P., Public way, from 76	7	6	2	5	02127	Roxbury Parkway. Odd Even	20 20	9 8	5 5	6 6	02131 02131
Batterymarch Street to 107 Broad Street. Wendeller Street, S.B., Public way, from 44	3	6	1	1	02110	Westbourne Terrace, Bri., Public way, from 185 Corey Road to the Boston and Brookline	20	0	U	Ū	02101
General William H. Devine Way to between 43 and 65 Preble Street.	7	6	2	5	02127	Boundary Line.	21	10	9	4	02146
Wendover Street, Dor., Public way, from 742 Dudley Street to 32 Humphreys Street.	7	10	7	3	02125	West Broadway, S.B., Public way, from between 100 and 150 Dorchester Avenue to between 81 and 100 Dorchester Street.	ſ		2	_	00107
Wenham Street, W.R., Public way, from 12 Walk Hill Street to 31 Weld Hill Street.	19	7	6	2	02130	1 - 223, 2 - 296 227 - 299 300 - 414, 301 - 415	6 6 6	1 2 3	2 2 2	5 5 5	02127 02127 02127
Wenlock Road, Dor., Public way, from 710 Gallivan Boulevard to 72 Minot Street.	16	9	3	7	02122	416 - 486, 417 - 479 Westbrook Street, E.B., from 863 Saratoga	6	4	2	5	02127
Wenonah Street, Rox., Public way, from 21 Elm Hill Avenue to opposite 21 Waumbeck Street.	12	9	7	10	02121	Street to southeasterly. Public way, from 863 Saratoga Street to 700 Bennington Street.					
Wensley Street, Rox., Public way, from 19 Bucknam Street to 69 Heath Street at General						*Private way, from 709 Bennington Street to southeasterly.	1 1	1/12/13	3-1	9	02128
Heath Square. 1 - 85, 2 - 50 54 - 80	10 10	5 6	8 6	10 10	02120 02120	West Brookline Street, B.P., Public way, from opposite 189 Warren Avenue to 11 Aguadilla Street and after an interval, from San Juan					
Wentworth Street, Dor., Public way, from 100 Norfolk Street to 2 Wentworth Terrace.	17	8	4	7	02124	Street to 1525 Washington Street. 49 - 147, 50 - 146 151 - 191	9 4	1 1	2 2	1 1	02118 02118
Wentworth Terrace, Dor., Public way, from 25 Dunbar Avenue to opposite 65 Wentworth Street.	17	8	4	7	02124	152 - 206, 193 - 205 West Canton Street, B.P., Public way, from 627 Tremont Street to approximately 460 feet	4	3	2	1	02118
Wesley Place, B.P., Public way, from 288 Hanover Street to approximately 122 feet northwesterly.	3	3	1	1	02113	northwest of 399 Columbus Avenue at the M.B.T.A. Railroad. 136 - 170, 137 - 205 172 - 206	4 4	1	2	1	02118 02118
Wesley Street, Chsn., Public way, from 2 Pearl Street to 41 Sullivan Street.	2	6	1	1	02129	207 - 245, 208 - 240	4	3 2	2 2	1 1	02118
Wesleyan Place, B.P., Private way, from 38 Bromfield Street to southwesterly.	3	6	1	1	02108	West Cedar Street, B.P., Public way, from opposite 326 Cambridge Street at Charles Circle to 57 Chestnut Street.					
Wessex Street, Dor., Public way, from 400 Gallivan Boulevard to 28 Weyanoke Street.	16	11	3	7	02124	1 - 3, 2 - 114 5 - 31 33 - 115	5 5 5	5 3 4	8 8 8	1 1 1	02108 02108 02114
West Street, B.P., Public way, from 147 Tremont Street to 509 Washington Street.	3	8	2	1	02111	Westchester Road, W.R., Public way, from 1091 Centre Street to approximately 348 feet	10	2	2	2	02120
West Street, Chsn., Public way, from Alford Street between Arlington Avenue and Main Street at Sullivan Square to Beacham Street near Main Street.	2	7	1	1	02129	northwest of Calvin Road. West Concord Street, B.P., Public way, from 708 Tremont Street to 1631 Washington Street.	19 9	2 2	2 7	2	02130 02118
West Street, H.P., Public way, from the Neponset River to 624 Poplar Street.	10	15	5	0	02126	Westcott Street, Dor., Public way, from 192 Talbot Avenue to 622 West Park Street.	14	2	4	3	02124
1 - 67, 2 - 14 18 - 158 75 - 151 161 - 411 162 - 420	18 18 18 18 18	15 13 14 22 12	5 5 5 5 5	8 8 8 8	02136 02136 02136 02136 02136	*Westcott Street South, Dor., Private way from 148 Bernard Street to opposite 202 Talbot Avenue.	14	2	4	3	02124

Street	Wd	Prec	Dist	PW	D Zip	Street	Wd	Prec	Dist	PWI	) Zip
*Westcott Terrace, Dor., Private way from 112 Bernard Street to 120 Westcott Street South.	14	2	4	3	02124	*Westgate Road, W.R., Private way, from opposite 42 Bryon Road within the Town of Newton to approximately 1,400 feet southeasterly.	20	20	6	6	02132
West Cottage Street, Dor., Rox., Public way, from opposite 133 Blue Hill Avenue to 553 Dudley Street. 1 - 57	8	5	7	3	02125	Westglow Street, Dor., Public way, from 612 Adams Street to approximately 98 feet northeast of 30 Frost Avenue.	16	7	3	7	02122
2 - 30 32 - 112 69 - 111	13 13 8	2 1 7	7 7 7	3 3 3	02125 02125 02125	West Haven Street, B.P., Private way, from Newland Street between Rutland Street and West Newton Street to the rear of 684	0	1	2	1	02110
West Dedham Street, B.P., Public way, from 608 Tremont Street to near 1421 Washington Street at Pelham Street.	9	1	2	1	02118	Tremont Street. *West Hill Place, B.P., Private way, from 160 Charles Street to between 22 and 30	9	1	2	1	02118
West Eagle Street, E.B., Public way, from 401 Border Street to 220 Brooks Street.	1	8	1	9	02128	Embankment Road. West Howell Street, Dor., Public way, from	5	5	8	1	02114
West Eighth Street, S.B., Public way, from 239 Dorchester Street to approximately 252 feet northwest of 120 D Street.						123 Boston Street to approximately 351 feet northwesterly.	7	8	2	3	02125
77 - 99, 78 - 198 103 - 223, 200 - 222	6 7	2 5	2 2	5 5	02127 02127	Westinghouse Plaza, H.P., Private way, from 58 Neponset Valley Parkway to Readville Street.	18	20	5	8	02136
<ul><li>Westerly Street, Rox., Public way, from 347 Centre Street to opposite 23 Sunnyside Street.</li><li>Western Avenue, Bri., Public way, from the</li></ul>	10	9	6	2	02130	Westland Avenue, Rox., Public way, from 86 Hemenway Street to near 301 Massachusetts Avenue at St. Stephen Street.	4	7	8	10	02115
Boston and Cambridge Boundary Line to Arsenal Street at the Boston and Watertown Boundary Line. <b>Note;</b> the portion of Western Avenue and Arsenal Street Bridge, between the Boston						Westland Entrance, Rox., from opposite 59 Fenway to opposite 86 Hemenway Street at Westland Avenue. Note; this is a park road, under the care, control and custody of the Boston Parks and					
and Watertown Boundary Line, is under the care, control and custody of the D.C.R. 1 - 305, 2 - 222 224 - 372	22 22	1 2	9 9	4 4	02134 02134	Recreation Department. *West Main Street, W.R., Private way, from	4	7	8	10	02115
224 - 572 307 - 561, 380 - 538 544 - 562	22 22 22	5 12	9 9 9	4 4 4	02134 02135 02135	opposite 520 Harvard Street to Morton Street between American Legion Highway and Harvard Street.	14	9	4	7	02124
West Fifth Street, S.B., Public way, from 220 Dorchester Avenue to 50 B Street and after an interval, from 201 D Street to 147 Dorchester						West Milton Place, H.P., Private way, from 52 West Milton Street to northeasterly.	18	20	5	8	02136
Street. 1 - 49, 2 - 50, 165 - 205 160 - 254, 209 - 253 256 - 298, 257 - 295	6 6 7	1 3 4	2 2 2	5 5 5	02127 02127 02127	West Milton Street, H.P., Public way, from Sprague Street near 59 Milton Street and 174 Readville street to the Boston and Dedham Boundary Line.	18	20	5	8	02136
West First Street, S.B., Public way, from A Street between Richards Street and West Second Street to the South Boston Haul Road and after an interval, from B Street to 7						Westminster Avenue, Rox., Public way, from between and opposite 310 and 340 Walnut Avenue to 3012 Washington Street.	11	3	7	10	02119
Dorchester Street. 1 - 299, 2 - 296 304 - 424, 305 - 423	6 6	1 4	2 2	5 5	02127 02127	Westminster Street, H.P., Public way, from between 85 and 91 Providence Street to 219 Wood Avenue. 1 - 73, 2 - 78	18	14	5	8	02136
Westford Place, Bri., Private way, from 23 Westford Street to southwesterly.	22	2	9	4	02134	77 - 181 82 - 172	18 18	15 8	5 5	8 8	02136 02136
Westford Street, Bri., Public way, from opposite 9 Raymond Street to 32 Raymond Street.	22	2	9	4	02134	Westminster Street, Rox., Public way, from 2 Greenwich Street to 60 Hammond Street.	9	3	7	10	02120
West Fourth Street, B.P., S.B., Public way, from Albany Street between Frontage Road	22	2	)	т	02134	Westminster Terrace, Bri., Private way, from 50 Chestnut Hill Avenue to northeasterly.	22	3	9	4	02135
and the Broadway Bridge to B Street between Gold Street and Silver Street and after an interval, from 221 D Street to 119 Dorchester Street.						<ul> <li>*Westminster Terrace, Rox., Private way, from 19 Westminster Avenue to southwesterly.</li> <li>*Westmoor Circle, W.R., Private way, from</li> </ul>	11	3	7	10	02119
1 - 177, 2 - 178 308 - 402, 309 - 403 409 - 461	6 6 7	1 3 4	2 2 2	5 5 5	02127 02127 02127	105 Westmoor Circle, W.K., Private way, from 105 Westmoor Road to approximately 100 feet northwesterly.	20	3	6	6	02132
410 - 462 From Albany Street to Dorchester Avenue.	6 8	4	2 2 2	5 5	02127 02127 02118	*Westmoor Road, W.R., Private way, from 60 Running Brook Road to 22 Willers Street.	20	3	6	6	02132
Avenue.	0	1	2	5	02110						

Street	Wd	Prec	Dist	PW	D Zip	Street	Wd	Prec	Dist	PW	D Zip
*Westmoor Terrace, W.R., Private way, from 95 Westmoor Road to approximately 340 feet northwesterly.	20	3	6	6	02132	West Seventh Street, S.B., Public way, from 284 Dorchester Avenue at B Street to 197 Dorchester Street. 1 - 47, 2 - 48	6	1	2	5	02127
Westmore Road, Dor., Public way, from 92 Deering Road to opposite 132 Hazleton Street.	14	0	4	(	02126	51 - 191, 52 - 146 150 - 192 195 - 229, 196 - 230	6 6 7	2 3 5	2 2 2	5 5 5	02127 02127 02127
1 - 89, 40 - 90 2 - 38	14 14	8 14	4 4	6 7	02126 02126	West Sixth Street, S.B., Public way, from 250 Dorchester Avenue to 30 B Street and after an					
Westmoreland Street, Dor., Public way, from 707 Adams Street to 9 Fairfax Street.	16	8	3	7	02124	<ul><li>interval, from 167 D Street to 169 Dorchester Street.</li><li>Note; a portion of West Sixth Street, between</li></ul>					
Westmount Avenue, W.R., Public way, from 31 Dent Street to 42 Mt. Vernon Street. 1 - 51 2 - 40, 53	20 20	12 13	6 6	6 6	02132 02132	30 B Street and 250 Dorchester Avenue, is inaccessible as a public way. 1 - 27, 2 - 26	6	1	2	5	02127
West Newton Street, B.P., Public way, from 120 Huntington Avenue to Washington Street between Rutland Street and West Brookline Street.						132 - 180, 133 - 179 183 - 225, 184 - 226 229 - 263 230 - 264	6 6 7 7	2 3 5 4	2 2 2 2	5 5 5 5	02127 02127 02127 02127
35 - 111, 36 - 110 113 - 223, 116 - 168 114, 170 - 226 230 - 284, 231 - 251	9 4 4 4	1 3 4 5	2 2 7 7	1 1 1	02118 02118 02118 02118 02118	West Sorrento Street, Bri., from 31 Hopedale Street to southeasterly and from 30 Hopedale Street to northwest of 40 Eatonia Street. Public way, from 30 Hopedale Street to 40 Eatonia Street.					
255 - 281 West Ninth Street, S.B., Public way, from 101 D Street to 261 Dorchester Street.	4 7	2 5	2 2	1 5	02118 02127	*Private way, from 31 Hopedale Street to southeasterly and from 40 Eatonia Street to northwesterly.	22	1	9	4	02134
<b>*Weston Street,</b> H.P., Private way, from Acton Street to opposite 15 Upton Street.	18	19	5	8	02136	West Springfield Street, B.P., Public way, from 560 Columbus Avenue to 1721 Washington Street.					
Westover Street, W.R., Public way, from 50 Farmington Road to 583 Weld Street.	20	20	6	6	02132	67 - 175, 68 - 224 185 - 225	9 4	2 4	7 7	1 1	02118 02118
West Park Street, Dor., Public way, from 66 Bernard Street to Standish Street at the M.B.T.A. Railroad.	14	2	4	3	02124	West Third Street, S.B., Public way, from 51 and 66 Dorchester Street to 49 West Second Street.					
West Roxbury Parkway, W.R., from 4635 Washington Street to the Boston and Brookline Boundary Line. Note; this is a park road, under the care,						1 - 191, 2 - 174A 176 - 276, 193 - 301 280 - 352, 303 - 367	6 6 6	1 3 4	2 2 2	5 5 5	02127 02127 02127
control and custody of the D.C.R. 240 - 434 243 - 475	20 20 20	6 19	6 6	6 6	02132 02132	West Tremlett Street, Dor., Public way, from 487 Washington Street to 125 Whitfield Street.	17	3	4	7	02124
436 - 566, 477 - 615 568 - 730 617 - 651 655 - 771 732 - 884	20 20 20 20 20	7 8 11 10 9	6 5 6 5	6 6 6 6	02132 02131 02131 02131 02131	Westview Street, Dor., Public way, from Stratton Street at Blue Hill Avenue to approximately 1,924 feet easterly. 1 - 25, 60 - 240 2 - 26	14 14	10 2	4	7 7	02124 02124
West Rutland Square, B.P., Public way, from 495 Columbus Avenue to approximately 454 feet northwesterly at the M.B.T.A. Railroad.	4	4	7	1	02118	Westville Street, Dor., Public way, from 29 Bowdoin Street to 12 Corwin Street. 1 - 129, 2 - 128	15	5	4	3	02124
West School Street, Chsn., Public way, from 232 Main Street to New Rutherford Avenue between Austin Street and Essex Street.	2	1	1	1	02129	131 - 263 132 - 230 242 - 264	15 15 15	8 5 9	3 4 3	3 3 3	02122 02122 02122
West Second Street, S.B., Public way, from Dorchester Avenue between Gillette Park and West Broadway to 25 Dorchester Street.						Westville Terrace, Dor., Public way, from 74 Westville Street to approximately 197 feet northwesterly.	15	5	4	3	02124
1 - 249, 2 - 304 257 - 305 310 - 450, 311 - 463	6 6 6	1 3 4	2 2 2	5 5 5	02127 02127 02127	West Walnut Park, Rox., Public way, from between 120 and 153 Amory Street to 3037 Washington Street.	11	4	6	10	02119
West Selden Street, Dor., Public way, from opposite 31 Crossman Street to 915 Morton Street.						Westwind Road, Dor., Private way, from North Point Drive to South Point Drive.	13	3	3	3	02125
Odd Even	18 18	2 1	4 4	7 7	02126 02126	*Westwood Street, Dor., Private way, from Wilrose Street to southwesterly.	14	1	4	3	02121
West Service Road, S.B., Public way, from Boston Wharf Road to the South Boston Haul Road.	6	6	1	5	02210	Weyanoke Street, Dor., Public way, from opposite 62 Carruth Street to Wessex Street.	16	11	3	7	02124

Street	Wd	Prec	Dist	PW	D Zip	Street	Wd	Prec	Dist	PW	D Zip
Weybosset Street, Dor., H.P., Public way, from 621 Cummins Highway and near 204						Whiting Street, Rox., Public way, from 202A Warren Street to 59 Winthrop Street.	12	1	7	10	02119
Greenfield Road to opposite 50 Mariposa Street. Weymouth Avenue, W.R., from 5011	18	6	5	8	02126	Whitman Street, Dor., Public way, from 138 Norfolk Street to approximately 792 feet southeasterly.	17	8	4	7	02124
Washington Street to Cowan Avenue. Public way, from 5011 Washington Street to approximately 410 feet northwesterly.						Whitridge Street, Dor., Public way, from 33 Hill Top Street to 175 Milton Street.	16	12	3	, 7	02124
*Private way, from the end of the public way to Cowan Avenue.	20	3	6	6	02132	Whittemore Street, W.R., Public way, from opposite 12 Crest Street to 71 Montview	20	10	C	C	02122
Wharf Street, B.P., Public way, from 102 Broad Street to Well Street.	3	6	1	1	02110	Street. Whittemore Terrace, Dor., Public way, from 43 Hancock Street to approximately 211 feet	20	12	6	6	02132
Wharton Court, H.P., Public way, from 40 Dietz Road to approximately 180 feet easterly.	18	19	5	8	02136	<ul><li>Whitten Street, Dor., Public way, from 447</li></ul>	15	1	3	3	02125
Wheatland Avenue, Dor., from 505 Washington Street to southwesterly at the M.B.T.A. Railroad.						Adams Street to 1686 Dorchester Avenue. 3 - 71, 6 - 50 58 - 74	16 16	4 5	3 3	7 7	02122 02122
Public way, from 505 Washington Street to opposite 289 Norwell Street. *Private way, from 289 Norwell Street to						Whittier Place, B.P., Private way, from Martha Road between Amy Court and Charles Street to southwesterly.	3	5	8	1	02114
southwesterly at the M.B.T.A. Railroad. 1 - 117, 2 - 62 66 - 116	17 17	3 5	4 4	7 7	02124 02124	Whittier Street, Rox., Public way, from Cabot Street to 1176 Tremont Street.	9	4	7	10	02120
Wheatley Way, Rox., Public way, from 99 Eustis Street to 130 Zeigler Street.	8	4	7	10	02119	Whittlers Alley, B.P., Private way, from 266 Commercial Street to northwesterly.	3	1	1	1	02113
<b>*Wheelock Avenue,</b> Dor., Private way, from 13 Hancock Street to southwesterly.	13	5	7	3	02125	Wichita Terrace, Dor., Public way, from 19A River Street to approximately 257 feet northwesterly.	17	14	3	7	02126
<b>*Whipple Avenue,</b> W.R., Private way, from Brookway Road to 4024 Washington Street.	19	11	5	6	02131	Widett Circle, Rox., Public way, from Frontage Road at the Southeast Expressway	17	14	5	/	02120
<b>*Whipple Street,</b> Rox., Private way, from 120 Norway Street to southwesterly.	4	6	8	10	02115	opposite South Bay Avenue to Frontage Road at the Southeast Expressway opposite South	8	1/2	2	5	02118
Whitby Street, E.B., from 70 Ashley Street to 8 Ford Street. Public way, from 8 Ford Street to						Bay Avenue. <b>Wiget Street,</b> B.P., Public way, from near 7 North Margin Street to 90 Salem Street.	° 3	4	2	1	02113
approximately 440 feet northwesterly. *Private way, from the end of the public way to 70 Ashley Street.	1	13	1	9	02128	Wiggin Street, B.P., Public way, from 31 North Bennet Street to 40 Tileston Street.	3	2	1	1	02113
Whitby Terrace, Dor., Public way, from 65 Pleasant Street to approximately 286 feet southwesterly.	13	9	3	3	02125	<b>Wigglesworth Street,</b> Rox., Public way, from 660 Huntington Avenue to 1605 Tremont Street.					
Whitcomb Avenue, W.R., Public way, from near 1125 Centre Street between Allandale	15	,	5	5	02123	1 - 49 2 - 24 26 - 34	$\begin{array}{c} 10\\ 10\\ 4 \end{array}$	2 3 10	8 8 8	10 10 10	02120 02120 02120
Street and Westchester Road to 66 Malcolm Road.	19	2	6	6	02130	*Wilbert Circle, W.R., Private way, from 37 Lorne Street to 29 Wilbert Road.	4	9	o 4	7	02120
White Street, E.B., Public way, from 401 Border Street to near 196 Trenton Street. 1 - 95, 2 - 92	1	8	1	9	02128	*Wilbert Road, W.R., Private way, from 156 American Legion Highway to approximately					
94 - 118 *White Street Place, E.B., Private way, from	1	9	1	9	02128	720 feet southeasterly. *Wilbert Road, W.R., Private way, from 301	14	9	4	7	02124
<ul><li>38 White Street to northerly.</li><li>White Oak Road, W.R., Public way, from 126 Wren Street to 142 Wren Street.</li></ul>	1 20	8	1	9	02128 02132	Harvard Street to approximately 580 feet northwesterly. *Wilbur Court, E.B., Private way, from 319	14	9	4	7	02124
Whitfield Street, Dor., Public way, from 29 Norfolk Street to 552 Park Street.	20	4	0	0	02132	Sumner Street, Dor., Public way, from 7	1	3	1	9	02128
1 - 25, 2 - 98 29 - 147, 112 - 158	17 17	5 3	4 4	7 7	02124 02124	Wilcock Street, Dor., Public way, Itolii 7         Cushing Avenue to 4 Upham Avenue.         Wilcock Street, Dor., Public way, from 1107	13	5	7	3	02125
Whitford Street, W.R., Public way, from 106 Kittredge Street to 385 Poplar Street.	10	10	5	6	02121	Blue Hill Avenue to near 636 Morton Street. Wilcox Road, Dor., Public way, from 54	14	11	4	7	02124
1 - 21, 2 - 22 25 - 139, 26 - 136	18 18	10 9	5 5	6 6	02131 02131	<ul> <li>Wilcutt Road, Dor., Private way, from 63</li> </ul>	16	8	3	7	02124
						Rosseter Street to southwesterly.	14	4	4	3	02121

Wilder Street, Dor., Private way from between 74 and 94 Geneva Avenue to 34 Oldfields Road.1434302121Wildwood Street, Dor., from 40 Woolson Street to northeast of 31 Middleton Street. Public way, from 40 Woolson Street to opposite 31 Middleton Street. Private way, from 31 Middleton Street to northeasterly. $1 - 3, 2 - 4$ $6 - 64, 7 - 53$ 14134702124Williams Street, W.R., Public way, from Call Williams Street, W.R., Public way, from Call14134702124	<ul> <li>8 02136</li> <li>8 02136</li> <li>8 02136</li> <li>8 02136</li> <li>10 02119</li> <li>2 02130</li> </ul>
Wildwood Street, Dor., from 40 Woolson $9-55$ $18$ $18$ $5$ Street to northeast of 31 Middleton Street. $9-55$ $18$ $17$ $5$ Public way, from 40 Woolson Street to opposite 31 Middleton Street. $18$ $16$ $5$ *Private way, from 31 Middleton Street to northeasterly. $1-3, 2-4$ $14$ $13$ $4$ $7$ $02124$ Williams Street, Rox., Public way, from 720 Shawmut Avenue to 2115 Washington Street. $9$ $4$ $7$	<ul> <li>8 02136</li> <li>8 02136</li> <li>8 02136</li> <li>10 02119</li> <li>2 02130</li> </ul>
* Private way, from 31 Middleton Street to northeasterly. 1 - 3, 2 - 4 14 13 4 7 02124 Williams Street, Rox., Public way, from 720 Shawmut Avenue to 2115 Washington Street. 9 4 7	2 02130
55 - 93, 66 - 941454702126Street, opposite 142 Carolina Street and Everett Street to 265 Forest Hills Street.Wilkes Passage, B.P., Public way, from11106	
opposite 32 Bradford Street to opposite 1264       2 - 8       19       6         Washington Street.       12 - 202       11       7       6         Note; this passage, runs parallel with Peters       13 - 167       11       8       6	2 02130 2 02130 2 02130
Park.       3       7       2       1       02118         *Wilkins Place, W.R., Private way, from 32       3       7       2       1       02118	
Sycamore Street to northerly.19105302131Neponset River Bridge.Wilkinson Park, Dor., Public way, from 56Note: this boulevard, is under the care, control and custody of the D.C.R.	
southeasterly.       15       4       3       02122       204 - 552, 205 - 553       13       10       3         Willers Street.       WR       Public way from near       620 - 780, 621 - 781       16       2       3	3 02125 3 02125 7 02122
102 Edgemere Road to approximately 20 feet southeast of Fensmere Road.       20       3       6       02132       784 - 848, 785 - 849       16       5       3         102 Edgemere Road to approximately 20 feet       20       3       6       02132       856 - 1176, 857 - 1177       16       10       3	7 02122 7 02122
*Willet Street, W.R., Private way, from Eagle Street to 4935 Washington Street.20 10 6 6 02132Willis Street, Dor., Public way, from 11 Pleasant Street to 36 Summer Street. 1 - 15, 2 - 5013 6 3 0 00000000000000000000000000000000000	3 02125
William C. Kelly Square, E.B., at the junction of Bennington Street, Border Street, Liverpool Street, Meridian Street and Saratoga Street.19-49792Williston Road, Bri., Public way, from opposite 94 Corey Road to the Boston and	3 02125
1 - 9, 14 - 16, 66 - 68 $1 - 6 - 1 - 9 - 02128$ Brookline Boundary Line. $21 - 12 - 9$ $20 - 34, 21 - 35$ $1 - 4 - 1 - 9 - 02128$ $*$ Willoughby Place, Rox., Private way, from	4 02146
William Cardinal O'Connell Way, B.P., Public way, from 51 Blossom Street to 20opposite 14 Blanchard Street to northwesterly.Street to 9 5 7	10 02119
William E. Mullins Way, B.P., Public way, from 321 Harrison Avenue to WashingtonGlenmont Road to 21 Rogers Park Avenue. 1 - 47, 24 - 4622 8 9 2 - 16	4 02135 4 02135
Street between Herald Street and Traveler       3       8       2       102118       22       9       9         Street.       3       8       2       1       02118       Willow Avenue, H.P., Public way, from 923         William F. McClellan Highway, E.B., from       18       14       5	
the East Boston Expressway at 398 Bennington Street to the Boston and Revere Boundary Line. Willow Court, Dor., Public way, from Allstate Road near Massachusetts Avenue to near 59 Enterprise Street 7, 8, 2,	3 02125
Note: this highway, is under the care, control and custody of the M.D.O.T. $1 - 21, 2 - 22$ 110190212823 - 275, 24 - 3061111902128	1 02108
23 - 275, 24 - 306       1       11       1       9       02128         279 - 381, 310 - 412       1       13       1       9       02128         383 - 483, 414 - 514       1       14       1       9       02128         Willow Street, W.R., from 32 Farmington Road to approximately 358 feet southeast of 1780 Centre Street.	
William J. Day Boulevard, Dor., S.B., from Castle Island to Kosciuszko Circle.Public way, from 32 Farmington Road to 1785 Centre Street.Note; this is a park road, under the care, control and custody of the D.C.R.6/7 1/9 2 3 02125Public way, from 1780 Centre Street to approximately 358 feet southeasterly.	6 02122
William Jackson Avenue, Bri., Public way, from 112 Academy Hill Road to 81 Chestnut Hill Avenue.         1 - 123, 2 - 168 127 - 271, 176 - 280         20         18         6           Willow Terrace, W.R., Public way, from 128         Willow Terrace, W.R., Public way, from 128         18         10	6 02132 6 02132
Odd         21         13         9         4         02135         Willow Street to approximately 240 feet southwesterly.         20         18         6	6 02132
Willowdean Avenue, W.R., Public way, from 8 Parklawn Road to 360 Veterans of Foreign Wars Parkway.20196	6 02132

Street	Wd	Prec	Dist	PWI	D Zip	Street	Wd	Prec	Dist	PW	D Zip
Willow Pond Road, W.R., from opposite 220 Jamaicaway to the Boston and Brookline						Windermere Road, Dor., Public way, from 102 Cushing Avenue to 107 Stoughton Street.	13	6	3	3	02125
Boundary Line. <b>Note;</b> this is a park road, under the care, control and custody of the D.C.R.						Windham Road, H.P., W.R., Public way, from 260 Austin Street to 85 Dale Street.	18	22	5	8	02136
Northeasterly side. Southwesterly side.	10 10	8 9	8 6	2 2	02132 02132	Windom Street, Bri., Public way, from 159 Cambridge Street to approximately 95 feet northwest of 60 Hopedale Street.	22	1	9	4	02134
Willowwood Street, Dor., Public way, from 355 Norfolk Street to 166 Woodrow Avenue. 1 - 31	14	12	4	7	02124	Windsor Street, Rox., Public way, from 675 Shawmut Avenue between Hammond Street	22	1	,	-	02154
2 - 104, 35 - 105 Wilmington Avenue, Dor., Public way, from	14	13	4	7	02124	and Melnea Cass Boulevard to near 46 Warwick Street.	9	3	7	1	02120
14 Gallivan Boulevard to opposite 18 Ogden Street.						Winfield Street, S.B., Public way, from 460 East Eighth Street to 431 East Seventh Street.	7	3	2	5	02127
1 - 103, 2 - 96 100 - 174, 111 - 183	17 17	12 4	3 3	7 7	02124 02124	*Wingate Road, H.P., Private way, from 224 Neponset Valley Parkway to approximately	10	•	-	0	00106
Wilmore Street, Dor., Public way, from 1326 Blue Hill Avenue to 569 Norfolk Street.	18	2	4	7	02126	314 feet northeasterly. Winship Place, Bri., Private way, from 32	18	20	5	8	02136
*Wilmot Street, W.R., Private way, from near 917 American Legion Highway to 50 Navarre						Winship Street to southeasterly. Winship Street, Bri., Public way, from 66	22	3	9	4	02135
Street. Wilna Court, W.R., Public way, from 72	18	8	5	2	02136	Chestnut Hill Avenue to 288 Washington Street.					
Willow Street to approximately 193 feet southwesterly.	20	18	6	6	02132	1 - 59, 2 - 58 60 - 64, 61 - 63	22 21	3 13	9 9	4 4	02135 02135
Wilrose Street, Dor., Public way, from 17 Puritan Avenue to approximately 80 feet northwest of Westwood Street at the M.B.T.A. Railroad.						Winslow Street, H.P., from 1421 River Street to northwest of 145 Child Street. Public way, from 1421 River Street to 144 Child Street.					
Odd Even	14 15	1 1	4 3	3 3	02121 02121	Private way, from 145 Child Street to northwesterly.	18	12	5	8	02136
Wilson Park, Bri., Public way, from 1686 Commonwealth Avenue to 1688 Commonwealth Avenue.	21	12	9	4	02135	Winslow Street, Rox., Public way, from between 194 and 208 Dudley Street to opposite 80 Zeigler Street.	8	4	7	10	02119
Wilson Square, Bri. Note; see George A. Wilson Square.						Winslow Square, Rox. Note; see Commodore Winslow Square.					
<b>*Wilson Street,</b> W.R., Private way, from Austin Street to between 50 and 56 Lorne Street.	14	9	4	7	02124	Winston Road, Dor., Public way, from 138 Lucerne Street to between and opposite 20 and 50 Willowwood Street.	14	10	4	7	00104
Wilton Street, Bri., Public way, from 40 Braintree Street to 391 Cambridge Street.	22	2	9	4	02134	Odd Even	14 14	12 13	4 4	7 7	02124 02124
Wilton Street, H.P., Public way, from 1448 Hyde Park Avenue to approximately 452 feet		-	-	·	02101	*Winter Place, B.P., Private way, from 24 Winter Street to southwesterly.	3	8	2	1	02108
southeasterly at the Neponset River Reservation.	18	18	5	8	02136	Winter Street, B.P., Public way, from 129 Tremont Street to 435 Washington Street. Odd	3	6	1	1	02108
*Wilton Terrace, Bri., Private way, from Wilton Street at 40 Braintree Street to southwesterly.	22	2	9	4	02134	Even Winter Street, Dor., Public way, from 34	3	8	2	1	02108
Wiltshire Road, Bri., Public way, from 145	22	2	,		02154	Adams Street to 409 Bowdoin Street. Winter Street, H.P., Public way, from 9	15	4	3	3	02122
Chestnut Hill Avenue to 172 Foster Street. <b>Note;</b> the portion of Wiltshire Road, from 172 Foster Street to a point approximately 100 feet northwest of 3 Portina Road, is	22	0	0	4	02125	Glenwood Avenue to Reservation Road between Hyde Park Avenue and the Neponset River.	18	18	5	8	02136
unconstructed, but is, part of the public way. Winborough Street, H.P., Public way, from	22	9	9	4	02135	Winthrop Lane, B.P., Public way, from 80 Arch Street to 20 Winthrop Square at Devonshire Street and Otis Street.	3	6	1	1	02110
<ul><li>105 Taunton Avenue to 23 Tileston Street.</li><li>Winchester Street, B.P., Public way, from between 108 and 122 Arlington Street to</li></ul>	18	5	5	8	02126	Winthrop Square, B.P., at the junction of Devonshire Street, Otis Street and Winthrop		U	1		
between 79 and 95 Broadway.	5	1	2	1	02116	Lane. Winthrop Street, Chsn., Public way, from 55	3	6	1	1	02110
<b>Winchester Terrace,</b> W.R., Public way, from 29 Westchester Road to approximately 290 feet northeasterly.	19	2	6	2	02130	Main Street to 1 and 50 Monument Square. 1 - 37, 2 - 14 18 - 74, 59 - 69	2 2	1 3	1 1	1 1	02129 02129

Street	Wd	Prec	Dist	PWI	) Zip	Street	Wd	Prec	Dist	PW	D Zip
Winthrop Street, Dor., Rox., Public way, from between and opposite 14 and 28 Brook Avenue to 108 Warren Street.						Woodbine Street, Rox., Public way, from 183 Blue Hill Avenue to 324 Warren Street.	2	4	7	10	02119
1 - 69, 2 - 24 40 - 70	12 8	1 4	7 7	10 10	02119 02119	Woodbole Avenue, Dor., Public way, from 112 Standard Street to near 17 Woodgate Street.	18	1	4	7	02126
72 - 158, 73 - 159 169 - 193, 170 - 194	8 8	7 5		3/10 3/10	02119 02119	Woodbourne Road, W.R., Public way, from 12 Eastland Road to 30 Eastland Road.	19	7	6	2	02130
Winthrop Street, E.B., Public way, from 34 Maverick Square to opposite 32 Paris Street.	1	3	1	9	02128	Woodbrier Road, W.R., Public way, from 2284 Centre Street to approximately 592 feet	•	_	ŕ	ć	
Winthrop Street, H.P., Public way, from 14 Central Avenue to approximately 200 feet southwesterly and after an interval, from Harvard Avenue to approximately 100 feet southwesterly. Odd Even	18 18	13 18	5 5	8	02136 02136	southeasterly. <b>Woodcliff Street,</b> Dor., Rox., Public way, from 244 Blue Hill Avenue to approximately 214 feet southeast of 130 Howard Avenue. 1 - 71, 2 - 56 58 - 78	20 13 13	5 1 4	6 7 7	6 3 3	02132 02125 02125
Winton Street, W.R., Public way, from 485 Beech Street to approximately 639 feet						Wooddale Avenue, Dor., Public way, from 128 Delhi Street to 159 West Selden Street.	18	2	4	7	02126
southwesterly.	18	11	5	6	02131	Woodfield Street, Dor., Public way, from 598 Gallivan Boulevard to 122 Minot Street.	16	9	3	7	02122
Wirt Street, Bri., Public way, from opposite 29 Henshaw Street to 307 Washington Street.	22	3	9	4	02135	Woodford Street, Dor., Public way, from opposite 14 Magnolia Street to 25 Magnolia					
Wise Street, Rox., Public way, from 278 Centre Street to Roys Street.	10	7	6	10	02130	Street.	13	2	7	3	02125
Wistar Place, Chsn., Private way, from 42 Elm Street to northwesterly.	2	5	1	1	02129	Woodgate Street, Dor., Public way, from 1033 Morton Street to 107 Standard Street.	18	1	4	7	02126
Withington Street, Dor., Public way, from 44 Norfolk Street to 29 Torrey Street.	17	8	4	7	02124	Woodglen Road, H.P., Public way, from 225 Garfield Avenue to 118 Washington Street.	18	17	5	8	02136
<b>Wolcott Court,</b> H.P., Public way, from 1800 Hyde Park Avenue and 200 Neponset Valley Parkway at Wolcott Square to approximately 126 feet northeast of 8 Wolcott Street.	18	20	5	8	02136	Woodhaven Street, Dor., Public way, from 1505 Blue Hill Avenue to Cummins Highway between Brockton Street and Regis Road. 1 - 75	18	3	5	7 7	02126
Wolcott Square, H.P., at the junction of Hyde	10	20	U	Ũ	02100	2 - 126, 79 - 123 *Woodland Place, H.P., Private way, from 65	18	21	5		02126
Park Avenue, Neponset Valley Parkway, Prescott Street and Wolcott Square.	18	20	5	8	02136	Maple Street to southwesterly. Woodland Road, W.R., Public way, from 39	18	18	5	8	02136
Wolcott Street, Dor., Public way, from 39 Columbia Road to between 73 and 76 Erie Street.	14	6	4	3	02121	Moss Hill Road to opposite 345 Pond Street. Woodlawn Street, W.R., Public way, from 16	19	2	6	2	02130
Wolcott Street, H.P., from 12 Wolcott Court to southeasterly. Public way, from 12 Wolcott Court to approximately 423 feet southeasterly. Private way, from the end of the public way to southeasterly.	18	20	5	8	02136	<ul> <li>Hyde Park Avenue to approximately 1,067 feet southeasterly at the Forest Hills Cemetery.</li> <li>Woodledge Street, Dor., Public way, from 19 Cunningham Street to approximately 237 feet northerly.</li> </ul>	11	8	6	2	02130
Wolfe Street, W.R., Public way, from 177						Odd Even	13 13	1 4	7 7	3 3	02125 02125
Dent Street to 614 La Grange Street. <b>Wollaston Terrace,</b> Dor., Public way, from 33 Jones Avenue to 112 Woodrow Avenue. Odd Even	20 14 14	12 13 10	6 4 4	6 7 7	02132 02124 02124	Woodley Avenue, W.R., from 76 De Soto Road to 5016 Washington Street. Public way, from 5016 Washington Street to approximately 430 feet southeasterly.					
Wood Avenue, Dor., H.P., Public way, from 531 Cummins Highwy to 853 River Street.						*Private way, from the end of the public way to 76 De Soto Road.	20	3	6	6	02132
1 - 111, 2 - 122 115 - 135	18 18	6 8	5 5	8 8	02126 02126	Woodman Street, W.R., Public way, from 28 Custer Street to opposite 24 Jamaica Street.	11	9	6	2	02130
124 - 330 137 - 221 227 - 329	18 18 18	6 8 15	5 5 5	8 8 8	02136 02136 02136	Woodmere Street, Dor., Public way, from 999 Morton Street to 31 Woodbole Avenue.	18	1	4	7	02126
Wood Street, Chsn., Public way, from 58 High Street to between 169 and 185 Main Street.	2	1	1	1	02129	<b>Woodmont Street,</b> Bri., Public way, from 35 Brooks Street to approximately 450 feet northwesterly.	22	11	9	4	02135
Woodard Road, W.R., Public way, from between and opposite 55 and 71 Emmonsdale Road to 727 West Roxbury Parkway. 1 - 47, 2 - 126 53 - 125	20 20	10 14	6 6	6 6	02132 02132	Woodrow Avenue, Dor., Public way, from 1132 Blue Hill Avenue to 129 Norfolk Street at New England Avenue. 1 - 23 2 - 18	17 17	5 7	4 4	7 7	02124 02124

Street	Wd	Prec	Dist	PW	D Zip	Street	Wd	Prec	Dist	PWI	) Zip
20 - 112, 25 - 157 118 - 166 163 - 255, 170 - 262	14 14 14	10 13 12	4 4 4	7 7 7	02124 02124 02124	<b>Note;</b> this avenue, is under the care, control and custody of the M.P.A. <b>Note;</b> this avenue, was formerly called Viaduct.	6	1	2	5	02110
<b>Woodruff Way</b> , Dor., Public way, from 66 Woodbole Avenue to approximately 900 feet southeast of near 121 Woodbole Avenue.	18	1	4	7	02126	Worley Street, W.R., from 22 Brook Farm Road to opposite 6 Dwinell Street.					
<b>*Woods Place,</b> Chsn., Private way, from 16 North Mead Street to northwesterly.	2	7	1	1	02129	Public way, from opposite 6 Dwinell Street to 710 Veterans of Foreign Wars Parkway. *Private way, from 715 Veterans of Foreign	20	17	6	6	00100
Woodside Avenue, W.R., Public way, from 75 Forest Hills Street to 3316 Washington Street. Odd	11	7	6	2	02130	Wars Parkway to 22 Brook Farm Road. <b>*Wormwood Street,</b> S.B., Private way, from 251 A Street to southeasterly.	20 6	17 1	6 2	6 5	02132 02210
Even Woodstock Avenue, Bri., Public way, from 225 Kelton Street to 295 Summit Avenue.	11 21	6 8	6 9	2	02130 02146	Worrell Street, Dor., Public way, from 22 Pope's Hill Street to 29 Tilesboro Street.	16	5	3	7	02122
Woodville Park, Rox., Public way, from 46 Dennis Street to approximately 320 feet						<b>Worthington Street,</b> Rox., Public way, from 660 Huntington Avenue to 1605 Tremont Street.					
southeasterly. Woodville Street, Rox., Public way, from 108	8	5	7	3	02119	1 - 35, 2 - 34 40 - 52, 41 - 47	10 10	2 1	8 8	10 10	02120 02120
Blue Hill Avenue to 69 West Cottage Street. 1 - 25 2 - 46, 29 - 49	8 8	5 7	7 7	3 3	02119 02119	Wren Street, W.R., Public way, from 50 Robin Street to 14 Rutledge Street. 1 - 169, 80 - 168	20	14	6	6	02132
<b>*Woodville Terrace,</b> Rox., Private way, from 13 Woodville Street to southeasterly.	8	5	7	3	02119	2 - 78 170 - 228, 171 - 277	20 20	11 10	6 6	6 6	02132 02132
Woodward Avenue, Rox., Public way, from 430 Dudley Street to 105 George Street.	8	5	7	3	02119	Wrentham Street, Dor., Public way, from 597 Adams Street to 1856 Dorchester Avenue.	16	6	3	7	02124
<b>*Woodward Place,</b> S.B., Private way, from 9 Woodward Street to southeasterly.	7	6	2	5	02127	*Wright Street, W.R., Private way, from 70 Hawthorne Street to approximately 223 feet northeasterly and after an interval, from a					
Woodward Street, S.B., Public way, from 510 Dorchester Avenue to 361 Dorchester Street. Odd	7	6	2	5	02127	point approximately 102 feet southeast of 59 Sycamore Street to 59 Sycamore Street.	19	10	5	6	02131
Even	7	5	2 2	5	02127	*Wright's Court, S.B., Private way, from 279 Athens Street to 354 West Broadway.	6	3	2	5	02127
<b>Woodward Park Street,</b> Dor., Public way, from opposite 28 Folsom Street to 58 Howard Ave.	13	2	7	3	02125	Wycliff Avenue, W.R., Public way, from 202 Baker Street to opposite 91 Gardner Street.	20	5	6	6	02132
Woodworth Street, Dor., Public way, from 57 Redfield Street to opposite 59 Walnut Street.	16	10	3	7	02122	*Wyman Place, Rox., Private way, from 284 Centre Street to 13 Chestnut Avenue. Note; this place, runs parallel, with Chestnut					
Woolsey Square, W.R., Public way, from near 13 Gordon Street to near 131 Green Street.	19	6	6	2	02130	Avenue. Wyman Street, Rox., Public way, from 340	10	7	7	2	02130
Woolson Street, Dor., Public way, from near 1222 Blue Hill Avenue to 465 Norfolk Street.	14	5	4	7	02126	Centre Street to 137 Lamartine Street. 1 - 87, 2 - 90 91 - 101, 92 - 100	10 19	9 4	6 6	2 2	02130 02130
Worcester Square, B.P., Public way, from 797 Harrison Avenue to 1672 Washington Street.	8	2	2	1	02118	Wyola Place, Dor., Public way, from 247 Columbia Road to Vaughan Avenue.	14	1	4	3	02121
Worcester Street, B.P., Public way, from 534 Columbus Avenue to 1679 Washington Street. 1 - 101, 2 - 100	9 4	2	7	1	02118	Wyoming Street, Rox., Public way, from 120 Humboldt Avenue to 493 Warren Street.	12	2	7	10	02121
105 - 159, 106 - 158 Wordsworth Street, E.B., Public way, from opposite 167 Coleridge Street to opposite 150	4	4	7	1	02118	Wyvern Street, W.R., Public way, from between 348 and 362 Hyde Park Avenue to 62 Neponset Avenue.	19	12	6	2	02131
William F. McClellan Highway. <b>Note;</b> the portion of Wordsworth Street, from between 158 and 175 Wordsworth Street, is called the Charles Ernest Andrews Footbridge.						*Yale Terrace, W.R., Private way, from Forest Hills Avenue to 113 Morton Street. 1 - 39, 2 - 60 45 - 55	11 19	8 7	5 6	2 2	02130 02130
1 - 111, 2 - 110 112 - 186, 113 - 189	1 1	11 12	1 1	9 9	02128 02128	<b>Yarmouth Street,</b> B.P., Public way, from 357 Columbus Avenue to approximately 462 feet northwesterly at the M.B.T.A. Railroad.	4	2	2	1	02116
World Trade Center Avenue, S.B., from Commonwealth Pier at the World Trade Center, above Seaport Boulevard to Summer Street, opposite the Boston Convention Center near D Street.						Yawkey Way, B.P., Public way, from 1295 Boylston Street to Maitland Street and Overland Street.	5 21	2 1	8 8	1 1	02215 02115

Street	Wd	Prec	Dist	PW	D Zip	Street	Wd	Prec	Dist	PWI	D Zip
York Street, Dor., Public way, from 112 Glenway Street to 61 Greenwood Street.	14	2	4	3	02121	*Zamora Court, W.R., Private way, from 28 Zamora Street to approximately 190 feet	10	0	6	2	02120
<b>Yorktown Street,</b> W.R., Public way, from opposite 562 La Grange Street to opposite 58 Potomac Street.	2.0	12	6	6	02132	southwesterly. <b>Zamora Street,</b> W.R., Public way, from 14 Castleton Street to 59 Perkins Street.	10 10	9	6	2	02130 02130
	20	12	0	0	02152		10	)	0	2	02150
<b>*Young's Road,</b> Dor., Private way, from 20 Regis Road to northwesterly at the M.B.T.A. Railroad.	18	21	5	7	02126	<b>Zeigler Street,</b> Rox., Public way, from 43 Dearborn Street to 38 Warren Street. 1 - 31, 2 - 34 35 - 139, 36 - 144	9	5	7	10 10	02119 02119
*Yuill Circle, H.P., Private way, from 206						,	0	4	/	10	02119
Neponset Valley Parkway to 214 Neponset Valley Parkway.	19	20	5	8	02136	Zeller Street, W.R., Public way, from 95 Selwyn Street to approximately 764 feet northwesterly.	20	1	5	6	02131
<b>Yuletide Road,</b> Dor., H.P., Public way, from 201 Hebron Street to 20 Seminole Street.	18	6	5	8	02126	Zwiercan Way, S.B.	20	1	0	0	02151
201 Heardin Street to 20 Schillion Street.	10	5	5	0	02120	Note; see Al Zwiercan Way.					